

EPA approval effective date: October 2021





## Florida Department of Environmental Protection Division of Water Restoration Assistance

Nonpoint Source Management Program 3900 Commonwealth Blvd., MS 3570, Tallahassee, FL 32399

### ACKNOWLEDGMENTS

The Nonpoint Source Management Program would like to acknowledge the valuable participation, cooperation, and assistance received from staff in the Florida Department of Environmental Protection, the Florida Department of Agriculture and Consumer Services, the water management districts, and the Florida Department of Health, and from individuals in the private sector who contributed to the preparation of this document and to nonpoint source management efforts throughout Florida.

We appreciate and value our partners!

# Table of Contents

LIST OF ACRONYMS	6
EXECUTIVE SUMMARY	9
INTRODUCTION	
Vision Statement	
Goals and Objectives	14
1. WATERSHED MANAGEMENT	17
Restoring Impaired Waters	17
Protecting Unimpaired Waters	
2. NPS GRANT AND FUNDING ADMINISTRATION	
Section 319 Grant Administration - Challenges	
NPS Management Plan and Annual Reports	
Clean Water State Revolving Fund (CWSRF)	
Partnerships and Interagency Cooperation	
3. URBAN STORMWATER MANAGEMENT	
Introduction	
Education	
Watershed Plan Development	
Support Local Communities in Stormwater Pollution Reduction	41
Point Source Stormwater (NPDES Stormwater Permitting)	42
4. SURFACE WATER, COASTAL, AND WETLAND NPS MANAGEMENT	45
Florida Surface Water	45
Coastal Protection	
The Florida Everglades	49
5. GROUND WATER AND SPRINGS NPS MANAGEMENT PROGRAMS	
Ground Water Regulatory Programs	
Ground Water Quality Standards and Criteria	
Installation Discharges to Ground Water: Permitting	59
Ground Water Monitoring	60
Florida Springs	

6.	AGRICULTURAL NPS MANAGEMENT PROGRAMS	67
	History of the Florida Agricultural NPS Management Program	
	Agricultural Incentive/Technical Assistance Activities	
	Agricultural BMPs	
	FDACS' Role in Agricultural BMPs	71
	Agricultural Regulatory Programs	74
	Aquaculture NPS Management Program	
	Agricultural Operations and the Water Management Districts	80
	The Western Basins and the Northern Everglades and Estuaries Protection	
-	Programs	
7.	SILVICULTURE NPS MANAGEMENT PROGRAM	
	Florida Silviculture NPS Management Program	
8.	ON-SITE WASTEWATER TREATMENT AND DISPOSAL SYSTEM	02
	PROGRAM	
	OSTDS Regulation	
	OSTDS Technical and Advisory Committees	
	Local Ordinances	
	Education and Compliance	
	Inventory	
	OSTDS Influence on Springs and Surface Waters	
9.	BIOASSESSMENT OF WATERBODIES	100
	Florida's Bioassessment Program	100
	Surface Water Monitoring Program	102

## **List of Tables**

Table 1.	Prioritized List of Adopted BMAPs and Impairments Being Addressed	233
Table 2.	NPS Lead Agencies and Cooperating Partners	344
Table 3.	Ground Water Classifications	59
Table 4.	Summary of Ground Water Monitoring Programs and Data Sources:	
	Programs that Include Potable Ground Water Sampling: Department-	
	Maintained Monitoring Networks	600
Table 5. 9	Summary of Ground Water Monitoring Programs and Data Sources:	
	Department-Maintained Monitoring Networks	600
Table 6. T	Fier I Monitoring Programs	10505
Table 7. T	Fier I and Tier II Blended Monitoring Programs	10505
Table 8. T	Fier II Monitoring Programs	10505
Table 9. T	Tier III Monitoring Programs	10606

# **List of Figures**

Figure 1.	The Watershed Management Approach	
0	Ground Water Estuarine Connection	
•	Florida's Hydrological Divide	
•	EAA and C-139 Basin Map	
0	Tiers I, II, and III of the IWRM Network	
0	Florida's Rotating Basin Groups	

# LIST OF ACRONYMS

ACOE	United States Army Corps of Engineers	
AFO	Animal Feeding Operation	
AGSWM	Agricultural Ground and Surface Water Management	
ATU	Aerobic Treatment Unit	
BioRecon	BioReconnaissance	
BMAP	Basin Management Action Plan	
BMP	Best Management Practice	
BOD	Biochemical Oxygen Demand	
CAFO	Concentrated Animal Feeding Operation	
CBOD5	Five-Day Biochemical Oxygen Demand	
CCCL	Coastal Construction Control Line	
CERP	Comprehensive Everglades Restoration Plan	
CES	Cooperative Extension Service	
cfs	Cubic Feet Per Second	
CGP	Construction Generic Permit	
CMC	Chemical Mixing Center	
СР	Conservation Plan	
CREP	Conservation Reserve Enhancement Program	
CRP	Conservation Reserve Program	
CWA	Clean Water Act	
CWSRF	Clean Water State Revolving Fund	
CZARA	Coastal Zone Act Reauthorization Amendment	
DEO	Department of Economic Opportunity	
Department	Florida Department of Environmental Protection	
EAA	Everglades Agricultural Area	
ECP	Everglades Construction Project	
EPA	United States Environmental Protection Agency	
EQIP	Environmental Quality Incentive Program	
ERP	Environmental Resource Permit	
F.A.C.	Florida Administrative Code	
FAMU	Florida Agricultural and Mechanical University	
FDACS	Florida Department of Agriculture and Consumer Services	
FDCA	Florida Department of Community Affairs	
FDOH	Florida Department of Health	
FEMA	Federal Emergency Management Agency	
FFL	Florida-Friendly Landscaping	
FFS	Florida Forest Service	
FIWND	Florida Isolated Wetland Nutrient Database	
FLAIR	Florida Accounting and Information Resources	
FNAI	Florida National Areas Inventory	
F.S.	Florida Statutes	
FSA	Florida Stormwater Association	

FSU	Florida State University
FWCC	Florida Fish and Wildlife Conservation Commission
FWRA	Florida Watershed Restoration Act
FWS	United States Fish and Wildlife Service
GI	Green Infrastructure
GI/LID	Green Infrastructure/Low Impact Development/Low Impact Design
GIS	Geographic Information System
GOMA	Gulf of Mexico Alliance
GRTS	Grant Reporting and Tracking System
GWTV	Ground Water Temporal Variability
HA	Habitat Assessment
HAB	Harmful Algal Bloom
HUC	Hydrologic Unit Code
IPM	Integrated Pest Management
IWR	Impaired Surface Waters Rule
IWRM	Integrated Water Resources Monitoring
JCP	Joint Coastal Permit
LID	Low-Impact Development/Low Impact Design
LOPA	Lake Okeechobee Protection Act
LVI	Lake Vegetation Index
LVS	Linear Vegetation Survey
mg/L	Milligrams Per Liter
MS4	Municipal Separate Storm Sewer System
MSGP	Multi-Sector Generic Permit
NEEPP	Northern Everglades and Estuaries Protection Program
NNC	Numeric Nutrient Criteria
NOAA	National Oceanic and Atmospheric Administration
NPDES	National Pollutant Discharge Elimination System
NPS	Nonpoint Source
NRCS	Natural Resources Conservation Service
NWFWMD	Northwest Florida Water Management District
NWQI	National Water Quality Initiative
OFW	Outstanding Florida Water
OSTDS	On-Site Sewage Treatment and Disposal System
PBTS	Performance-Based Treatment System
RAP	Reasonable Assurance Plan
RCP	Office of Resilience and Coastal Protection
RFA	Request for Applications
ROMA	Regional Offsite Mitigation Area
RPS	Rapid Periphyton Survey
RRAC	Research Review and Advisory Committee
SCI	Stream Condition Index
SFWMD	South Florida Water Management District

SJRWMD	St. Johns River Water Management District	
SRF	State Revolving Fund	
SRP	Suwannee River Partnership	
SRWMD	Suwannee River Water Management District	
SSAC	Site-Specific Alternative Criteria	
STA	Stormwater Treatment Area	
STORET	STOrage and RETrieval	
SWAPP	Source Water Assessment and Protection Program	
SWCD	Soil and Water Conservation District	
SWFWMD	Southwest Florida Water Management District	
SWIM	Surface Water Improvement and Management	
TAC	Technical Advisory Committee	
TCAA	Tri-County Agricultural Area	
TMDL	Total Maximum Daily Load	
TN	Total Nitrogen	
TP	Total Phosphorus	
TRAP	Technical Review and Advisory Panel	
TV	Temporal Variability	
UF	University of Florida	
UF/IFAS	University of Florida-Institute of Food and Agricultural Sciences	
UIC	Underground Injection Control	
ULO	Unliquidated Obligation	
USDA	United States Department of Agriculture	
USDW	Underground Sources of Drinking Water	
USFS	United States Forest Service	
USGS	United States Geological Survey	
VISA	Very Intense Study Area	
WCI	Wetland Condition Index	
WMD	Water Management District	
WPP	Watershed Protection Plan	
WSRP	Water Supply Restoration Program	
WWCVC	Water Well Contractor Violation Clearinghouse	
WWTF	Wastewater Treatment Facility	
WWTP	Wastewater Treatment Plant	

## **EXECUTIVE SUMMARY**

Nonpoint source (NPS) pollution is the largest contributor of pollutants to Florida's surface and ground waters. Unlike point source pollution, which is conveyed by pipes and discharged into waterbodies at discrete points, NPS pollution is diffuse. It is conveyed by rainfall "moving over and through the ground and carrying natural and human-made pollutants" into our waters.<sup>1</sup> Typical categories of NPS pollution in Florida include runoff or leaching from agricultural lands; erosion and sedimentation from unvegetated lands, construction sites, or unpaved roads; on-site sewage treatment and disposal systems, or septic tanks; and stormwater sheetflow runoff, especially from highly urban areas.

Efforts to understand the magnitude of NPS pollution in Florida began in the mid-1970s with the preparation of the report, *Nonpoint Source Effects*, by Dr. Martin Wanielista and his colleagues at the University of Central Florida's College of Engineering. In June 1976, the Florida Department of Environmental Regulation, now the Florida Department of Environmental Protection, began receiving grant funding from the United States Environmental Protection Agency under Section 208 of the federal Clean Water Act to develop area wide water quality management plans to abate water pollution from point and nonpoint sources. The primary thrust of this program was to identify, assess, and control NPS pollution. In 1999, Florida developed an NPS Management Plan that described the programs to address NPS pollution and identified the goals and actions for the next five years for those programs.

The state remains committed to implementing an environmentally effective program that focuses on the attainment of water quality goals by using a balanced approach of education, research, technical assistance, financial incentives, regulation, and partnerships. This update of the plan provides the goals and actions for the next five years (2021-2025) as well as descriptions of the programs that address NPS pollution.

<sup>&</sup>lt;sup>1</sup> 68 FR 60653, 60655.

## INTRODUCTION

Florida has 54,836 miles of streams and rivers; 49,128 miles of ditches and canals; 1,811,329 acres of lakes, reservoirs, and ponds; and more than 1,000 springs. Though ranking 22<sup>nd</sup> in land mass, Florida is currently the third most <u>populous state in the country</u>, with continued growth forecast into this decade. Population growth should be of key concern for environmental managers, as updates/new solutions will continually be required to existing infrastructure. It also receives, on average, more than 60 inches of rain a year in the far northwest and southeast; the Keys receive about 40 inches annually.

Using Section 208 grant funds, a variety of projects were undertaken throughout Florida to quantify the pollutant loads generated in runoff and leaching from agricultural and urban land uses and to assess the effectiveness of different types of pollution controls, termed best management practices (BMPs). These investigations determined the following:

- NPS pollution was responsible for over half of the total pollution load entering Florida's surface waters and over 75% of the loading to lakes.
- Stormwater was responsible for 450 times the amount of suspended solids, nine times the biochemical oxygen demand (BOD), and an equal amount of the nutrient loads discharged to Florida waters compared with secondarily treated domestic wastewater.
- Stormwater accounted for 80% to 95% of the loadings of heavy metals and coliform bacteria entering Florida waters.
- It is far easier and much more cost-effective to prevent or minimize NPS pollution, especially from new land use activities, than it is to restore polluted waterbodies.
- Structural and nonstructural BMPs can be implemented in a cost-effective manner to either prevent pollutants from entering stormwater, or to treat stormwater before it is discharged to surface or ground water.

Public education and technical assistance programs are essential in minimizing actions by individuals who contribute to NPS pollution. Florida began the implementation of NPS management programs in the late 1970s. Under Section 319 of the federal Clean Water Act (CWA), Florida's NPS Management Program works to minimize new NPS pollution and target specific watersheds, either to improve degraded water quality or to minimize NPS pollution to high-quality waters. Then and now, the NPS Program is primarily a technology-based program, rather than a water quality-based effluent program such as that used in point source permitting. This approach relies on specific performance standards that are achieved through the development of design criteria for specific BMPs. A BMP is a control technique that is used for a given set of conditions to achieve water quality and water quantity enhancement at a minimum cost. The use of BMPs is an iterative process in which BMPs are developed and implemented and then monitored for compliance and effectiveness. Based on monitoring results and other new information, BMP design criteria are revised to improve their performance. As a result, the NPS Program is dynamic and designed to accommodate new science and technology, as appropriate.

Florida's wide-reaching NPS management efforts currently implement NPS management mainly through two programs in the Florida Department of Environmental Protection, as follows:

- The NPS Management Program coordinates the identification, development, and assessment of BMPs to control pollution from specific sources of NPS pollution (e.g., agriculture, forestry, on-site sewage treatment and disposal systems [OSTDS], urban); identifies programs to assure the implementation of programs, activities, and structural and nonstructural BMPs that will minimize or reduce NPS pollution; and coordinates restoration activities with other state and local entities, especially those leading to the restoration of impaired waters. This program also coordinates efforts on NPS outreach and education, including a 26+ year partnership with the University of Florida Institute of Science's (UF/IFAS) Agriculture Florida-Friendly Food and Landscaping<sup>TM</sup> Program.
- The Water Quality Restoration Program includes multiple groups focused on different, but integrated, aspects of restoration including: Basin Management Action Plans (BMAPs); agricultural pollution prevention; guidance, training and education pertaining to Florida Friendly Landscapes and stormwater erosion control; and fertilizer ordinance review. BMAPs are developed collaboratively with local stakeholders and are designed to identify management actions and schedules required to meet the pollutant load reductions required by adopted Total Maximum Daily Loads. In a letter from EPA Region 4 received on September 11, 2013, it was stated "the EPA Region 4 will accept all final state approved BMAPs (en masse) as nine-element watershed plans under the CWA Section 319 guidance."

There are a number of avenues available to the state to address NPS pollution, but all are tied to the primary goal of restoring impaired and/or unimpaired waterbodies. This document discusses the many avenues, both regulatory and nonregulatory, and the

many agencies working to achieve this single goal. These partners and programs are individual pieces of the larger puzzle. They fit together through the statutory framework relating to NPS management, which is today largely encapsulated in the Florida Watershed Restoration Act (FWRA) (Section 403.067, Florida Statutes [F.S.]). This statute begins with a declaration by the Legislature that "the waters of the state are among its most basic resources and that development of a total maximum daily load program for state waters required by [the Clean Water Act] will promote improvements in water quality throughout the state through the coordinated control of point and nonpoint sources of pollution."

Recognizing the many pieces of the puzzle, the Legislature further found that "while point and nonpoint sources of pollution have been managed through numerous programs, better coordination among these efforts and additional management measures may be needed in order to achieve the restoration of impaired water bodies" (Section 403.067[1], F.S.).

In this act, the Legislature provided for coordination through a declaration that the Department would be the lead agency in administering the allocation of loads associated with a Total Maximum Daily Load (TMDL) through nonregulatory and incentive-based programs, with support and implementation by all other agencies and parties. The act requires close coordination with a variety of interested stakeholders, including, but not limited to, applicable local governments, water management districts (WMDs), the Florida Department of Agriculture and Consumer Services (FDACS), other appropriate state agencies, local Soil and Water Conservation Districts (SWCDs), environmental groups, regulated interests, and affected pollution sources. The projects and commitments of these stakeholders to reduce NPS pollution are documented in the Basin Management Action Plans adopted by Secretarial Order. To the extent additional coordination with a particular stakeholder is necessary, the Department may enter into a separate, more detailed Memorandum of Understanding.

Under Section 403.0675, F.S., on or before July 1 of each year beginning in 2018, the department, in conjunction with the water management districts, shall post on its website and submit electronically an annual progress report to the Governor, the President of the Senate, and the Speaker of the House of Representatives on the status of each total maximum daily load, basin management action plan, minimum flow or minimum water level, and recovery or prevention strategy adopted.

It is through this act that the many pieces of the puzzle come together to form a NPS management strategy for the restoration of Florida's waters and to provide the framework for interagency cooperation.

As described more fully later in this document, Florida has a very mature and active agricultural program. Under Section 403.067, F.S., FDACS develops BMPs or other

measures necessary to achieve reduction allocations established by the Department for agricultural sources within adopted BMAPs. FDACS is also required to assist with BMP implementation under this act. In addition to FDACS, the water management districts and the United States Department of Agriculture's Natural Resources Conservation Service (USDA-NRCS) have active agricultural programs in Florida. Under Section 403.0675, F.S., the FDACS shall post on its website and submit electronically an annual progress report to the Governor, the President of the Senate, and the Speaker of the House of Representatives on the status of the implementation of the agricultural nonpoint source BMPs, including an implementation assurance report summarizing survey responses and response rates, site inspections, and other methods used to verify implementation of and compliance with best management practices pursuant to BMAPs. Because of this mature agriculture program and the separate funding sources associated with it, agriculture is not the main focus for Florida 319(h) program activities.

Other innovative Florida Statutes that promote the importance of pollution control in Florida are the Pollution Prevention Act, Section 403.072-403.074 and the Florida Springs and Aquifer Protection Act, Sections 373.801- 373.813, F.S. Since 2013, the State has appropriated approximately \$50 million annually towards restoration of Florida Springs and Aquifers.

During the next five years, the Department will focus its efforts on developing and/or updating BMAPs or other Water Quality Restoration Plans (e.g., Reasonable Assurance Plan, TMDL Alternative Plan) for springs and other surface water systems. In addition, the Department will continue to monitor project implementation and water quality for existing BMAPs or other Water Quality Restoration Plans. The BMAP staff will coordinate with NPS management staff to identify eligible 319(h) projects within BMAP or other Water Quality Restoration Plan areas. The Department is focused on urban NPS pollution (utilizing low impact development/green infrastructure practices as much as possible) as well as OSTDS and will include these projects in BMAPs as appropriate. In addition, public education programs addressing urban NPS pollution and OSTDS are a high priority for the Department over the next five years. Other priorities include water quality and bioassessment monitoring to determine water quality impairments and the development of TMDLs to address water quality impairments. These activities and priorities are discussed in greater detail in following chapters.

### **Vision Statement**

It is the ultimate vision of the Department to implement a dynamic and effective NPS Management Program designed to achieve and maintain the beneficial uses of Florida's surface and ground waters.

This vision is consistent with the Department's mission to "Protect, Conserve, and Manage Florida's Natural Resources and Enforce its Environmental Laws." It also is

consistent with the expressions of legislative intent, as reflected in several Florida statutes.

#### STATEMENTS OF LEGISLATIVE INTENT IN THE FLORIDA STATUTES<sup>2</sup>

"[W]aters of the state are among its most basic resources and . . . the development of a total maximum daily load program for state waters as required by s. 303(d) of the Clean Water Act, Pub. L. No. 92-500, 33 U.S.C. ss. 1251 et seq. will promote improvements in water quality throughout the state through the coordinated control of point and nonpoint sources of pollution. The Legislature finds that, while point and nonpoint sources of pollution numerous programs, better coordination among these efforts and additional management measures may be needed in order to achieve the restoration of impaired water bodies. The scientifically based total maximum daily load program is necessary to fairly and equitably allocate pollution loads to both nonpoint and point sources. Implementation of the allocation shall include consideration of a cost-effective approach coordinated between contributing point and nonpoint sources of pollution for impaired water bodies or water body segments and may include the opportunity to implement the allocation through nonregulatory and incentive-based programs."

"The waters in the state . . . have not heretofore been conserved or fully controlled so as to realize their full beneficial use. The department and the governing board shall take into account cumulative impacts on water resources and manage those resources in a manner to ensure their sustainability... It is further declared to be the policy of the Legislature: ... To minimize degradation of water resources caused by the discharge of stormwater."

"It is declared to be the public policy of this state to conserve the waters of the state and to protect, maintain, and improve the quality thereof for public water supplies, for the propagation of wildlife and fish and other aquatic life, and for domestic, agricultural, industrial, recreational, and other beneficial uses and to provide that no wastes be discharged into any waters of the state without first being given the degree of treatment necessary to protect the beneficial uses of such water."

### **Goals and Objectives**

Florida's goals for implementing the Clean Water Act's NPS pollution are as follows:


- 1. Restore impaired waters by reducing/preventing NPS pollution:
  - Develop and adopt Florida's surface water quality standards
  - Monitor and report on surface water and groundwater quality
  - Assess rivers, lakes, estuaries and springs to identify pollution problems Adopt scientific water quality restoration targets—Total Maximum Daily Loads (TMDLs)
  - Develop and implement restoration plans such as Basin Management Action Plans (BMAPs), Reasonable Assurance Plans and Nutrient Reduction Plans in concert with local stakeholders to achieve water quality standards
  - Support programs and projects geared towards implementing watershed management plans and restoring impaired waters.

<sup>&</sup>lt;sup>2</sup> 68 FR 60653, 60655.

- 2. Protect unimpaired waters from NPS pollution:
  - Support statewide and local projects targeted at preventing NPS pollution.
  - Support programs that protect unimpaired waters, such as the land acquisition program, Outstanding Florida Waters (OFW) Program, nonpoint source education programs, *etc.*

To meet these overall goals, more specific goals, including programmatic goals, objectives, and activities are set forth in **Appendix 1** of this plan. Updates on the status of the goals and activities in **Appendix 1** will be provided in the NPS Annual Report.

# WATERSHED MANAGEMENT



## **1. WATERSHED MANAGEMENT**

#### **Restoring Impaired Waters**

#### The Watershed Management Cycle

The main focus of the Department's NPS management plan is geared toward the restoration of impaired waterbodies and water segments (WBIDs) that are not meeting the applicable water quality standards and designated uses based on the Impaired Waters Rule Chapters 62-303 and 62-302, Florida Administrative Code (F.A.C.). The Department utilizes a watershed approach to assessing and restoring waterbodies, based on a cycle that rotates through the state's 29 basins over a five-year period (all WBIDs will be assessed once every five years). **Figure 1** describes the principal elements of the watershed management approach.

Phases 1 through 3 of the cycle address prioritizing, assessing, and developing Total Maximum Daily Loads for waterbodies in the basins. The assessment of waterbodies for the attainment of water quality standards is a priority to the Department. This water quality monitoring and data collection, as well as evaluation, are fundamental to the Department's restoration program. Through this assessment program, each calendar year the Department identifies waters that will be monitored for the next one to three years. When sufficient data has been collected, the Department evaluates the results and is able to identify those waterbodies not meeting water quality standards. As part of its 303(d) listing process, the Department prioritizes the impairments for future TMDL development.

This leads to the next phase of the restoration process – the development of TMDLs. The TMDL for an impaired waterbody identifies the amount of a particular pollutant a waterbody can assimilate and still be considered healthy for its applicable designated use. In 2014, DEP provided the U.S. Environmental Protection Agency (EPA) with a priority framework document that contained a long-term plan for addressing how to assess waters and develop TMDLs under the Florida Statutes and Section 303(d) of the federal Clean Water Act (CWA). The document focused on Florida's transition from a pace-driven TMDL development schedule to a new approach based on recovery potential screening. In 2015, DEP updated the approach, expanding the planning horizon for TMDL development through 2022. Flexibility is built in two scheduled "check-in" periods during which future public comments, new sampling data, new database runs, and new verified impairments can be incorporated. In the first check-in period in State FY 2018-2019, the department was able to catch up on TMDLs left on the list and re-prioritize the second half of the overall plan. The second check-in period is expected in State FY 2021-2022 and a new plan will begin in State FY 2022-2023. The Priority Framework Document detailing the approach can be found <u>online</u>. One important change from previous TMDL priority-setting efforts is a new focus on waters where the TMDL and BMAP approach is

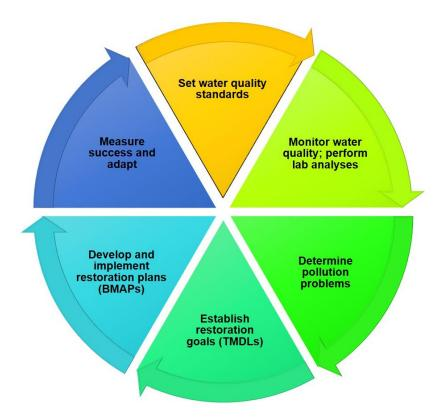
the best of the available options for restoration. The long-term plan identifies those impaired waters where DEP expects to develop a site-specific TMDL. The current list of waters prioritized for TMDLs is available online. The Department conducts public meetings on this prioritization tool across the state to solicit public feedback on waters of concern to its constituents. Feedback is incorporated into the Department's TMDL development schedule. This assessment and TMDL development form the basis for Phase 4 and 5 – the development and implementation of the BMAP.

Phases 4 and 5 address the restoration of impaired waters through BMAPs, which are Florida's framework for watershed restoration, containing local and state commitments to reduce pollutant loading through current and future projects and strategies. Phase 4 relates to BMAP development and updates, and Phase 5 relates to BMAP implementation. It should be noted that this is an iterative process, and one of the key components of the watershed management approach is that the effectiveness of management activities (*i.e.*, TMDL implementation, NPS load reductions) will be monitored and evaluated in each phase to plan for successive phases. Monitoring conducted in each phase of BMAP implementation will focus on evaluating whether water quality objectives are being met.

One of the strengths of the watershed approach is its focus on communication, coordination, cooperation, and stakeholder involvement. The initial phase of the BMAP development and updating process includes outreach to stakeholders to build consensus for a path to restoration. As implementation takes place, the BMAP process continues this outreach and communication with stakeholders, in order to further refine and if necessary refocus efforts, ultimately ensuring that restoration goals are met in a timely and efficient manner.

More information on the watershed management cycle and <u>Florida's Watershed</u> <u>Assessment Program</u> is available online.

#### FIGURE 1. THE WATERSHED MANAGEMENT APPROACH



#### Florida's BMAPs: Background and Overview

Florida's highest priority is developing, updating, and implementing its BMAPs to restore impaired waters. The state's BMAPs implement the TMDLs and restore water quality over time. BMAPs are adopted by DEP Secretarial Order and are legally enforceable. The adopted BMAPs by type are: Northern Everglades and Estuaries Protection Program, Outstanding Florida Springs, Other Surface Waters (Nutrients), and Fecal Indicator Bacteria. Recognizing that there are many impaired waterbodies in Florida and the number of Department staff is limited, the Department is looking for innovative ways to encourage local stakeholders to proactively develop nutrient management plans and reasonable assurance plans for their waterbodies before formal restoration (TMDLs and BMAPs) is initiated by the Department.

Under Florida Statute 403.067(7)(a)(4), each new or revised basin management action plan shall include:

a. The appropriate management strategies available through existing water quality protection programs to achieve total maximum daily loads, which may provide for phased implementation to promote timely, cost-effective actions as provided for in s. 403.151, F.S.;

b. A description of best management practices adopted by rule;

c. A list of projects in priority ranking with a planning-level cost estimate and estimated date of completion for each listed project;

d. The source and amount of financial assistance to be made available by the department, a water management district, or other entity for each listed project, if applicable; and

e. A planning-level estimate of each listed project's expected load reduction, if applicable.

During any individual year, the Department is in the process of developing new BMAPs for new waterbodies and presenting them for adoption, preparing a statewide annual report on existing BMAPs, or preparing revisions to update BMAPs for additional water quality project implementation in some BMAP areas. All of these activities involve the collection and analysis of additional water quality data. Periodically, the Department evaluates the water quality trends in the waterbodies to determine if additional projects are necessary to achieve the TMDL. Because many of the Department's BMAPs cover large watersheds, demonstrating attainment with water quality standards will take quite a few years. However, the Department continues to work on a methodology to demonstrate successful implementation and "success stories" at a smaller scale.

In addition, to the statewide annual report and development of revised BMAPs, the Department continuously looks for water quality improvement projects in the BMAP areas to help achieve water quality restoration goals. NPS management staff work closely with BMAP staff to identify opportunities for 319 funding to assist in the implementation of BMAP management strategies.

Recognizing that there may be important water quality restoration projects outside of BMAP areas, the Department also seeks to fund water quality projects for impaired waters not yet covered by a BMAP or to protect unimpaired waters. One example of this is collaborative efforts in Northwest Florida on the issue of dirt roads and their impact on water quality. NPS management staff are also coordinating with the Department's Deepwater Horizon Program through a Natural Resource Damage Assessment (NRDA) project to collect information that would be helpful for improving water quality in the Pensacola Bay Watershed. The project is assessing and identifying unpaved stream crossings contributing the largest sediment loads to the watershed, and developing 30% design plans of site-specific solutions at a minimum of 15 priority locations to eliminate or reduce sediment loading to water resources and associated habitats.

The Department will allocate 319 funding towards NPS projects (tracking measure 1.1.1[c]), based on a variety of criteria such as geographic location of the project within a BMAP area, nutrient reductions achieved, and cost-effectiveness, among other things.

In September 2013, the EPA declared that Florida's adopted BMAPs are equivalent to the EPA's Nine-Element Watershed Plans. A BMAP is a framework for water quality

restoration, containing local and state commitments to reduce pollutant loading through current and future projects and strategies. BMAPs contain a comprehensive set of solutions, such as permit limits on wastewater facilities, urban and agricultural best management practices, and conservation programs designed to implement pollutant reductions established by a TMDL. These broad-based plans are developed with local stakeholders and rely on local input and commitment for development and successful implementation. BMAPs are adopted by DEP Secretarial Order and are legally enforceable.

Since 2016, at the direction and with the support of the Governor and Florida Legislature, the Department of Environmental Protection has focused its BMAP restoration efforts on two critical areas of the state—the Northern Everglades region in South Florida and impaired Outstanding Florida Springs throughout North and Central Florida.

## Northern Everglades and Estuaries Protection Program BMAPs

In 2007, the Florida Legislature created the Northern Everglades and Estuaries Protection Program, which expanded the Lake Okeechobee Protection Act (created in 2000 and found in Section 373.4595, F.S.) to include the Caloosahatchee and St. Lucie Rivers and Estuaries. During the 2016 session, the Florida Legislature amended the Northern Everglades and Estuaries Protection Program (Section 373.4595, F.S.) to strengthen provisions for implementing the BMAPs and further clarify the roles and responsibilities, coordination, implementation, and reporting efforts among the three Coordinating Agencies, comprising the South Florida Water Management District, DEP, and Florida Department of Agriculture and Consumer Services. The primary goal of the program is to restore and protect the state's surface water resources by addressing the quality, quantity, timing, and distribution of water to the natural system.

Section 373.4595, F.S., requires the Northern Everglades and Estuaries Protection Program BMAPs to include milestones for implementation and water quality improvement, and associated water quality monitoring components sufficient to evaluate whether reasonable progress is being achieved over time. Implementation schedules must include 5-, 10-, and 15-year measurable milestones and targets to achieve the TMDLs addressed by the BMAPs no later than 20 years after BMAP adoption. The initial implementation schedule is used to provide guidance for planning and funding purposes and is exempt from Chapter 120, F.S. If restoration within 20 years is not practicable, the schedule must explain the constraints that prevent the achievement of the TMDLs within 20 years and additional 5-year milestones, as necessary.

## **Outstanding Florida Springs BMAPs**

The Florida Springs and Aquifer Protection Act (Part VIII of Chapter 373, F.S.) provides for the protection and restoration of the state's Outstanding Florida Springs (OFS), which

comprise 24 first magnitude springs, 6 additional named springs, and their associated spring runs. The act provides special protections for OFS, many of which are implemented through the BMAP program:

- Adoption of implementation plans with 5-year milestones and a target to achieve the TMDL within 20 years.
- Delineation of priority focus areas, to which statutory prohibitions on certain activities will apply.
- Identification of each point source or category of nonpoint sources and estimated pollutant loads in the springshed.
- Listing of specific projects and programs, along with planning level estimates of costs, funding sources, schedules, and anticipated benefits.
- Creation on remediation plans for onsite septic treatment and disposal systems (OSTDS) where such plans are found to be necessary.

On January 4, 2019, new BMAPs were adopted for Wacissa, DeLeon, Gemini, Homosassa/ Chassahowitzka, Crystal River/Kings Bay, and Weeki Wachee springs. Revisions to the Upper Wakulla and Jackson Blue Springs BMAPs were adopted on that same date. The policies in these new and revised BMAPs were effective as of their adoption date.

The Wekiva Spring, Santa Fe River, Silver Springs, and Rainbow Spring BMAPs were updated in June 2018 to include additional protections for OFS as provided by the 2016 Florida Springs and Aquifer Protection Act. Pending the outcomes of legal challenges, these BMAP adoption updates are not effective as of this plan but expect to happen within the plan period. New BMAPs for the Suwannee River and Volusia Blue Spring were similarly adopted in June 2018, but are not yet effective, pending legal challenges. Future reports will include information on these BMAPs and their status.

To date, the Department has adopted 31 BMAPs and is working on developing or updating numerous BMAPs statewide. **Table 1** summarizes the status of all BMAPs. While the majority address nutrient impairments, the Department also has adopted BMAPs that target fecal indicator bacteria contamination. To address these sources, DEP developed a guidance manual based on experiences in collaborating with local stakeholders around the state, *Implementation Guidance for the Fecal Coliform Total Daily Maximum Loads* (2011). The manual, updated in October 2016, provides local stakeholders with useful information for identifying sources of fecal indicator bacteria in their watersheds and examples of management actions to address these sources.

In 2016, the Florida Legislature adopted the <u>Florida Springs and Aquifer Protection Act.</u> A portion of that Act, Chapter 373.807, Florida Statutes "Protection of water quality in Outstanding Florida Springs", identifies 30 "Outstanding Florida Springs (OFS)", 24 of which are not attaining standards for nutrients.

As part of a basin management action plan that includes an Outstanding Florida Spring (373.807(3), F.S.), the department, relevant local governments, and relevant local public and private wastewater utilities shall develop an onsite sewage treatment and disposal system remediation plan for a spring if the department determines onsite sewage treatment and disposal systems within a priority focus area contribute at least 20 percent of nonpoint source nitrogen pollution or if the department determines remediation is necessary to achieve the total maximum daily load. The plan shall identify cost-effective and financially feasible projects necessary to reduce the nutrient impacts from onsite sewage treatment and disposal systems and shall be completed and adopted as part of the basin management action plan.

The department shall:

(a) Collect and evaluate credible scientific information on the effect of nutrients, particularly forms of nitrogen, on springs and springs systems; and

(b) Develop a public education plan to provide area residents with reliable, understandable information about onsite sewage treatment and disposal systems and springs.

TABLE 1. LIST OF ADOPTED BMAPS AND PARAMETERS BEING ADDRESSEDTP = Total phosphorus; TN = Total nitrogen; BOD = Biochemical oxygen demand; DO = Dissolved oxygen; FC = Fecal coliform;NO3 = Nitrate; OPO4 = Orthophosphate

	Parameter(s) Addressed
BMAP	
Upper Oklawaha River Basin	ТР
Orange Creek	TN/TP/FC
Long Branch	FC/DO
Lower St. Johns River Basin Main Stem	TN/TP
Hillsborough River	FC
Lower St. Johns River Basin Tributaries I	FC
Lake Jesup	TN/TP/Un-ionized ammonia
Lower St. Johns River Basin Tributaries II	FC
Bayou Chico (Pensacola Basin)	FC
Santa Fe River Basin	NO <sub>3</sub> /DO
Lake Harney, Lake Monroe, Middle St. Johns River, and Smith Canal	TN/TP
Caloosahatchee Estuary Basin	TN
Everglades West Coast	TN/DO

BMAP	Parameter(s) Addressed
Banana RL	TN/TP
Central IRL	TN/TP
North IRL	TN/TP
St. Lucie River and Estuary Basin	TN/TP/BOD
Alafia River Basin	FC/TN/TP/DO
Manatee River Basin	FC/TN/TP/DO
Orange Creek – Phase 2	TN/TP/FC
Upper Oklawaha River Basin – Phase 2	ТР
Lake Okeechobee Basin	ТР
Silver Springs Group and	NO <sub>3</sub>
Silver River	i i i i i i i i i i i i i i i i i i i
Upper Wakulla River and Wakulla Springs	NO <sub>3</sub>
Wekiva River, Rock Springs Run, and	NO₃/TP/DO
Little Wekiva Canal	
Rainbow Springs and Rainbow Run	NO <sub>3</sub>
Jackson Blue Spring	NO <sub>3</sub>
Volusia Blue Springs	NO <sub>3</sub>
Kings Bay/Crystal River	TN/TP/NO <sub>3</sub> /OPO <sub>4</sub>
Weeki Wachee Spring and Spring Run	NO <sub>3</sub>
Middle and Lower Suwannee River Basin	TN

BMAP implementation uses an adaptive management approach that continually solicits cooperation and agreement from stakeholders on the reduction assignments. The foundation of all BMAPs is the water quality restoration projects that state and local entities commit to developing and completing. DEP, in cooperation with local stakeholders, annually reviews, updates, and assesses these projects to ensure the progression toward the established milestones. During the collaborative review process, stakeholders may update and revise projects, and DEP may require additional restoration projects if deemed necessary. Because BMAPs are adopted by Secretarial Order, they are enforceable, and DEP has the statutory authority to take enforcement actions if necessary.

These broad-based plans are developed with stakeholders and rely on their commitment. Department staff meet regularly with stakeholders in the development and implementation process. NPS management section staff attend stakeholder meetings periodically to provide information on available funding sources. Stakeholders in the BMAP process include local governments, private citizens, WMDs, SWCDs,

environmental groups, business interests, and state agencies, as well as federal agencies such as the United States Fish and Wildlife Service (FWS) and the USDA–NRCS.

A BMAP refines source identification, allocates loadings, describes management strategies, discusses funding opportunities, and provides for water quality monitoring and BMP implementation tracking to assess progress towards the TMDL. The goal of the BMAP Program is to secure commitments to reduce pollutant loading to achieve restoration. BMAPs are developed for nutrient and fecal coliform impairments. Annual reports are submitted to the Department to demonstrate the progress stakeholders are making in implementing their commitments and to describe progress towards meeting the TMDL.

The adopted BMAP documents, annual reports, and supporting information are available online <u>here</u>.

NPS management staff work closely with the BMAP groups and stakeholders to target funding towards restoration activities geared towards the implementation of TMDLs.

### **Other Restoration Alternatives**

Recognizing that there are many impaired waterbodies in Florida, the Department is looking for innovative ways to encourage local stakeholders to proactively develop nutrient management plans and reasonable assurance plans for their waterbodies before formal restoration (TMDLs and BMAPs) is initiated by the Department.

While BMAPs are the Department's primary method of restoration, there are additional methods available to stakeholders, as follows:

- 1. Stakeholders may, under certain circumstances, develop alternative restoration plans that differ from BMAPs. The Impaired Surface Waters Rule (IWR) (Chapter 62-303, Florida Administrative Code [F.A.C.]) authorizes the following types of restoration plans:
  - a. **4b plans, or Reasonable Assurance Plans (RAPs):** Waterbodies with restoration plans meeting the requirements of Rule 62-303.600, F.A.C., are not placed on the Verified List of Impaired Waters or the 303(d) list.

These types of plans provide a mechanism for the restoration of waterbodies to be achieved through a streamlined process without developing a TMDL and then a BMAP. These plans establish a more direct path toward achieving restoration goals. More information on <u>Florida's RAPs</u> is available online.

- b. **4e plans:** Waterbodies with restoration plans meeting the requirements of Paragraph 62-303.390(2)(d), F.A.C., are placed on the Study List and the 303(d) list. A <u>guidance document</u> describes these 4b and 4e plans.
- 2. For bacteria impairments, the Department provides guidance to stakeholders on how to develop plans to address bacteria TMDLs. Since fecal indicator bacteria can come from both natural and human sources, it is important to accurately identify the source. The guidance addresses methods for first identifying whether the source is natural (*e.g.*, wildlife) or human (*e.g.*, poorly functioning sewers or septic tanks, pet waste) and provides information on how to develop a plan to address these sources of bacteria. Staff in the Department's BMAP Program work with stakeholders to develop these plans. The <u>guidance document</u> is available online.

### **Protecting Unimpaired Waters**

Recognizing that there may be important water quality restoration projects outside of BMAP areas, the Department also seeks to fund water quality projects for impaired waters not yet covered by a BMAP or to protect unimpaired waters.

Protecting unimpaired waters is also addressed through the following means:

- 1. Florida's "Outstanding Waters" classification under Rule 62-032.700, F.A.C. An OFW is a water designated worthy of special protection because of its natural attributes. This special designation is applied to certain waters and is intended to protect existing good water quality. Most OFWs are areas managed by the state or federal government as parks, including wildlife refuges, preserves, marine sanctuaries, estuarine research reserves, certain waters in state or national forests, scenic and wild rivers, or aquatic preserves. Generally, the waters in these managed areas are OFWs because the managing agency has requested this special protection. More information on <u>Florida's OFWs</u> is available online.
- 2. Statewide BMPs such as the following:
  - Outreach and educational programs.
  - Manuals on BMPs for landscaping, fertilizer use, agricultural practices, silviculture, *etc*.
  - Pesticide and fertilizer applicator licensing.
  - Statewide ordinances such as the model fertilizer ordinance.
  - Septic tank programs targeted at reducing NPS pollution.

More information on statewide BMPs can be found in the specific program areas of this plan.

**3. Florida Forever Land Acquisition Program:** The Department's State Lands Program acquires land to conserve and protect natural resources. More information on the <u>Florida Forever Program</u> is available online. **4. Use of water quality trend information:** Florida has the most extensive numeric nutrient criteria (NNC) in the country. The NNC development process includes looking at and evaluating water quality trends. This allows the state to identify waters in need of protection.

# NPS GRANT AND FUNDING ADMINISTRATION



## 2. NPS GRANT AND FUNDING ADMINISTRATION

The NPS Management Program is responsible for the day-to-day administration and implementation of Florida's 319(h) Grant program and the state's Statewide Waterquality Assistance Grant (SWAG) program, as well as other state-funded NPS projects.

#### Section 319 Grant Administration – Challenges

Historically, Florida focused its 319 funds on the construction of turn-dirt, pollution reduction projects. While this project-focused approach results in significant environmental benefit, it makes drawing down the 319 funds more difficult because the liquidation of funds depends on construction schedules. Over the past several years, the Department has been working with the EPA on ways to decrease its unliquidated obligation (ULO).

The NPS Management Program has instituted several changes, as follows, to reduce the unliquidated obligation:

- Submit the work plan to the EPA earlier in the year so that approval by the EPA is concurrent with the grant becoming available.
- Revise the request for proposals to solicit projects with time frames of three years or less.
- Adjust contract tasks to allow for earlier payments throughout the project duration.
- Work with the EPA to reduce the project approval time frame to encourage the submission of more shovel-ready projects.
- A committee in the NPS Management Program also meets quarterly to review the status of the projects in each of the active grants.
- Establish a goal of executing contracts within six months to one year of the EPA award.
- Identifying earlier in the process leftover funding from older projects.
- Submit to EPA potential projects that could be funded later if funding becomes available.
- Focusing on education/outreach, which can often be implemented on a shorter schedule.

Florida is developing a rigorous approach to environmental improvements, specifically focusing on accountability, transparency and collaboration with Florida Stakeholders. Governor DeSantis directed the Florida Department of Environmental Protection (DEP) and the Florida Fish and Wildlife Conservation Commission (FWC) to convene meetings of two task forces, focused on freshwater and saltwater algal blooms, respectively, to immediately address these critical water quality issues. Additionally, the new <u>Protecting Florida Together</u> website provides water quality status updates directly to the public.

In addition, the Department is working across programs to improve communication and coordination of its various funding programs. The Department anticipates that greater coordination among programs may improve outreach to the stakeholders and help identify additional potential 319(h) project opportunities. As part of this effort, the Department is working with its technical support office to develop a database for 319(h) and other Federal and State-funded project information for programs under the Deputy Secretary of Ecosystem Restoration. Further software efforts are expected in the next five years to improve linking water quality restoration funding with waterbody assessments and restoration results. This will allow the more timely exchange of information within the Department as well as to stakeholders.

The Department also enters its project information and annual reporting into the EPA's Grants Reporting and Tracking System (GRTS) system and will continue to do so on a timely basis.

The CWA Section 319(h) Grant Program created two sources of funds: NPS Program (formerly base) and Watershed Project (formerly incremental). Program funds are to be used by the states to implement aspects of their NPS programs, while the project funds are to be primarily used for the implementation of watershed-based plans to restore waters impaired by NPS pollution.<sup>3</sup> Florida projects funded with NPS funds are used for NPS program administration and outreach and education programs but may also be used for BMP implementation activities.

In August 2002, to "ensure that Section 319 projects funded with incremental [project] dollars make progress towards restoring waters impaired by nonpoint source pollution," the EPA created nine elements "critical to assur[ing] that public funds to address impaired waters are used effectively."<sup>4</sup> In September 2013, the EPA declared that all of Florida's adopted BMAPs are equivalent to the EPA's Nine Element Watershed Plans.

The projects funded with Watershed Project funds usually involve two components: BMP implementation and public education. Each project results in a comprehensive final report, showing the project from beginning to end, and, often, public education materials. Successful projects provide improvement to water quality in impaired waters through implementation of BMPs, the protection of unimpaired waters, or an increase in education on NPS pollution to the public. A project summary, called a Project Close Out, is prepared by the contract manager and provided to the EPA as the active grant timeframe is closed out.

To demonstrate that projects are eligible under the 319 MS4 permit guidelines, the NPS Management Program submits the selected projects to the agency's NPDES Program

<sup>&</sup>lt;sup>3</sup> 68 FR 60653, 60662.

<sup>4</sup> Id.

Administrator for review on an as-needed basis. The Administrator reviews the projects to ensure that there is no conflict with the MS4 requirements and submits a letter to the EPA summarizing the findings for each project, on an as-needed basis.

At least once a year the NPS Management Program sends out a Proposal Solicitation for projects to be funded under the 319 grant and state grant(s), with a link to the questions used to evaluate projects for potential project selection included in the solicitation package. Eligibility guidelines and instructions are updated on the NPS Management Program website as needed. Project proposals are identified under the following categories: Stormwater, Agricultural BMPs, OSTDS, Water Quality Monitoring only (of installed nonpoint source BMPs), Hydrologic Restoration, and Education only (not tied to a constructed BMP). The submitted projects are evaluated for consistency with the priorities outlined in this plan, and the scores are compared within each category. The percentage of funding available to each category is based on several factors, such as the number of projects submitted in each category, the restoration priority of the category, and the number of projects located in a priority area in each category. Projects are evaluated on criteria such as cost-effectiveness, readiness to proceed, nutrient load reductions, the use of innovative technologies and/or utilizing Low Impact Development/Green Infrastructure BMPs, and whether the project implements a restoration plan. At least one member of the BMAP program participates in these project evaluations to determine if and to what level a project is implementing BMAP priorities.

Projects in financially disadvantaged communities have also been encouraged. It is well understood that low-income areas often suffer disproportionately high and adverse environmental effects. The Section 319(h) grant application and scoring process was amended in 2011 to award points for projects that benefit low-income areas.

Each project funded by a Section 319(h) grant is assigned to a grant manager in the NPS Management Program to develop a grant agreement for the project. The grant agreement is set up as a cost reimbursement and provides written task requirements, budget details, timelines for task completion, a list of the deliverables and documentation that will be provided to the Department grant manager, a payment request schedule, and performance standards against which the deliverables and documentation will be judged. Any changes to the grant agreement, such as changes to timelines, have to be made through a contractual document signed by both parties. The Department grant manager reviews all invoices and supporting documentation and tracks the grant and match funding amounts throughout the duration of the project. They have a kickoff meeting with all relevant grantee staff (project manager, budget coordinator, legal, etc.) that are going to be involved with the project upon agreement execution so that all parties are aware of roles and responsibilities with completing the project on time and on budget. A quarterly progress report form that is attached to the agreement is then due to the Department's grant manager within 20 days of each calendar quarter from the time the agreement is executed until the agreement is completed and closed. This progress report identifies what progress took place for that calendar quarter for all tasks, along with identifying any delays or problems encountered.

When possible, grant manager's oversight includes at least one visit to the project site during the grant period to assess progress and have "hands-on" involvement of 319(h) grant projects. Payments to the grantee are made on the successful completion of each task (or a more frequent basis as detailed in the grant agreement scope of work). It is the responsibility of the Department grant manager to ensure that the project meets all contracted deliverables on time and all EPA grant requirements, and to provide assistance to the subawardee as needed to ensure a successful project. As a result, the Department grant manager and the subawardee grant manager create a close working relationship.

To track grants, the NPS Management Program utilizes the State of Florida Accounting System that meets all federal requirements and helps to ensure that all grant funds are spent and tracked properly. Each grant agreement is assigned a unique number that is used to track all grant expenditures. At least one staff member in the Division of Water Restoration Assistance enters all grant-related expenditures into a computerized database and tracking system as well as into the EPA's GRTS. At a minimum, all information in GRTS is updated by April 30 and October 31 of each year until the project and grant close.

The Department's Administrative Services Program works closely with the dedicated grant manager to ensure that all Section 319(h) grant conditions are met and financial statements are submitted in a timely manner.

### NPS Management Plan and Annual Reports

The Section 319 grant committee reviews the five-year NPS Management Plan annually to determine if updates are needed to the goals and actions in **Appendix 1**. The committee also reviews the plan to determine if there were major changes to any of the program areas described. At least every five years, the plan goes through a more rigorous review process. The Department evaluates whether the identified priorities, goals, and actions are still appropriate for the next NPS Management Plan. This more rigorous review also includes an evaluation of successes and needed improvements to the plan.

As required by Section 319(h) of the CWA, the state submits an NPS Annual Report to the EPA by December 31 of each year. The report serves as an update on the status of the goals, actions, and tracking measures in the work plan (**Appendix 1**).

#### State Water-quality Assistance Grant Administration

The NPS Management Program also manages the State Water-quality Assistance Grant (SWAG), where the Florida Legislature appropriates funds for the program annually. These grants are dedicated to the implementation of projects to reduce nonpoint source pollution discharged to impaired waters and are distributed through a competitive grant selection process. Priority for SWAG projects are evaluated on criteria such as cost-effectiveness, readiness to proceed, nutrient load reductions, the use of innovative technologies and/or utilizing Low Impact Development/Green Infrastructure BMPs, and whether the project implements a restoration plan. Local commitment to construct the project and conduct education on how the project will reduce pollution to the watershed is encouraged and part of the evaluation criteria, even though they are not required under the grant.

The SWAG grant funds are managed much like the EPA 319(h) grant funds. Each project is assigned to an NPS Management Program grant manager and construction is typically completed within a three-year period.

#### **Other State Funds**

The NPS Management Program also manages other water quality improvement projects funded directly by the state. Many of these projects are also focused in BMAP areas to help restore Florida's waters.

### Clean Water State Revolving Fund (CWSRF)

The CWSRF Program provides low-interest loans for planning, designing, and constructing water pollution control facilities. The NPS Management Program does not oversee this program, but provides information on the program to local stakeholders and works closely with the Department's State Revolving Fund (SRF) contract managers to share information on projects that are in the same communities and identify early in the project planning stage where stormwater treatment (especially with a low-impact development/green infrastructure component(s)) could be included for later 319 or SWAG funding. Additionally, the CWSRF gives priority to projects in BMAP areas to assist in the restoration of Florida's waters.

#### **Partnerships and Interagency Cooperation**

The Department's NPS Management Program has maintained and fostered a cooperative working relationship with other state agencies, WMDs, USDA–NRCS, universities, and local stakeholders. These partnerships are pivotal in redressing NPS pollution in the state's impaired waterbodies. **Table 2** lists the partners and lead agencies for the NPS

programs. More information on the partnerships can be found in each program section of this plan.

NPS Program	Lead Agency	Cooperating Partners
Urban	WMDs Local governments	WMDs, local governments, Florida Stormwater Association (FSA), universities, and third-party interest groups.
Agriculture	Florida Department of Agriculture and Consumer Services (FDACS) Department WMDs	FDACS, WMDs, USDA-NRCS, USDA Farm Service Agency, UF-IFAS, FAMU, FDOH, FWCC, other universities, agricultural commodity associations, and third-party interest groups.
Forestry	FDACS-Florida Forest Service (FFS)	FDACS FFS, WMDs, Florida Forestry Association, forestry companies, universities, and third-party interest groups
Urban Stormwater	Department WMDs	WMDs, local governments, FSA, universities, and third-party interest groups.
On-Site Wastewater	Florida Department of Health (FDOH), Department	FDOH, local governments, universities, and third-party interest groups
Ground Water	Department WMDs	WMDs, FDACS, local governments, universities, and third-party interest groups

### TABLE 2. NPS LEAD AGENCIES AND COOPERATING PARTNERS

# **URBAN STORMWATER MANAGEMENT**



## 3. URBAN STORMWATER MANAGEMENT

### Introduction

Decreasing nutrient pollution from urban areas is a high priority for the Department. One of the major causes of urban stormwater pollution is activity associated with increasing population. Construction activities as well as increased amounts of impervious surface can cause nutrient impairments in nearby waters. The Department addresses urban stormwater issues by using its BMAP process to identify appropriate projects and the collaboration of **BMAP** and Nonpoint Source Management Program staff to identify urban stormwater projects that are eligible for 319 funding. To measure its success in this high-priority issue, the Department will document the number of urban stormwater projects included in BMAPs each year as well as the number of urban stormwater projects funded in BMAPs each year.

Another priority in addressing nutrient pollution from urban stormwater is public education. Often the public does not understand how daily activities such as fertilizing a lawn or the types of landscaping vegetation used can make a difference in urban stormwater pollution. The Department has successfully partnered with the University of Florida over the past 26+ years to implement the Florida-Friendly Landscaping (FFL) Program, comprised of three programs that target homeowners, professional landscapers, and builders/developers, respectively. The Department conducts these and other public education opportunities across the state and awards appropriate nutrient reduction credits to local entities that are committed to these programs. To measure its progress on this priority issue, the Department will document the number of classes provided each year for each program.

While the Department or partners conducts these training activities across the state, it also provides incentives for these programs in the BMAP process. The Department incorporates these programs and activities into BMAPs and provides local governments that are committed to these activities appropriate nutrient reduction credits. To encourage innovative technologies, the Department awards provisional nutrient reduction credits that are verified through a monitoring program. The Department is open to and encourages the use of new and innovative nutrient reduction technologies, including GI/LID practices. NPS and BMAP staff work together to identify appropriate funding opportunities for these types of activities.

As stated previously, Florida is growing quickly which leads to increased urban pollution impacts. Florida uses a multifaceted approach to address urban sources of pollution. From the erosion and sedimentation of construction sites and unpaved roads, to residential fertilizer application, to new development, the state manages urban stormwater runoff in a variety of ways, including land use planning, regulation, public education, technical and financial assistance, and compliance monitoring The continued implementation of urban NPS programs is essential to minimize the adverse environmental effects associated with the growth and associated changes in land use. The goals of the state's urban NPS Management Program are as follows:

- Education: Educate the public and industry through outreach and training on subjects such as personal pollution, erosion control, and fertilizer/pesticide application.
- Innovative Technologies: Support the development of innovative technologies to prevent stormwater pollutants from contaminating nearby waterbodies.
- Watershed Plans: Work with federal, state, and local stakeholders to develop and implement watershed plans geared towards meeting TMDLs.
- Support Local Projects with Federal and State Funding: Use the federal and state grant/loan programs to support local communities in implementing projects that are necessary for meeting TMDLs. Provide information to BMAP stakeholders on the 319(h), SWAG, and CWSRF Grant/Loan Programs.

#### Education

Educating the public on the causes and possible solutions for NPS pollution is critical. It is not enough to identify the problem to the public; the state must be instrumental in empowering the public to do their part and help be part of the solution. To that end, the Department prioritizes public education in both the urban and agricultural sectors. The following are some examples of the NPS Management Program's educational programs that address urban NPS pollution.

#### Florida-Friendly Landscaping

The NPS Management Program began providing funding for the FFL Program in 1994 under the name Florida Yards and Neighborhoods. As a partnership with the Department and some of the WMDs, and led by UF–IFAS and the Department, this program, which began in four counties, immediately took off and is one of the most successful of its kind in the country. As of 2020, the program was active in at least 48 of Florida's 67 counties (down from a high of 52 due to budget cuts and/or UF/IFAS county Agent availability).

The program consists of three subprograms, as follows:

- The Florida Yards and Neighborhoods Homeowner Program educates homeowners on how to design, install, and maintain Florida-Friendly Landscapes.
- The Florida Yards and Neighborhoods Builder and Developer Program (which may be rebranded as the Florida-Friendly Communities Program) educates builders and developers, landscape architects, homeowners' associations, and property managers on how to design, install, and maintain Florida-friendly landscapes, including Low-Impact Development/Green Infrastructure practices.
- The Green Industries Best Management Practices Program trains and certifies landscape professionals on appropriate techniques for irrigation, fertilization and application of fertilizers on Florida lawns.

To assess its program, UF–IFAS, working with the National Oceanic and Atmospheric Administration (NOAA) and the Department's Coastal Training Program staff, began community-based social marketing research to determine whether education was leading to behavioral changes. More information on the <u>FFL Program</u> can be found online.

In addition to the FFL State office grant agreement that is funded annually out of the 319(h) grant to implement this successful 26+ year partnership with UF/IFAS, NPS management staff are working to increase the reach and name recognition of the FFL Program. FFL outreach is a priority of the NPS program because of an increase in educational programs at the local level on FFL topics, primarily fertilizer, plant selection, and irrigation. It is important to make sure the FFL messaging is reaching key target audiences and is being interpreted correctly to avoid industry conflicts, provide Florida residents with science-based information, and to protect Florida's natural resources. Examples of relevant FFL promotional activities are identified below.

- Continue to build upon existing marketing efforts to increase program name recognition and community buy-in, such as modernizing the FFL website to increase usability and navigation, making the apps free of charge, redesigning educational materials to better distinguish and promote the information contained within each material, and including branding/messaging guidance that the county UF/IFAS extension agents can use for print materials and social media for more consistent messaging and reaching a diversity of audiences.
- Use of State funding to Single-Sponsor Season 1 of the "Flip My Florida Yard" (FMFY) HGTV-type gardening themed reality TV series, expected to film in Fall 2020, air on major Florida broadcast television networks Spring 2021, and later to

be digitally broadcast on Discover Florida and Amazon Prime. If Season 1 is successful, the Department may decide to sponsor further seasons.

- The series will showcase the 9 FFL principles established in 2001 under Chapter 373.185, Florida Statutes: 1) Right Plant, Right Place; 2) Water Efficiently; 3) Fertilize Appropriately; 4) Mulch; 5) Attract Wildlife; 6) Manage Yard Pests Responsibly; 7) Recycle; 8) Reduce Stormwater Runoff; and 9) Protect the Waterfront. Each of the 10 new episodes representing the geographic and demographic diversity of Florida will contain a "flip" segment, a [Yard Science] segment, and will send the homeowners whose yard is being "flipped" to a nearby Florida State Park for the day.
- FFL in a Minute Radio Show:
  - The radio show began covering one-minute segments of FFL-related topics on National Public Radio WUFT 89.1/90.1 station starting March 2nd, 2020 and will air a new episode every weekday (each episode played twice a day). The station reaches 16 counties in north central Florida. <u>https://www.wuft.org/fm/sponsorship/</u> <u>https://radio-locator.com/cgi-bin/pat?call=WUFT&service=FM</u>
- Expansion of the Florida-Friendly Communities Program to further encourage builders and developers in Florida to implement Green Infrastructure practices when developing or redeveloping infrastructure.

#### Green Infrastructure/Low-Impact Development (GI/LID)

In 2019, the NPS management team held regional stakeholder educator review/brainstorming meetings to gather information about interest in implementing GI/LID projects and determine what barriers existed. Several key findings from these meetings included the need for education about: the benefits of GI/LID, maintenance of GI/LID, and design and implementation of GI/LID. Participants in the regional meetings identified builders, developers, elected officials, and city planners as some of the main stakeholders that need to be educated. Elected officials were considered a main focus.

As a result of the spring of 2019 meetings, the NPS education team identified two main projects to support GI/LID education with the intent of increasing GI/LID project construction/implementation in Florida: 1) Non-technical education will target stakeholders responsible for decision-making in development/redevelopment of a community to help prioritize enthusiasm and funding for these projects; 2) Technical education will focus on educating the individuals responsible for designing, constructing, and maintaining the GI/LID infrastructure on specific information needed to actually implement a project.

LID is a priority of the NPS management program because it has been identified as a Best Management Practice (BMP) for treating stormwater in new development and redevelopment. The NPS management staff are working to increase GI/LID implementation in Florida through various methods, examples identified below.

- Marketing GI/LID as an endorsed BMP through marketing campaigns, workshops, website, etc.
- Marketing state and federal grant funding for GI/LID through marketing campaigns, workshops, website, etc.
- Developing statewide technical guidance and trainings on GI/LID design, construction, and maintenance.
- Constructing demonstration projects.
- Coordinating with Florida's Clean Water State Revolving Fund program to identify projects early in the planning stage that could benefit from implementing GI/LID and determining if we can use State or Federal funds after the project is fully designed to construct project elements.

#### **Golf Course Pollution Prevention**

One of the ongoing efforts for the Department staff is outreach to Florida's golf course community. This is a priority in some of the state's BMAP areas and is an educational and outreach opportunity for staff. To measure progress on this outreach effort, the Department will report the number of golf courses that staff have contacted and obtained information.

#### Local Educational Projects

The 319 Grant Program has provided funding to local communities for educational projects pertaining to personal pollution and intends to develop and provide educational toolkits for local governments to use as a consistent approach to messaging.

The NPS management program has seen the need for consistent nonpoint source pollution education around the state. Having a cohesive message will increase public awareness on NPS issues while reducing the cost on individual communities to develop messaging.

The NPS toolkits are expected to be resources collected for use by local governments, UF/IFAS extension agents, and other NPS educators. The toolkit topics will include FFL, illicit discharge, septic systems maintenance and connection to sewer, GI/LID, Florida's water resources, and other relevant topics.

• NPS Publication Tool - a web-based system that allows users to select departmentapproved messaging and imagery to produce downloadable materials such as fliers, billboards, social media posts, etc.

- Marketing for nonpoint source pollution abatement education through marketing campaigns, workshops, website(s), etc.
- Development of youth and school education resources

#### Innovative Technologies

Florida encourages the use of innovative technologies to manage urban stormwater through several means. Applications for both the 319 and state grants are evaluated, giving more weight to projects utilizing innovative technologies.

The state Legislature has appropriated funds for NPS management projects, specifying that innovative technologies may be used. In the State Fiscal Years 2019-2020 and 2020-2021, the Florida Legislature also appropriated funding for an Innovative Technologies grant to the Department to work with local government towards reducing harmful algal blooms through technological research and treatment of waterbodies.

#### Watershed Plan Development

A number of the state's urban areas are in an area with either an adopted or developing BMAP or other watershed-based plan. Many impaired waterbodies are in or near urban areas due to a number of pollutants in stormwater runoff, such as lawn fertilizers and pesticides, pet waste, sediments, organic pollutants from impervious surfaces, and septic leachate that migrates through the ground to lower-lying areas. Nutrient pollution is a major concern in Florida's urban areas, and nutrient impairments have become a priority for BMAP development.

#### **Support Local Communities in Stormwater Pollution Reduction**

Stakeholders are provided with information on what types of funding sources are available to assist with the implementation of stormwater BMPs that will help them achieve their TMDLs. NPS Management Program grant managers attend public meetings and participate in teleconferences with stakeholders to present information on funding sources, including the 319(h) and State grant programs as well as the CWSRF loan program.

There are certain limitations that make treating urban NPS pollution at its source difficult. Florida's shallow water table in the southern and coastal regions can prohibit the use of certain types of BMPs, such as swales. Older urban developments or more concentrated urban areas may not have the available land to treat stormwater NPS pollution at its source.

BMPs must also be effective for the area utilized. Different soil types, climate, topography, and water tables demand different BMPs. For example, retention/

infiltration basins should not be used in areas that will not allow the complete infiltration of water into the soil (that is, in areas with slowly percolating soils and/or high water tables).

These BMPs work best if part of a larger treatment train where the first BMP is like the first car in a train. In Florida, 90% of the pollutants resulting from an immediate rain event come from the first one inch of runoff.<sup>5</sup> If this "first flush" can be treated, it stands to reason that significant water quality benefits will be achieved. Infiltration and exfiltration trenches, for example, retain the first flush and reduce runoff at peak times, allowing for treatment, and thus are very popular in Florida. However, if placed alongside a secondary or tertiary system, the treatment train allows a significant amount of the pollutants to be removed prior to discharging to the state's waters. The Department encourages the use of the Florida-specific <u>BMP TRAINS</u> Analysis model to calculate nutrient load reduction for BMPs.

This document describes the DEP methods to calculate total nitrogen (TN) and total phosphorus (TP) reductions for urban stormwater loads related to surface watershed restoration, when site-specific information is not available. These calculation methods represent typical BMP performance, which may be useful to stakeholders when selecting BMPs to achieve surface water nutrient load reductions related to the development and implementation of basin management action plans (BMAPs), 4e plans, and 4b/reasonable assurance plans (RAPs). DEP assigns nutrient removal efficiencies and nutrient credits to BMPs on a case-by-case basis, using the information in this document as a guide during the decision-making process. This working document will be updated periodically as new information becomes available.

#### **Point Source Stormwater (NPDES Stormwater Permitting)**

In 1987, the United States Congress established Section 402(p) as part of the federal CWA Reauthorization. This section of the law amended the scope of the federal NPDES permitting program to designate certain stormwater discharges as "point sources" of pollution. These stormwater discharges include certain discharges that are associated with industrial activities designated by specific standard industrial classification (SIC) codes, construction sites disturbing one or more acres of land, and the master drainage systems of local governments with certain population thresholds, known as MS4s. The EPA authorized the Department to implement the NPDES stormwater program in 2000. Though considered point sources, these types of point sources are heavily influenced and affected by NPS pollution. These permitting programs focus on controlling the impact of new sources of stormwater. Therefore, the state addresses urban stormwater through retrofits and the Florida Stormwater, Erosion, and Sedimentation Control Inspector Program.

<sup>&</sup>lt;sup>5</sup> Livingston, E., and E. McCarron, *Stormwater management: A guide for Floridians*, p. 19.

More information on the Department's <u>NPDES Program</u> is available online. The Environmental Resource Permit (ERP) Program also addresses issues related to stormwater. More information on the <u>ERP Program</u> is available online.


The Florida Legislature in FY 2020 updated F.S. 373.4131(6)(a) Statewide environmental resource permitting rules to mandate by January 1, 2021:

"The Department and the water management districts shall initiate rulemaking to update the stormwater design and operation regulations, including updates to the Environmental Resource Permit Applicant's Handbook, using the most recent scientific information available. As part of rule development, the Department shall consider and address low-impact design best management practices and design criteria that increase the removal of nutrients from stormwater discharges, and measures for consistent application of the net improvement performance standard to ensure significant reductions of any pollutant loading to a waterbody."

#### **Partners**

The Department works with many partners to protect and restore waterbodies in urban areas. These partners include the WMDs, local governments, FSA, universities, and third-party interest groups.

# SURFACE WATER, COASTAL, AND WETLAND NPS MANAGEMENT



Page 44 of 109, Florida Nonpoint Source Program Update – October 2021

## 4. SURFACE WATER, COASTAL, AND WETLAND NPS MANAGEMENT

#### Florida Surface Water

The Department focuses its 319(h) NPS activities in surface water and coastal systems to address nutrient and bacterial pollution. The Department's activities in these areas occur largely through the BMAP process, as described previously. The Department has adopted BMAPs for some of the most significant surface water and coastal systems in Florida, including the Lower St. Johns River, the St. Lucie River and Estuary, the Caloosahatchee River and Estuary, and Lake Okeechobee. The Department has ongoing monitoring, data collection and analysis, and project identification activities for all of its adopted BMAPs.

Within its approval for new and operating OSTDS, the EPA stated that Florida "has satisfied" the requirements of the Coastal Zone Act Reauthorization Amendments (CZARA) by "incorporating a well-funded and targeted approach statewide." The approval notes the use of a data systems program; the state's "robust" OSTDS licensing, certification, and standards of inspection program; point-of-sale outreach; and a "very professional" public outreach campaign. The EPA notes "most importantly" that Florida is "providing guidance and technical assistance to the local Health Department offices to help them systematically implement broad [OSTDS] inspection programs on a county-to-county basis and to educate the public about inspections and maintenance." Florida is committed to continue working with county Health Departments on OSTDS inventory and inspection programs.

The Florida Legislature included in it's FY 2020 Statutes a directive for the Department to adopt rules by July 1, 2022 relating to the location of OSTDS, including establishing setback distances, to prevent groundwater contamination and surface water contamination and to preserve public health. The rules must consider conventional and enhanced nutrient-reducing OSTDS designs, impaired or degraded water bodies, domestic wastewater and drinking water infrastructure, potable water sources, nonpotable wells, stormwater infrastructure, the OSTDS remediation plans developed pursuant to s. 403.067(7)(a)9.b., F.S., nutrient pollution, and the recommendations of the new Department-led OSTDS technical advisory committee established pursuit to s. 381.00652. The rules must also allow a person to apply for and receive a variance from a rule requirement upon demonstration that the requirement would cause and undue hardship and granting the variance would not cause or contribute to the exceedance of a TMDL.

Surface waters are waters on the surface of the earth, contained in bounds created naturally or artificially, including the Atlantic Ocean, the Gulf of Mexico, bays, bayous,

sounds, estuaries, lagoons, lakes, ponds, impoundments, rivers, streams, springs, creeks, branches, sloughs, tributaries, and other watercourses. The landward extent of a surface water is wetlands: the mean high water line elevation for tidal waterbodies; the ordinary high water line for nontidal natural waterbodies; and the top of the bank or seasonal high water line for certain artificial lakes, borrow pits, canals, ditches, and other artificial waterbodies.

#### Surface Water Improvement and Management (SWIM) Program

The state's WMDs have implemented the SWIM Act of 1987 (Sections 373.451 – 373.4595, F.S.), which was created to address mounting concern over the loss of natural systems that help maintain water quality and to provide habitat in the state's major waterbodies. It marked a transition from more narrowly focused environmental protection programs to comprehensive watershed management approaches.

The chief impetus for the SWIM Act was the impairment of several major waterbodies that demonstrated the need for large-scale and long-term restoration actions. Poor water quality – together with losses of fisheries and habitat in waterbodies such as Tampa Bay, Lake Okeechobee, Biscayne Bay, Lake Apopka, and the Indian River Lagoon – raised considerable public concern over the ability of existing, single-purpose programs to produce the long-term, coordinated actions needed to restore them. NPS pollution was the primary target of these programs, since point sources of pollution, such as domestic and industrial wastewater discharges, were already being controlled. The SWIM Act recognized that reducing NPS loadings requires a comprehensive, long-term approach that relies on cooperative watershed management among all levels of government.

The state's surface water restoration efforts are addressed through the BMAPs. This is discussed in more detail in Section 1, *Watershed Management*. The SWIM Act was the precursor to the FWRA, which was adopted in 1999. Today, statewide efforts for water quality restoration are prioritized through the FWRA and BMAPs. The WMDs' SWIM Programs assist in restoration by providing local funding and projects for the implementation of BMAPs.

#### **SWIM Program Framework**

The SWIM Act established a process and criteria in which the WMDs, in cooperation with local and state agencies, develop plans, programs, and projects to restore and protect waterbodies of statewide significance. Under the provisions of the act, a major emphasis is placed on implementing waterbody and watershed strategies to control NPS pollution and restore and maintain the overall water quality and health of aquatic systems.

To accomplish these objectives, the Florida Legislature provided the following major elements in the SWIM Act:

- The WMDs are responsible for identifying priority waterbodies, developing restoration and protection plans for priority waterbodies, and implementing the plans. The districts are to ensure local government, public, and state agency participation in identifying priority waterbodies and developing and implementing SWIM plans.
- The Department reviews and approves the identification of priority waterbodies and the development of SWIM plans with assistance from FDACS, the Florida Department of Community Affairs (FDCA), and the Florida Fish and Wildlife Conservation Commission (FWCC). The Department provides general oversight of the program and reviews expenditures of state funds (Chapter 62-43, F.A.C.).

These efforts have served as a foundation to, and have largely been replaced by, the Florida BMAPs.

#### **Coastal Protection**

Protecting Florida's coast is a priority for the Department. Many of the programs that protect Florida's coast reside in other areas of the Department, such as the Office of Resilience and Coastal Protection (RCP), as well as other agencies.

On March 27, 2008, in accordance with the Coastal Zone Management Act, the EPA and NOAA found that "the state of Florida has satisfied all conditions placed on approval of the Florida coastal nonpoint pollution control program...." To date, of the 29 coastal states (excluding territories), Florida is one of 17 states to have a fully approved program. Under the federal Coastal Zone Act Reauthorization Amendments, all of Florida is considered coastal and, as such, represents recognition of Florida's significant statewide efforts to protect its world-famous coastline. The Department works with a number of partners and programs to protect Florida's coastal areas. The <u>NOAA/EPA Florida Final Decision Document</u> is available online.

The Department's RCP manages more than 4 million areas of submerged lands and select coastal uplands (including 41 aquatic preserves, encompassing almost 2 million acres. They have been protected by law since 1975 under the Florida Aquatic Preserve Act (Section 258.35, *et seq*, F.S.) for their aesthetic, biological, and scientific values). RCP is also an integral partner in the NPS Management Section's Green Industries BMP Program, discussed in the *Urban* section of this plan.

The Department counts itself one of several partners responsible for preserving and protecting the state's natural coastlines. More information on the Department's <u>Office of Resilience and Coastal Protection programs</u> is available online.

#### **Clean Marina Program**

With more than 1,350 miles of coastline, 50,000 miles of inland and coastal rivers and streams, 700 freshwater springs, and countless lakes, Floridians depend on water more than any other natural resource. Since 2000, the Department has encouraged clean boating through the development of programs that recognize facilities engaging in environmentally friendly practices, beyond regulatory requirements, in and around Florida's waterways.



The Florida *Clean Marina* Program is a voluntary designation program with a proactive approach to environmental stewardship. Participants receive assistance in implementing BMPs through on-site and longdistance technical assistance, mentoring by other *Clean Marinas*, and continuing education. To become designated as a *Clean Marina*,

facilities must implement a set of environmental measures designed to protect Florida's waterways. These measures address critical environmental issues such as sensitive habitat, waste management, stormwater control, spill prevention, and emergency preparedness. Designated facilities and those facilities seeking designation receive ongoing technical support from the Florida *Clean Marina* Program and the *Clean Boating* Partnership. More information on the <u>*Clean Marina* Program</u> is available online.

#### Public Health Issues in Marine Waters

FDOH is tasked with monitoring beach locations in Florida for fecal coliform and enterococci bacteria. Elevated sources are a result of stormwater runoff, pets, wildlife, or human sewage. Advisories are issued for high results, and if exceedances are seen for a given beach for 21 days, the Department places the waterbody on its list of potentially impaired waters so that the impairment can be verified and sources addressed. On a case-by-case basis the Department evaluates bacterial data to determine the need for restoration plan development. For example, the Department is implementing a plan for Bayou Chico and Lower St. Johns Tributaries, as well as the Hillsborough River.

In addition, the Department works with FDACS to identify bacterial impacts on shellfishing areas. Also related to human health is the issue of red tide. This type of harmful algal bloom (HAB) has caused significant economic losses to the fisheries and tourism industries. It is also responsible for causing respiratory and other health effects on people in locations where blooms are occurring. In Florida, the species that causes most red tides is *Karenia brevis*, which thrives in high-salinity areas and is especially found off the coast of southwest Florida. Red tides typically begin in nutrient-poor water 18 to 74 kilometers offshore; the organisms are able to survive in these areas due to the cells' ability to process nutrients. Increased nutrient levels nearer to the shore allow these harmful algae to multiply, and currents disperse the bloom up and down shorelines.

An interagency and private party task force, the Florida Harmful Algal Bloom Task Force, was established in 1997 and re-established in 2019 to identify gaps in the data that have been collected and to recommend additional research and monitoring needed on Florida red tides, other HABs, and their associated effects. In 2000, the Florida Fish and Wildlife Research Institute (FWRI) Red Tide Offshore Monitoring Program was established to help monitor and detect HABs in Florida by asking volunteers to collect offshore water samples. Red tide continues to be studied, both in its effects on humans and fisheries, and humans' effect on it. More information on <u>red tide in Florida</u> is available online.

#### **Beaches and Coastal Systems**

Florida's Coastal Construction Control Line (CCCL) Program ensures that structures do not destabilize or destroy beach and dune systems. A CCCL establishes a jurisdictional area in which special construction siting and design criteria are applied due to anticipated impacts on the beach during a storm event. This includes restrictions that minimize impacts to dune systems, neighboring properties, native salt-resistant vegetation, and marine turtles. More information on the <u>CCCL Permitting Program</u> is available online. The Joint Coastal Permit (JCP) Program is the concurrent permitting program for coastal construction authorization, ERP, and sovereign Submerged Lands authorization (Section 161.055, F.S.).

Under the Beach Erosion Control Program, financial assistance is provided to municipalities to conduct activities such as "beach restoration and nourishment activities, project design and engineering studies, environmental studies and monitoring, inlet management planning, inlet sand transfer, dune restoration and protection activities, and other beach erosion prevention related activities consistent with the adopted Strategic Beach Management Plan." The program is also responsible for implementing the Beach and Shore Preservation Act, including management plans. More information on the Department's <u>Coastal Management Program</u> is available online.

#### The Florida Everglades

Nearly 8.9 million acres of Florida's southern peninsula, from the lakes and marshes of central Florida to Florida Bay, were once composed of interconnected wetlands; of those 8.9 million acres, 4 million were known as the Everglades. <u>Over the last 20 years</u>, Florida has invested \$1.8 billion in phosphorus control programs that have significantly improved Everglades water quality. Additionally, under the 50-50 state federal partnership for the Comprehensive Everglades Restoration Plan (CERP), which encompasses 16 counties over an 18,000-square-mile area, Florida is responsible for 50% of the cost to implement the \$13.4 billion, multidecade plan; to date, the state has invested \$2.5 billion to implement CERP.

Additionally, in 2007, the Florida Legislature expanded the Lake Okeechobee Protection Act (LOPA) to include the protection and restoration of the Lake Okeechobee watershed and the Caloosahatchee and St. Lucie Estuaries under the Northern Everglades and Estuaries Protection Program (NEEPP). Florida will set aside land, construct treatment wetlands, and identify the water storage areas needed to improve the quality, timing, and distribution of water flowing into Lake Okeechobee and the St. Lucie and Caloosahatchee Estuaries.

Restoring the Everglades' 2.4-million-acre marsh also means reviving the habitat for dozens of threatened and endangered species, establishing a reliable supply of water for millions of Floridians, and providing flood control to the south Florida area. As of April 2018, EAA Best Management Practices and Stormwater Treatment Areas together have removed more than 6,165 metric tons of total phosphorus from water entering the Everglades Protection Area. The construction of 57,000 acres of man-made treatment marshes, which use native plants to naturally remove excess nutrients from water flowing into the Everglades, combined with the use of improved agricultural practices, have <u>reduced phosphorus concentrations</u> by more than 77%.

#### **Everglades Water Quality Improvements**

The state and the South Florida Water Management District (SFWMD) have worked diligently to implement water quality improvements and lower phosphorus levels in Everglades-bound waters. This is being accomplished through the implementation of the farming BMP program, funded in part by the Section 319 Grant Program, and the construction and operation of Stormwater Treatment Areas (STAs) in compliance with the state's Everglades Forever Act.

#### WATER QUALITY IMPROVEMENTS IN THE FLORIDA EVERGLADES

- Five Everglades STAs are operational, with an effective treatment area of 57,000 acres, including 12,000 acres completed in 2012.
- In Water Year (WY) 2018, these constructed wetlands treated more than 1.6 million acre-feet of water, reducing phosphorus loads by 77%.
- To date, the STAs have treated more than 20.1 million acre-feet of water and have retained approximately 2,604 metric tons of phosphorus.
- Farming BMPs under the SFWMD regulatory source control program on 640,000 acres of agricultural lands south of the Lake Okeechobee have resulted in annual average phosphorus reductions greater that 57%, more than twice the amount required by state law.

#### **Partners**

The Department works with many partners to protect and surface and coastal areas. These partners include the WMDs, FDOH, FDACS, universities, and third-party interest groups.

## GROUND WATER AND SPRINGS NPS MANAGEMENT PROGRAMS



# 5. GROUND WATER AND SPRINGS NPS MANAGEMENT PROGRAMS

Protecting Florida's ground water and springs is a high priority for the Department. Many of Florida's springs are currently impaired for nitrogen in the form of nitrate. The sources of nitrogen pollution to the springs and ground water can include agriculture, septic tanks, and urban fertilizer. The Department focuses its efforts on addressing this issue by identifying appropriate projects through its BMAP or other watershed-based restoration plan process. To measure its progress in this area, the Department will report the number of NPS projects included in springs BMAPs each year.

Springs are largely located in the northern part of the state where the soils are well drained. Because the ground water systems for springs are complicated, the Department is using a number of tools, discussed in more detail below, to help identify potential nutrient sources impacting the springs. In some cases it appears agricultural runoff is a leading contributor to springs impairments. In other cases, it appears that OSTDS are a leading nutrient contributor. In still other cases, it is a combination of the two.

Developing and updating adopted BMAPs and identifying water pollution reduction projects in springs areas is a high priority for the Department. These projects may include septic tank upgrades, septic to sewer projects, and the development and implementation of BMPs in both urban and agricultural areas. The Department is working with FDOH on septic tank inventories and options, and with FDACS on the development and updating of BMPs for agricultural activities. The Department is also working with the USDA–NRCS on its NWQI initiative. The Department works with these partners to identify potential 319 funding opportunities as well.

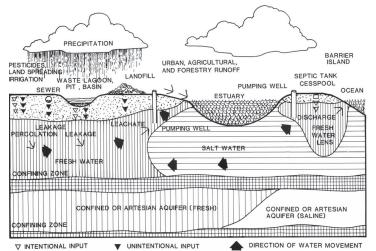
Ground water is one of Florida's most vital resources, as it is the primary source of drinking water for nearly <u>90%</u> of the state's population and 42 million annual visitors. Florida's ground water is a clean, relatively inexpensive, and readily available source of drinking water. About 80% of Floridians are served by public water systems, while the other 20% receive their water from "limited-use" public water systems and private wells. Additionally, over 50% of all other water needs, including agriculture, industry, mining, and electric power generation, are supplied by ground water sources.

Furthermore, most of Florida's ecosystems depend on ground water, either directly or indirectly. Also, of greatest concern to the state's residents, most of Florida's potable water supply comes from ground water, with two aquifer systems being the major ground water sources: the Floridan aquifer system, which supplies about 60% of Florida's potable water supply, and the Biscayne aquifer of the surficial aquifer system, which supplies about 18%. In all, Florida's aquifers provide the state with over 8 billion gallons of water each day.

Ground water is also the source of much of the surface flow in Florida's streams — in the "Springs Coast region of western Florida, for example, ground water provides 70 to 80% of the flow to rivers in this area." While there is not a complete count of all springs in Florida, there are more than 1,000 named springs, ranging in size from very small seeps discharging little more than a trickle of water, to first-magnitude springs such as Wakulla Spring, Silver Springs, and Weeki Wachee Spring, which discharge hundreds of millions of gallons of water per day. These springs help maintain river flows, as well as salinity balances in some estuaries. Thus, what affects ground water can have important effects on surface waters, fish, and wildlife and their respective habitats. Therefore, protecting and restoring Florida springs is a high priority.

One of the challenges with springs restoration is knowing how changes in land use and other anthropogenic activities affect water quality in the spring and associated springshed. To address this uncertainty, the Department is developing and refining source tracking tools to better predict the contribution from sources and their impact to springs.

Historically, Florida's ground water monitoring activities focused almost entirely on protecting drinking water supplies. In addition to this focus, the Department now also integrates ground water data into its watershed assessments to help in the evaluation of ground water impacts on surface water quality. This is especially important in Florida, where ground water is a major source of water to streams, canals, lakes, and estuaries. Because of this ground water-surface water interaction, it is important to assess ground water quality, identify potential pollutants, establish whether they are likely to be discharged to surface water, and identify any potential impacts that may already be expressed as surface water impairments.





<sup>&</sup>lt;sup>6</sup> Livingston, E., and E. McCarron, <u>Stormwater management: A guide for Floridians, ground water estuarine connection</u>, p. 12 (last accessed October 12, 2012).

A hydrological divide affects the movement of ground water in Florida. With the notable exceptions of the immense St. Johns River and the Ocklawaha River, little surface or ground water moves across this divide. Waters lying to the north are fed primarily by rain and interstate sources; those lying to the south are fed primarily by rain.



FIGURE 3. FLORIDA'S HYDROLOGICAL DIVIDE<sup>7</sup>

Threats to ground water and springs can come from many sources. The primary pollutant of concern is nitrogen in the form of nitrate. Nature, in the forms of severe weather, droughts, and sinkholes, can play an important role in changing the quality of ground water. However, the major sources of contamination in ground water are from human activities. Some of these include fertilizer, chemicals and animal waste from farming areas; wastewater application areas; OSTDS, or septic systems; and the residential use of chemicals and fertilizers. The major issues impacting the health of springs include population growth, urban sprawl, the expansion of farming areas, a growing demand for ground water, and the introduction of wastewater, fertilizers, pesticides, and other pollutants to springsheds.

<sup>&</sup>lt;sup>7</sup> Department, September 2010, *Integrated water quality assessment for Florida: 2010 305(b) report and 303(d) list update*, p. 16, citing Fernald and Purdum, 1998 (last accessed October 10, 2012).

Threats to the quality and quantity of water in Florida's ground water and springs fall into three different categories: inputs or the contaminants that are put in; outputs or the amount of water taken out of the aquifer; and impacts or the physical damage caused in and around springs and downstream spring runs. NPS activities that may have adverse impacts on ground water and springs include leaching of fertilizers from farmlands, turf, and landscapes; ground water withdrawals for irrigation, municipal, or industrial uses that exceed the capacity of the aquifer; the discharge of stormwater into sinkholes; the use of sinkholes for waste disposal; the disposal of animal waste from livestock farms; the disposal of domestic wastewater in septic tanks and at municipal wastewater application sites; recreational damage to spring basins causing erosion, the trampling of native vegetation, and littering; and invasive species, which are encouraged by heavy nitrates in the water and other human impacts.

To protect its ground water and spring resources, Florida has incorporated ground water protection into many of its programs that regulate water quality at waste treatment facilities, regulate consumptive use from wells, and provide training and guidelines on agricultural stewardship. Also, the state administers the delegated federal Underground Injection Control (UIC) Program, which regulates the underground injection of wastewater and develops responsive monitoring programs.

#### **Ground Water Regulatory Programs**

Florida's ground waters are protected and managed through a number of regulatory programs that are implemented by the Department, the WMDs, FDACS, and local governments.

#### Florida Department of Environmental Protection

The Department exercises regulatory authority over ground water quality. Ground water is protected through permitting and monitoring requirements, and the ground water quality standards contained in Department regulations. At present, the Department's ground water rules are specified in Chapters 62-520 and 62-522, F.A.C., and implemented through the chapters of the Florida Administrative Code.**3**.

At the state level, the Department is responsible for ground water *protection* and ground water *regulation*.

Florida's regulation of ground water quality is implemented in the Water Resources Division, whose programs are responsible for the implementation and support of regulatory actions that monitor and protect ground water quality. In Florida, ground water standards are equivalent to drinking water standards.<sup>8</sup> By definition, a violation

<sup>&</sup>lt;sup>8</sup> The Department exercises regulatory authority over ground water quality under Chapter 62-520, F.A.C.

of any ground water standard or criterion constitutes pollution. Regulatory programs affecting ground water include the following:

- Ground Water Classes, Standards, and Exemptions.
- Underground Injection Control Program. The Department's UIC Program consists of a team of geologists and engineers dedicated to protecting the state's underground sources of drinking water (USDW) while maintaining the lawful option of disposal of appropriately treated fluids via underground injection wells. The UIC Program also is dedicated to preventing the degradation of the quality of other aquifers adjacent to the injection zone.
- Ground Water Delineation Program. In 1988, the Florida Legislature directed the Department to implement the Delineated Areas Program for potable water well construction and water testing standards in areas of known ground water contamination under Chapter 62-524, F.A.C. This action was taken to protect public health and ground water resources, and to promote the cost-effective remediation of contaminated potable water supplies. The rule provides guidelines for the construction of new drinking water wells in areas of delineated ground water contamination.
- Florida Unique Well Identifier Program. This program's goal is to simplify water well identification and the exchange of information between state agencies concerned with well construction data, well location, and ground water quality. The program involves tagging wells with a unique alphanumeric code called the FLUWID Well ID (Example: ABC1234).
- Source Water Assessment and Protection Program. In 1996 the federal Safe Drinking Water Act was amended to include the Source Water Assessment and Protection Program (SWAPP). SWAPP required each state to assess all public water systems and identify potential sources of contamination that might affect the source waters supplying those systems. Florida's Source Water Assessment approach was approved by the EPA Region 4 on April 1, 2000. The Florida assessment is geographic information system (GIS) based and is designed to be repeated every five years. Assessment results are reported to the public water systems, and summary reports are posted at the <u>SWAPP website</u>.
- Wellhead Protection Program. The Department implements the wellhead rule to provide the most stringent protection to ground water close to potable water wells.

— Water Well Contractors Information and Violations Clearinghouse. The statewide Water Well Contractor Violation Clearinghouse (WWCVC) was established by the Department in conjunction with the WMDs, as required by Section 373.335, F.S. This database is designed to allow the WMDs to easily access information on all Florida licensed water well contractors.

In addition, nonregulatory ground water protection activities associated with the watershed restoration program include ground water and spring monitoring and assessments, the development of ground water-surface water interaction assessment tools, the management of research and monitoring projects, the facilitation of agricultural BMPs, and participation in evaluations of new pesticides that have potential ground water impacts.

#### Water Management Districts

With respect to the protection and management of ground water, Florida's five WMDs are responsible for the following:

- Regulating the consumptive uses of groundwater
- Regulating the construction, repair, or abandonment of water wells
- Regulating ground water contamination from contaminants such as chlorides induced through overuse of the resource (*i.e.*, salinity contamination from consumptive use in coastal areas or where deeper ground water is saline).
- Regulating the ground water impacts of agricultural and other land use activities under the Warren S. Henderson Wetlands Protection Act of 1984.
- Exercising regulatory control over the construction of injection wells through working agreements with the Department.

#### Local Governments

The Florida Local Government Comprehensive Planning and Land Development Regulation Act<sup>9</sup> directs local governments to develop specific and detailed provisions to

<sup>9</sup> Chapter 163, F.S.

protect drinking water wellfields.<sup>10</sup> Consequently, many local governments have adopted ordinances and regulations to minimize ground water contamination and protect aquifers in their communities. Three important types of programs that help to protect ground water are approved local pollution control programs, county water resource management programs, and aquifer or wellhead protection programs. Local requirements usually apply in addition to state and federal regulations. Because only local governments regulate land uses, local ground water requirements have become increasingly important.

#### Ground Water Quality Standards and Criteria

Because of the relationship between ground water and drinking water, Florida's ground water standards are set as the primary and secondary drinking water standards.<sup>11</sup> There are five classifications of ground water, arranged in order of the degree of protection required, with Class G-I and Class F-I ground water having generally the most stringent water quality criteria and G-IV the least, under Rule 62-520.410, F.A.C. **Table 3** lists the classes.

<sup>&</sup>lt;sup>10</sup> Paragraph 163.3202(2)(c), F.S. The statute provides that when "an activity of a farm operation takes place within a wellfield protection area as defined in any wellfield protection ordinance adopted by a county, and the implemented best management practice, regulation, or interim measure does not specifically address wellfield protection, a county may regulate that activity pursuant to such ordinance." Section 163.3162(4)(a), F.S.

<sup>&</sup>lt;sup>11</sup> For standards, see Section 62-520, F.A.C.

Classification	
	Potable water use, ground water in a single source aquifer described in Rule 62-
	520.460, F.A.C., with a total dissolved solids content of less than 3,000 milligrams per
	liter (mg/L) and was specifically reclassified as Class F-I by the commission.
	Potable water use, ground water in a single source aquifer that has a total dissolved
	solids content of less than 3,000 mg/L and was specifically reclassified by the
	commission.
	Potable water use, ground water in aquifers with a total dissolved solids content of
	less than 10,000 mg/L, unless otherwise classified by the commission.
	Nonpotable water use, ground water in unconfined aquifers with a total dissolved
	solids content of 10,000 mg/L or greater; or with a total dissolved solids content of
	3,000 to 10,000 mg/L and either has been reclassified by the commission as having no
	reasonable potential as a future source of drinking water, or has been designated by
	the Department as an exempted aquifer under Subsection 62-528.300(3), F.A.C.
	Nonpotable water use, ground water in confined aquifers with a total dissolved solids
	content of 10,000 mg/L or greater.

#### TABLE 3. GROUND WATER CLASSIFICATIONS

#### Installation Discharges to Ground Water: Permitting

Unless exempt, "no installation shall directly or indirectly discharge into ground water any contaminant that causes a violation of the water quality standards or minimum criteria for the receiving ground water," except within a zone of discharge established by a permit.<sup>12</sup> A zone of discharge is a "volume underlying or surrounding the site and extending to the base of a specifically designated aquifer or aquifers, within which an opportunity for the treatment, mixture or dispersion of wastes into receiving ground water is afforded."<sup>13</sup> Compliance with the primary and secondary drinking water standards is imposed at the edge of the zone of discharge, and monitoring is required to confirm that compliance with ground water standards is maintained. However, no zone of discharge is allowed for discharges directed into wells or sinkholes, except for projects designed to recharge aquifers with surface water of comparable quality, or projects designed to transfer water across or between aquifers of comparable quality for the purpose of storage or conservation.

Whenever possible, the Department incorporates ground water discharge considerations into appropriate Department permits and does not routinely require a separate permit for ground water discharges. The exception to this practice for ground water discharges is the separate permitting required for underground injection projects.<sup>14</sup>

The UIC Program is committed to protecting Florida's USDW while maintaining the lawful option of disposal of appropriately treated fluids via underground injection wells.

<sup>&</sup>lt;sup>12</sup> Rule 62-520.310, F.A.C.

<sup>&</sup>lt;sup>13</sup> Subsection 62-520.200(27), F.A.C.

<sup>&</sup>lt;sup>14</sup> Rules and permitting process for UIC are found in Chapter 62-528, F.A.C.

Underground sources of drinking water are those aquifers that contains a total dissolved solids concentration of less than 10,000 mg/L. The UIC Program also is dedicated to preventing degradation of the quality of other aquifers adjacent to the injection zone. Subsurface injection, the practice of placing fluids in a permeable underground aquifer by gravity flow or under pressure through an injection well, is one of a variety of wastewater disposal or reuse methods used in Florida.

#### **Ground Water Monitoring**

Ground water monitoring has been and continues to be conducted through multiple monitoring programs in the Department. Each of those is described below. More information on the <u>Status Monitoring Network</u> is available online.

# TABLE 4. SUMMARY OF GROUND WATER MONITORING PROGRAMS AND DATA SOURCES:PROGRAMS THAT INCLUDE POTABLE GROUND WATER SAMPLING: DEPARTMENT-<br/>MAINTAINED MONITORING NETWORKS15

Ongoing	Under Chapter 62-550, F.A.C., all public water systems are required to monitor and report water quality at regular intervals within their compliance cycle. Ground water is the primary source of potable water in the state.
Ongoing	This consists of private well data collected in investigations of potential ground water contamination, maintained in a Department WSRP database. The parameter list is variable, depending on the contaminants of concern.
Ongoing	Under Chapter 62-522, F.A.C., facilities discharging to ground water are required to implement a ground water monitoring plan and report those results to the Department.

# TABLE 5. SUMMARY OF GROUND WATER MONITORING PROGRAMS AND DATA SOURCES:DEPARTMENT-MAINTAINED MONITORING NETWORKS<sup>16</sup>

1999–2003 2004-08	The statewide rotating basin, probabilistic sampling network was based on sampling 60 wells from several basins per year. The 1999– 2003 cycle (Cycle 1) completed a statewide survey in four years. During 2004–08, the state adopted the TMDL 29-basin design (Cycle 2), completing the statewide survey in five years. These sample locations were randomly selected from a list frame of wells, with

<sup>15</sup> *Id.* at 158.

<sup>16</sup> Id. at 157.

Monitoring		
		samples collected from 30 unconfined and 30 confined aquifers in each five to six reporting units.
	2009– ongoing	This statewide probabilistic sampling network samples 240 wells annually. Sample locations are randomly selected from a list frame of wells, with samples collected from 20 unconfined and 20 confined aquifers in each of six reporting units. The data used to characterize water quality on a statewide scale, and the parameters monitored, correspond with those targeted in surface water evaluations. More information on the network is found here <u>https://floridadep.gov/dear/watershed-monitoring- section/content/status-monitoring-network</u>
	1985-99	A statewide network of 1,600 water wells and monitoring wells used to spatially monitor general <i>background</i> water quality of local aquifers (surficial, intermediate, and Floridan). On average, each well was sampled once every three years for an extensive list of analytes. TV network wells are sampled monthly to quarterly.
	1999- ongoing	The current network consists of 26 unconfined aquifer wells, 23 confined aquifer wells and two spring vents statewide. It is designed to help correlate Status Network results with seasonal hydrologic variations, and estimate the temporal variance of analytes. All stations are sampled for field measurements and water quality quarterly, in addition field measurements are taken from the unconfined wells monthly. Site locations and more information is found here <u>https://floridadep.gov/dear/watershed-monitoring- section/content/trend-network#Ground%20Water</u>
	1989-99	The network monitored the effects of land uses on ground water quality in 23 selected areas of the state. Individual VISAs consisted of approximately 20 wells sampled three times over an 11-year period. Sampling was carried out for a targeted list of analytes.
	2001-10	Fifty-eight samples were collected quarterly from 23 first-magnitude and nine second-magnitude spring clusters. The basic analyte list is identical to that used for the Status Network.

#### Monitoring Permitted Systems

Generally, all installations (new and existing) must have approved ground water monitoring plans prepared, signed, and sealed by a licensed professional.<sup>17</sup> Installations are required to "provide the Department with a plan containing findings and recommendations for ground water monitoring derived from site-specific information."<sup>18</sup> The plan is required to "evaluate facility operations, discharges, actual and potential environmental risk, and provide a design that ensures compliance with

<sup>17</sup> Rule 62-520.600, F.A.C.

<sup>&</sup>lt;sup>18</sup> Subsection 62-520.600(3), F.A.C.

applicable program-specific rules and water quality criteria depending on where the discharge will take place."<sup>19</sup> The plan is to be approved only if "it will provide the data needed to evaluate an installation's compliance with the ground water requirements."<sup>20</sup> The location of monitoring wells is critical to successfully monitoring the potential migration of ground water contaminants. Installations must have a background well located upgradient and as close as possible to the site without being affected by the site's discharge, one intermediate well downgradient from the site and within the zone of discharge, and one compliance well downgradient from the site and at the edge of the zone of discharge.<sup>21</sup> Other wells may also be required based on the "complexity of the hydrogeology of the site, the magnitude and direction of the plume, or the likelihood of threat to the public health...."<sup>22</sup>

#### **Florida Springs**

Florida springs attract visitors year-round with their unique beauty. They have provided immeasurable natural, recreational, and economic benefits for residents and visitors for more than a century. Florida has more first-magnitude springs (meaning they discharge *at least* 64.6 million gallons per day or 100 cubic feet per second [cfs]) than any other state or any other nation in the world Flowing at over 766 cfs, Silver Springs is the largest first-magnitude spring in Florida.

There are two general types of springs in Florida: seeps (water table springs) and karst springs (artesian springs). For seeps, ground water percolates downward through permeable sediments until it reaches a less permeable or impermeable formation, forcing the water to move laterally. When the water reaches the surface in a lower-lying area, it forms a seep. More common to Florida are karst springs, which form when ground water discharges to the surface through a karst opening.<sup>23</sup> For more information on Springs including a map of Springs locations, <u>click here</u>.

#### GENERAL REQUIREMENTS FOR GROUND WATER MONITORING PLANS

- (a) Describe the physical and hydrogeologic characteristics of the facility and surrounding area including the following:
  - 1. Direction and rate of ground water flow and ambient ground water characteristics.

<sup>&</sup>lt;sup>19</sup> Subsection 62-520.600(3), F.A.C. Additionally, the rule provides that the "design shall be such that the permittee can detect and monitor adverse impact upon ground water and upon surface waters affected by ground water by facility activities. Design of a ground water monitoring plan is variable and dependant on the complexity of the site hydrogeology, type of facility, and method and characteristics of the discharge." *Id.* 

<sup>&</sup>lt;sup>20</sup> Subsection 62-520.600(4), F.A.C.

<sup>&</sup>lt;sup>21</sup> Subsection 62-520.600(6), F.A.C.

<sup>&</sup>lt;sup>22</sup> Subsection 62-520.600(6), F.A.C.

<sup>&</sup>lt;sup>23</sup> Florida Geological Society, <u>Springs of Florida</u>, Bulletin 66, p. 8. The vast majority of Florida's more than 700 identified springs and all of the first-magnitude springs are karst springs.

- 2. Primary and secondary porosity, and horizontal and vertical permeability for the receiving aquifer(s).
- 3. The depth to, and lithology of, the first confining bed(s).
- 4. Vertical permeability, thickness, competence, and extent of any confining beds.
- 5. Topography, soil information, and surface water drainage systems surrounding the site.
- (b) Show the locations of the proposed monitoring wells labeled as background, intermediate, or compliance well.
- (c) Provide construction and development details of the monitoring wells.
- (d) Provide a water sampling and chemical analysis protocol.
- (e) Provide a water sampling schedule.
- (f) Demonstrate the quality of the receiving ground water prior to discharge.
- (g) Indicate how to determine natural background (where available) or background quality of the ground water in the vicinity of the site and any deviations in the quality of the receiving ground water in the downgradient monitoring wells.
- (h) Show the locations of all surface waters and their classifications, including springs within a one mile radius of the site, and on-site sinkholes with depths exceeding the seasonal high water table or that are perched.
- (i) Identify the location and use of all wells within 1,000 feet of the site.

#### Land Acquisition for Springs Protection

Over the past several decades, Florida has acquired land surrounding springs, primarily first-magnitude springs, in an effort to protect them. To date, 630,230 acres have been acquired around springs with that intention through the Florida Forever Program.<sup>24</sup> Funding provided by the Legislature for Springs Restoration can also protect these waterbodies through fee simple acquisitions and easements.

<sup>&</sup>lt;sup>24</sup> See the <u>Florida Forever website</u> (last accessed October 11, 2012). The total amount of federal and state conservation lands owned in fee simple is 9.4 million acres, more than half of which is owned by the state. Additionally, the state has acquired easements or other conservation protections on an additional 0.6 million acres.

#### An Evaluation of Florida Springs

Nitrate-nitrogen levels have dramatically risen in many of Florida's springs in the past 20 years due to human activities in springsheds and has become an important focus of state agencies. Springsheds are the land areas contributing the rainfall and surface flows that percolate to ground water and discharge at springs.

According to the Florida Natural Areas Inventory (FNAI), "Factors affecting quality and quantity of spring water include the distribution of karst features within a springshed, thickness of confining units, soil characteristics, topography, potentiometric surfaces, as well as others."<sup>25</sup> A large part of identifying contaminants to springs is to properly delineate a springshed. Springsheds are made up of the ground water basin and the surface water basin. "Delineation of ground- and surface-water portions of springsheds, identification of major swallets that receive storm water, and identification of land uses that may lead to contributions of nutrients or other constituents into the ground-water system are important steps in protecting Florida springs."<sup>26</sup>

Other concerns in springs include increased salinity (saltwater intrusion and encroachment) and decreased flows, which in some areas can be related to ground water withdrawals from wells.

#### **Restoring Florida Springs**

The Department and its partners, FDACS, and the four WMDs with springs (Suwannee, St. Johns, Southwest, and Northwest) are focused on actions in their jurisdictions to address spring water quality and flow-related issues. In addition, many local governments and citizens are doing their part to help restore the springs in their areas.

To assess nutrient contributions from sources on the surface, the Department uses the Nitrogen Source Inventory Loading Tool (NSILT). The results of these assessments are used to develop actions and activities to address pollutants from these sources. Additionally, statewide initiatives to remove or abate NPS pollution, such as fertilizers from yards,<sup>27</sup> agricultural activities,<sup>28</sup> and septic-related pollution,<sup>29</sup> are a primary focus of springs restoration and protection.

<sup>&</sup>lt;sup>25</sup> <u>Florida Natural Areas Inventory</u> (last accessed October 11, 2012).

<sup>&</sup>lt;sup>26</sup> Id. at 23.

<sup>&</sup>lt;sup>27</sup> See the Florida-Friendly Landscaping section of this update.

<sup>&</sup>lt;sup>28</sup> See the Agricultural section of this update.

<sup>&</sup>lt;sup>29</sup> See the OSTDS section of this update.

Florida has prioritized Springs Restoration water quality and water quantity projects as well as fee simple and easement acquisition with state funding. Since 2013, the Florida Legislature has appropriated approximately \$50 million each state fiscal year to address springs issues. Funding priorities include advanced agriculture practices and projects, septic upgrade incentives (to include nitrogen removal capabilities), wastewater collection and treatment, and land and easement acquisition.

The Department works with the Florida Water Management Districts to select projects (221 projects selected for funding as of this update) that are evaluated using the following selection criteria: Capital improvement project or land acquisition; Improved water quantity or water quantity, with emphasis on amount of benefit provided; Addresses an impairment; In a Basin Management Action Plan; Benefits a Minimum Flow and Level (MFL); Project readiness and time to complete; Cost and cost effectiveness; Local contributions and local commitment; and if it is a Multi-year project.

Springs Restoration Project Benefits as of this Update:

- Cumulative Prior Nitrogen Reduction: > 11,490,000 lbs.
- Anticipated Nitrogen Reduction: 57,382 lbs.
- Cumulative Prior Water Savings: >348 Millions of Gallons per Day (MGD)
- Anticipated Water Quantity Made Available: 4.54 MGD
- Cumulative Prior Land Acquisition: 10,127 Acres
- Anticipated Land Acquisition: 3,664 Acres

#### **Partners**

The Department works with many partners to protect and restore Florida's ground water and springs. These partners include the WMDs, FDACS, local governments, universities, and third-party interest groups.

# AGRICULTURAL NPS MANAGEMENT



Page 66 of 109, Florida Nonpoint Source Program Update – October 2021

## 6. AGRICULTURAL NPS MANAGEMENT PROGRAMS

Identifying water quality improvements in the agricultural industry in Florida is a priority. The Department works with FDACS as well as universities in the state to identify, develop, and update BMPs for various agricultural activities to reduce NPS nutrient pollution. These practices not only reduce agricultural runoff and nutrients into waterways but also are designed to save farmers money. In addition, the Department is coordinating with the USDA–NRCS for the NWQI. While these activities are a priority to the Department, Florida has a mature agriculture program such that the Department does not focus its 319(h) efforts on this sector.

In 2017, Florida had 47,000 commercial farms and ranches, covering a total of 9.45 million acres. Florida ranked first in the U.S. in value of production of cucumbers, grapefruit, oranges, squash, sugarcane, fresh market snap beans, and fresh market tomatoes with cash receipts of \$2.37 billion. The state ranked second in value of production of bell peppers, strawberries, watermelons, fresh market cabbage and fresh market sweet corn with cash receipts of \$879 million. Florida also ranked fourth nationally in the value of production of peanuts with cash receipts of \$154 million.

There is no projected reduction of the agriculture business in Florida, and as a result the state must prepare to address the issues that arise in conjunction with it. According to the EPA,<sup>30</sup> improperly managed lands and activities can cause NPS pollution. Agriculture is one of the main industries in Florida and as such is a high priority for implementing water quality and water quantity restoration efforts so that the industry can continue to thrive while being protective of the environment.

Florida takes a functional approach to address the issue of NPS pollutants contributed by agriculture, including regulation, regulatory incentives, technical and financial assistance, public education, and compliance monitoring. The current agricultural NPS Management Program involves a partnership between the Department, FDACS, the five WMDs, SWCD, USDA–NRCS, FSA, UF–IFAS, Cooperative Extension Service (CES), and agricultural industry associations. Many of these partners have their own mature agricultural programs and funding sources such that the Department does not focus its 319(h) program in this area.

Because Florida's agriculture is highly diverse, the state has employed varied tools to minimize the impact of agricultural production as a nonpoint source of pollution. Because agriculture is so important to Florida's economy and regional food supplies, it is essential that the state's agricultural NPS management program continue to evolve by seeking more effective and affordable means to reduce the NPS impacts associated with agricultural production, while maintaining a viable and cooperative agricultural

<sup>&</sup>lt;sup>30</sup> EPA Agriculture website.

industry. NPS pollutants from agriculture include nutrients from fertilizer and animal waste, pesticides, and other pollutants that have the potential to impact water resources. The focus on the Department's NPS efforts in agricultural industry is nutrient pollution.

The goal of reducing NPS pollution from agricultural activities is attained through a number of means, as follows:

- Incentive-based measures.
- Interagency partnerships.
- Education.
- Regulation.

#### History of the Florida Agricultural NPS Management Program

The foundation for Florida's agricultural NPS Management Program was developed in the mid-1970s as part of the state's Section 208 areawide Water Quality Management Planning efforts. The "Agricultural NPS Element" was the first part of the State Water Quality Management Plan to be completed and submitted to the EPA for approval. In conformance with EPA recommendations at the time, this plan established a nonregulatory program to manage agricultural nonpoint sources. A regulatory backstop was established with the adoption of the State Stormwater Rule, Chapter 17-25 (later 62-25), F.A.C., in October 1981.

In 1984, the Florida Legislature adopted the Warren S. Henderson Wetlands Protection Act, greatly increasing wetlands protection, creating Section 403.927, F.S., entitled "Use of Water in Farming and Forestry Activities." This section authorized the WMDs to regulate the construction and operation of agricultural water management systems while limiting the role of the Department's predecessor, the Florida Department of Environmental Regulation, in ensuring that the discharge from these systems meets water quality standards. Accordingly, the WMDs began to assume a larger role in managing agricultural NPS pollution.

#### Today's Agricultural NPS Management Program

Today, the state's agricultural NPS management program uses a variety of tools to minimize adverse water quality impacts from agricultural activities, including regulation, regulatory alternatives, incentives, technical and financial assistance, and compliance monitoring. The program depends on a cooperative partnership that involves state, regional, local, and federal programs and organizations, as well as agricultural producer associations and commodity groups. The USDA/NRCS, in conjunction with the state's some SWCDs established under state law, provides conservation planning and implements farm bill programs that contribute to NPS management objectives. "The 2018 Farm Bill provides for additional incentive-based conservation programs and increased funding of farm conservation programs through the USDA/NRCS. Many counties are turning to their county extension programs and to their soil and water conservation partners to help develop both urban and agricultural programs to address these state issues at the local level on both public and private lands."<sup>31</sup>

Florida's current programs form a comprehensive system of incentive and regulatory programs to identify and address NPS pollution from agriculture. The primary emphasis is on the development and implementation of BMPs, or other measures that provide reasonable assurance of meeting water quality standards. Appropriate BMPs are strongly encouraged through technical and financial assistance and the opportunity for a streamlined regulatory process. FDACS Office of Agricultural Water Policy (OAWP) "also provides additional incentive based conservation programs and funding of farm conservation programs through implementation of best management practices that promote water quality improvements and water conservation through practices such as increasing irrigation efficiencies."<sup>32</sup>

To assist in the continuing evolution of the state's agricultural NPS management program, Florida relies on effective coordinating mechanisms to help resolve important agricultural and water-related issues. These mechanisms, including technical assistance, advisory groups, and educational efforts, are intended to establish and maintain a dialogue among public agencies, educational and research communities, and agricultural producers in order to better coordinate goals, strategies, and activities.

OAWP is one such mechanism; its staff coordinate with agricultural producer associations, state agencies, WMDs, state universities, and federal agencies. OAWP serves as a focal point to share information and ideas regarding water quality, water quantity, and water resource protection issues related to agriculture.

Another excellent coordination mechanism is the <u>USDA-NRCS State Technical</u> <u>Committee</u>, made up of representatives from federal and state agricultural and natural resource-related agencies, agricultural associations, environmental groups, and other interested parties. The Department, as lead agency for the state's NPS Management Program and the water quality agency, has two members on the technical committee. The committee normally meets several times a year and provides direct input to NRCS programs such as the Conservation Reserve Program, Environmental Quality Incentives

<sup>&</sup>lt;sup>31</sup> FDACS, 2011, *Florida Soil and Water Conservation Districts supervisor handbook*.

<sup>&</sup>lt;sup>32</sup> Id.

Program (EQIP), Wildlife Habitat Incentives Program, Wetlands Reserve Program, and Forestry Incentives Program.

#### Agricultural Incentive/Technical Assistance Activities

The Department's staff coordinates with FDACS staff to review agricultural BMPs and to develop and update BMP manuals for all commodity groups. Department staff are also responsible for conducting research of the literature and determining an initial verification of efficiency of BMPs before FDACS commences rulemaking. They also work with FDACS to coordinate the Green Industry BMP training program, FDACS training and certification requirements for fertilizer applicators, and equine BMP manuals for homeowners and hobbyists.

The Department's NPS Management Program and Division of Environmental Restoration and Assistance works with the USDA/NRCS, FDACS, and other interested partners to implement the NWQI. The initiative utilizes a portion of the EQIP funding to implement agricultural BMPs in priority watersheds. The projects are geared toward improving water quality and reducing impairments. The Department coordinates with the other agencies to identify priority watersheds and implement monitoring to assess water quality improvements resulting from the use of BMPs.

Because the Department's partners have mature agricultural programs with independent funding sources, the Department will provide a minimal amount of 319(h) funding to agricultural projects for FY 2021 through FY 2025. The Department remains committed to assisting its partners in identifying opportunities for NPS pollution reductions from the agricultural industry.

#### **Agricultural BMPs**

The Department, the WMDs, and FDACS have developed BMP manuals that help the agricultural community select, build, and maintain BMPs to minimize NPS pollution from farming activities. Most of these BMPs, as well as others commonly used on agricultural operations in Florida, have been developed through time, experience, and testing of their effectiveness. The adopted BMP manuals address the unique nature of Florida's geology and hydrology. The BMP manuals include commodity-specific sections on practices to implement in karstic areas (springs areas, around sinkholes and other karst features) and in areas where surface water features could potentially be impacted. If site-specific conditions exist that are not addressed in the BMP manual, the agricultural producer can work directly with FDACS to develop a unique solution.

The FDACS BMP program is regulatory and incentive based. Within adopted BMAP areas, agricultural producers have the choice to enroll in the program and implement BMPs or conduct water quality monitoring prescribed by the Department. If an

agricultural producer does not implement BMPs within a BMAP, they are referred to the Department for water quality monitoring or enforcement. Producers outside an adopted BMAP area receive a presumption of compliance with state water quality standards if they enroll in the program an implement appropriate BMPs.

The <u>BMP manuals</u> are available online. Agricultural BMPs have been adopted for the following:

- Citrus groves.
- Vegetable and agronomic crops.
- Nurseries.
- Cow/calf operations.
- Equine operations.
- Sod farms.
- Specialty fruit and nut operations.
- Conservation plans for specified operations.
- Dairy operations
- Poultry operations

#### FDACS' Role in Agricultural BMPs

#### Fertilizer BMPs

With the creation of Section 576.045, F.S., in 1994, the Florida Legislature found that "nitrogen and phosphorus residues have been found in ground water, surface water, and drinking water in various areas throughout the state at levels in excess of established water quality standards" and that "some fertilization-management practices could be a source of such contamination." The statute authorizes FDACS to adopt rules to reduce the amount of nitrogen entering ground water as a result of the commercial application of fertilizers containing nitrogen. This goal is to be accomplished through developing cost-effective, research-based BMPs that, when placed into practice, will prevent nitrate levels in ground water from exceeding nitrate ground water standards.

Additionally, programs to educate farmers about BMPs and their environmental and production benefits are conducted to help gain acceptance of the BMPs by the agricultural industry. While the use of the BMPs is not mandatory in areas outside adopted BMAPs, landowners who implement BMPs receive a presumption of compliance with state water quality standards.

#### Office of Agricultural Water Policy

FDACS implements several technical assistance programs that help to minimize NPS pollution from agricultural activities. While several FDACS divisions administer these programs, OAWP facilitates communication among federal, state, and local agencies and the agricultural industry on water quantity and water quality issues involving agriculture.

The OAWP is actively involved in the development of BMPs, addressing both water quality and water conservation on a site-specific, regional, and watershed basis. As a significant part of this effort, the office is directly involved with statewide programs to implement the federal CWA's TMDL requirements for agriculture. The OAWP works cooperatively with agricultural producers and industry groups, the Department, the university system, the WMDs, and other interested parties to develop and implement BMP programs that are economically and technically feasible.

### OAWP'S ROLE IN AGRICULTURAL BMPS

#### **Description of Agricultural BMPs**

— Agricultural BMPs are practices or combination of practices determined by the coordinating agencies, based on research, field-testing, and expert review, to be the most effective and practicable on-location means, including economic and technological considerations, for improving water quality in agricultural and urban discharges. Best management practices for agricultural discharges shall reflect a balance between water quality improvements and agricultural productivity. FDACS develops and adopts BMPs by rule for different types of agricultural operations. The BMPs are outlined in specific manuals, available online.

### **Purpose of Agricultural BMPs**

- Florida law requires farmers to reduce their impacts to water quality through the implementation of BMPs adopted by FDACS.
- The Department is developing TMDLs, which are target levels for specific pollutants in impaired waterbodies, and will develop BMAPs for many of these TMDLs. Agricultural BMPs or water quality monitoring are required by law in areas of the state where the Department develops a BMAP that includes agriculture.
- Agricultural BMPs or water quality monitoring are also required by law in the Northern Everglades and Estuaries Protection Area.

### Implementation of Agricultural BMPs

- In areas where Department BMAPs include agriculture, producers must implement BMPs or conduct water quality monitoring prescribed by the Department.
- If an agricultural producer within a BMAP does not implement BMPs, they are referred to the Department for water quality monitoring or enforcement.
- Producers outside BMAP areas that enroll and implement BMPs receive presumption of compliance with state water quality standards.
- In some areas of the state, farmers develop site-specific conservation plans that contain appropriate BMPs and that are acknowledged as offering equivalent water quality protection
- Enrollment in FDACS BMP Programs is continuous. FDACS has a long-term commitment to enlisting and providing assistance to farmers to implement BMPs.

### Involvement in Agricultural BMPs

- OAWP work directly with farmers and agricultural representatives to assist them in understanding and implementing BMPs.
- OAWP also contracts with entities such as UF/IFAS, the WMDs, SWCDs, Resource Conservation and Development Councils, and private sector entities to provide cost-share, educational, and technical assistance.
- OAWP has an "Implementation Verification" program, to follow up with farmers statewide to ensure BMPs are being implemented appropriately.
- OAWP also works with the Department, UF–IFAS, the WMDs, and others to evaluate site specific effectiveness of BMPs using research and demonstration projects.

### The Conservation Partnership

Florida's agricultural producers have access to a long-standing voluntary resource conservation program. Florida's SWCDs and the USDA–NRCS cooperate in the delivery of federal farm programs under the Farm Bill, and assist private landowners and agricultural producers in conservation and resource management. Farm Bill programs

related to water quality include EQIP, Conservation Reserve Program (CRP), Conservation Reserve Enhancement Program (CREP), and others. These programs provide technical assistance, cost-share, and incentive payments to landowners to implement BMPs and other measures to protect water quality.

The SWCDs also contribute to NPS management programs through 319(h) projects, local agreements and services (*e.g.*, land acquisition and management programs), irrigation efficiency services (*e.g.*, mobile irrigation laboratories), equipment rental and demonstration (*e.g.*, no-till drill), and educational programs. In addition, the SWCDs cooperate with others to provide a forum for local youth education projects designed to inform and educate schoolchildren about agriculture and environmental quality (Envirothon, land judging, Ag-in-the-Classroom), including the benefits of NPS management.

To date, partnership efforts have focused on the development of research-based BMPs (animal waste, fertilizer rates), the establishment of a locally-led consensus planning process for resource issues (Suwannee River Basin stakeholders), the improvement of agricultural irrigation management (mobile irrigation laboratories), the improvement of practices for pesticide mixing and loading (Chemical Mixing Centers [CMCs]), and providing funding for priority areas through the Farm Bill Program. The partnership is working to improve the linkage between conservation programs and the state's TMDL Program, and to develop better delivery systems for nonregulatory approaches at the local level. As part of an overall state strategy, these efforts will contribute to the success of nonregulatory approaches for agricultural NPS management.

# **Agricultural Regulatory Programs**

When describing the regulation of agriculture and the degree of exemption available under state law, one must consider the importance of an underlying requirement related to water quality standards. Although Florida law prescribes exemptions from regulation for certain agricultural practices, producers must nonetheless comply with water quality standards.

# Regulation and Agricultural Exemptions

State law provides an exemption that allows a person engaged in the business of agriculture, silviculture, floriculture, or horticulture to "to alter the topography of any tract of land for purposes consistent with the practice of such occupation. However, such alteration may not be for the sole or predominant purpose of impeding or diverting surface waters." <sup>33</sup>

<sup>&</sup>lt;sup>33</sup> Subsection 373.406(2), F.S.

Where a strict regulatory approach is applied to agriculture, producers are required to demonstrate a performance standard for water quality compliance through permitting and monitoring. However, regulatory programs often substitute alternatives to this strict regulatory approach, through the use of BMPs, notice general permits, and rule exemptions. As applied, exemptions take on a similar meaning – a presumptive tool used as a regulatory alternative because it is understood that they protect water quality adequately when used as normal agronomic practices below certain thresholds. Exemptions do not relieve agriculture from the requirement of meeting standards.

As described previously, the Water Resources Act<sup>34</sup> and the Florida Air and Water Pollution Control Act<sup>35</sup> provide the basic authorities, directives, and policies for statewide water management, pollution control, and environmental protection. These are augmented by the Department's Water Resource Implementation Rule,<sup>36</sup> the Florida Water Plan, and District Water Management Plans, which provide guidance for consistent statewide implementation of water-related programs. The agencies with primary responsibilities for protecting water quality and implementing point and NPS management programs are the Department and the WMDs. In addition, FDACS regulates certain agricultural activities. These regulatory programs, by themselves or through cooperative arrangements with other agencies, contribute to NPS water quality objectives.

To facilitate the division of responsibilities between state agencies regarding discharges to waters of the state and the management of point and nonpoint sources of pollution, agricultural activities are divided into the following regulatory categories:

- **1.** Field activities strictly associated with the production of crops or livestock.
- **2.** Nonfield activities associated with the packaging and processing of agricultural products.
- **3.** Field activities associated with the disposal of wastewater generated through the packaging and processing of agricultural products or the disposal of manure from CAFOs.
- **4.** Aquaculture activities.

With some exceptions, the WMDs regulate surface water discharges from agricultural activities defined in number 1 above. Discharges defined in numbers 2 or 3 are primarily regulated by the Department. Certain activities related to freshwater and saltwater

<sup>34</sup> Chapter 373, F.S.

<sup>&</sup>lt;sup>35</sup> Chapter 403, F.S.

<sup>&</sup>lt;sup>36</sup> Chapter 62-40, F.A.C.

aquaculture activity that had been split between the WMDs and the Department now fall under the jurisdiction of FDACS.

Although regulatory programs are administered by agencies according to requirements set in state law, the agencies are provided certain flexibility to develop and apply alternatives to formal regulatory processes where different approaches are effective in achieving the underlying objectives and where desired results may be obtained at reduced costs to the regulated community and/or to the agencies. These regulatory variants and alternatives are also described below.

# Department's Regulation of Agriculture

As noted previously, the Department's regulation of agriculture is largely limited to the permitting of CAFOs and activities associated with the disposal of wastewater generated through the packaging and processing of agricultural products.

Wastewater discharges to surface waters generally are regulated under CWA authority under the NPDES permitting process. The EPA has authorized the Department to administer the NPDES Program in Florida. The management of animal waste from animal feeding operations (AFOs) has become a priority in Florida and throughout the country. AFOs are facilities with large numbers of animals in a confined area that have the potential to contribute nitrogen and phosphorus to the state's waters. Nutrients are the contaminants typically associated with AFOs. The Department has developed wastewater rules for AFOs and provides technical assistance to the livestock industry. AFOs regulated under the Department's industrial wastewater program include dairies, poultry, and horse and swine operations. CAFOs are regulated under the NPDES Program. FDACS regulates all aquaculture operations, however, facilities with certain production and discharge rates also require an NPDES permit from DEP, as provided in Chapter 597, F.S. and FDACS's Aquaculture BMPs, adopted in rule 5L-3.004, Florida Administrative Code.

Under state NPDES regulations (Chapter 62-670, F.A.C.), permits are required for larger AFOs (>1,000 animal units) that discharge to surface waters for storms that exceed the 25-year, 24-hour storm event. Permits are also required for intermediate-sized operations (300 to 999 animal units) that discharge to surface waters through a constructed conveyance or directly to surface waters that pass through the AFO. Smaller facilities are addressed by FDACS BMP manuals.

In addition to surface water discharge prohibitions, permits require monitoring to determine compliance with state ground water regulations. AFOs that are not subject to NPDES permitting requirements may be required to obtain a permit for a discharge to ground water if the discharge threatens to violate ground water quality standards beyond

a ground water zone of discharge that extends laterally 100 feet from the source or to the property boundary, whichever is less.

While the Department's regulation of field activities is very limited, Section 403.927, F.S., authorizes the Department to require a stormwater permit or appropriate permit at the ultimate point of discharge from agricultural water management systems.

# FDACS' Regulation of Agriculture

FDACS implements several regulatory programs that help to minimize NPS pollution from agricultural activities. These include pesticide management and animal and dairy industry management, aquaculture certification, and BMP implementation programs.

### **Pesticide Management**

Because of Florida's vulnerable water resources and the fact that Florida's citizens depend heavily on ground water for drinking purposes, the Division of Agricultural Environmental Services administers a program for pesticide management in Florida under Chapter 417, F.S.

FDACS is empowered by the Legislature to administer a program for the registration of pesticides. The manufacturers of pesticides are required to register a pesticide for sale in the state, and to provide information, where required, in support of a product's use under normal use conditions. The pesticide registration process is performed in consultation with the Department, FDOH, and FWCC, and includes enforcement provisions.

Additionally, the Florida Legislature created the Pesticide Review Council, whose purpose is to "advise the Commissioner of Agriculture regarding the sale, use, and registration of pesticides and to advise government agencies, including the State University System, with respect to those activities related to their responsibilities regarding pesticides."<sup>37</sup> The 11-member council consists of scientific members from: FDACS, the Department, FDOH, FWCC, UF–IFAS, and six additional members appointed by the Governor.<sup>38</sup>

The Council reviews and can recommend "appropriate scientific studies on any registered pesticide when substantive preliminary data indicate that the pesticide could pose an unreasonably adverse effect on the environment or human health"; can conduct

<sup>&</sup>lt;sup>37</sup> Paragraph 487.0615(1)(a), F.S.

<sup>&</sup>lt;sup>38</sup> Paragraph 487.0615(1)(b), F.S. The six additional members must "be a pesticide industry representative, a representative of an environmental group, a hydrologist, a toxicologist, a scientific representative from one of the five water management districts rotated among the five districts, and a grower representative from a list of three persons nominated by the statewide grower associations." *Id.* 

scientific studies; can make recommendations to FDACS "for actions to be taken with respect to the sale or use of a pesticide which the council has reviewed"; can "provide advice or information to appropriate governmental agencies, including the state university system, with respect to those activities related to their responsibilities regarding pesticides"; can "review biological and alternate controls to replace or reduce the use of pesticides"; can "consider the development of appropriate advice or recommendations on a pesticide when substantive preliminary data indicate that the pesticide could pose an unreasonably adverse effect on the environment or human health"; and can assist FDACS "in the review of registered pesticides which are selected for special review based upon potential environmental or human health effects."<sup>39</sup>

The current comprehensive integrated pest management (IPM) program for UF/IFAS was established in 2001 to provide statewide, interdisciplinary and inter-unit coordination and assistance in IPM primarily for UF/IFAS research, Extension and education faculty. Additionally, the program delivers IPM information and support to a wide range of collaborators within Florida and across the U.S. IPM information is delivered primarily via the IPM Florida website (<u>https://ipm.ifas.ufl.edu/</u>) that receives about 225,000 visits per year. The program is led by the UF/IFAS IPM Coordinator who also serves as the Florida contact for the Regional Information Network (RIN) to provide IPM information for EPA pesticide regulatory decisions.

# UF-IFAS IPM PROGRAM ACCOMPLISHMENTS<sup>40</sup>

The <u>UF/IFAS IPM program</u> develops and delivers IPM Extension and education resources and addresses agricultural, community and environmental IPM. IPM applications are described in guides, handbooks and publications in the UF/IFAS Extension Digital Information Source (EDIS). Major projects conducted cooperatively during the past five years include the following: mole cricket biological control, Living IPM Field Laboratory (Live Oak), Doctor of Plant Medicine Program, thrips IPM, IPM for housing and residential environments, Plant Pest and Disease Diagnostic System, IPM for cotton cultivars in North Florida, pollinator plants and pollinator health, IPM for organic tomato production, and Oriental fruit fly modeling and pest risk assessment. Also within this 5-year period, about \$2,600,000 was generated to support a total of 19 projects leading to 18 refereed and 16 non-refereed publications.

Noteworthy resources created in response to the needs of Cooperative Extension clientele include the following:

- Growers IPM Guide for Florida Tomato and Pepper Production
- Pest Mole Crickets and Their Control

<sup>&</sup>lt;sup>39</sup> Subsection 487.0615(2), F.S.

<sup>&</sup>lt;sup>40</sup> UF/IFAS IPM Florida, Celebrating Almost 20 Years! (<u>https://ipm.ifas.ufl.edu/pdfs/IPM\_FL\_20\_years.pdf</u>

- Florida-Friendly Landscaping<sup>™</sup> Guidelines for Community Associations: Considerations for Selecting a Landscape Contractor and Writing an Effective Landscaping Contract.
- Guidelines for Purchasing and Using Commercial Natural Enemies and Biopesticides in North America
- IPM Policy and Treatment Options for University Housing
- IPM Toolbox for Extension Agents and Master Gardeners
- Florida's Major Agricultural Pests CD
- Living with Lovebugs
- Thrips Management in Specific Crops
- Insect and Mite Integrated Pest Management in Florida Cotton

# **Animal Industry and Dairy Programs**

"Florida's livestock inventory includes poultry, beef and dairy cattle, horses, swine, goats, sheep, and millions of companion animals." FDACS' Division of Food Safety administers programs in animal disease management and dairy product inspection.

# **Aquaculture NPS Management Program**

Aquaculture issues and associated NPS pollution is managed almost entirely by FDACS' Division of Aquaculture. The Legislature regulates aquaculture through the Florida Aquaculture Policy Act (Chapter 597, F.S.). The act requires that FDACS, "in consultation with the Department, WMDs, environmental groups, and representatives from the affected farming groups," adopt rules that, among other things, "[s]pecify the requirement of best management practices to be implemented by holders Aquaculture Certificate of Registration" (Subparagraph 597.004(2)(a)1, F.S.).

The Aquaculture BMPs were last updated by rule in November 2016 (Chapter 5L-3, F.A.C.). The statute and rule set out the procedures for aquafarmers to obtain a certificate of registration from FDACS and require that aquafarmers apply the BMPs identified in the rule. The rule includes a penalty schedule for failure to comply with BMPs (Section 597.004, F.S.; Rules 5L-3.001 and 5L-3.003, F.A.C.).

FDACS' Division of Aquaculture performs annual site visits at certified facilities to confirm compliance with the implemented BMPs. These include management practices in areas of construction, non-native/restricted species containment, marine nets and cages, shrimp culture, sturgeon culture, shellfish culture, live rock culture, aquatic plants, including fertilizer application, and health management. More information on the <u>Division of Aquaculture</u> is available online.

# **Agricultural Operations and the Water Management Districts**

Each WMD supports activities that provide either technical or financial assistance, or both, to the agricultural industry. These programs may provide technical services—through the use of district technical staff for preapplication meetings or exemption reviews—or may support cost-share for the construction and demonstration of BMPs. Additionally, the permitting of certain agricultural activities is left to the districts.

The districts generally regulate the discharge of agricultural NPS pollutants through one or more of the following programs: Environmental Resource Permits, Consumptive or Water Use Permits, and/or Works of the District Permits (Chapter 373, F.S.).

# Northwest Florida Water Management District (NWFWMD)

The NWFWMD regulates activities that result in the construction, alteration, repair, or abandonment of impoundments, dams, or works that impound, drain, or divert water, specifically designed for agriculture or forestry purposes, such as farm ponds. Ponds dug in wetlands and those creating impoundments or obstructions to a drainage way require a permit. Agricultural ponds must be sited, sized, and designed to avoid, minimize, and compensate for impacts to the natural resources.

The construction of roads, ditches, culverts, bridges, low water crossings, and other activities involving wetlands that are solely to support forestry activities also require authorizations under this program. The NWFWMD provides support for mobile irrigation lab services, and since 2014 has implemented agricultural BMPs programs such as sod-based crop rotation and Jackson Blue Spring BMP cost-share projects. More information on the <u>NWFWMD's agricultural programs</u> is available online.

### Suwannee River Water Management District (SRWMD)

The SRWMD requires an ERP for the following types of agricultural or silvicultural activities:

- Construction of roads, low-water crossings.
- Culvert installation
- Construction of borrow pits.
- Construction of barns, outbuildings, and sheds.
- Poultry operations.

- Construction of docks, piers, seawalls, boat ramps, bridges, and ponds.
- Alteration to drainage such as ditches, dikes, and dams.
- Repairs, additions, or modifications to the above.
- Dredging and filling in, on, or over a wetland, lake, or stream.

If any of those activities is conducted in a floodway or floodplain of the five major rivers in the district, a Works of the District permit is required. Lastly, the district also requires Water Well Construction Permits and Water Use Permits.

### Suwannee River Partnership (SRP)

In 1997, following the increased awareness of nitrate contamination in ground water, springs, and drinking water wells in the Middle Suwannee River Basin, representatives of public agencies recognized the need to work together with educators, researchers, private stakeholders, and citizens in the basin to focus attention and resources on nutrient problems and acceptable solutions. This group recognized that a new approach is needed to address water quality issues in the Suwannee River Basin, using technical assistance, research, and educational programs in combination with incentives and other nonregulatory tools to address the full scope of nutrient and water quality issues.

The SRP is a group of federal, state, and local agencies; state associations; private businesses; and other organizations that have come together to improve water quality and conserve water in the Suwannee and surrounding watersheds in the SRWMD. The partnership was established to reduce nutrient loading in the Middle Suwannee River Basin by encouraging landowners to use BMPs through voluntary and incentive-based programs. Over the last decade or so, the partnership has expanded to assist agricultural NPS to implement the required BMPs throughout the entire SRWMD.

The SRP provides cost-share opportunities through EQIP, administered by the USDA-NRCS. Priority is given to areas where state or local governments offer financial, technical, or educational assistance, and to areas where agricultural improvements will help meet water quality objectives. More information on <u>SRP cost-share opportunities</u> is available online.

The SRP has prioritized assistance to farmers to enroll in and implement FDACS BMPs; educational workshops, field days, informational materials, and other means of promoting the understanding and implementation of BMPs; and BMP Implementation Verification through site visits to gauge grower participation and evaluate program strengths and weaknesses. A key component of the SRP approach has been to provide

cost-share to agricultural producers to help purchase crop tools they can use to manage fertilizer and irrigation.

The University of Florida leads the effort to test BMPs on farms. More information on the <u>On-Farm Research Program</u> is available online.

# St. Johns River Water Management District (SJRWMD)

The SJRWMD provides both technical and financial assistance for agricultural operations seeking to improve the quality of their discharge. Since 2015, the SJRWMD has provided over \$14 million in funding to agricultural operations throughout the District. These include groves and ranches in the headwaters of the St. Johns River, greenhouses and container nurseries in the Lake Apopka and Ocklawaha River Basins, ferneries in Volusia County, and potato growers in the Lower St. Johns River Basin.

The SJRWMD offers cost-share programs that provide both water conservation benefits and water quality benefits for NPS runoff. The District-wide Agricultural Cost Share Program has funded a variety of projects including tree sensing technology, soil grid sampling, variable rate fertilizer application and fertigation. Because water management is nutrient management, conservation projects such as pump automation, irrigation retrofits and irrigation conversions have also been funded. The District's agricultural cost share programs are described at: https://www.sjrwmd.com/localgovernments/funding/agricultural-cost-share/

The Tri County Agricultural Area (TCAA) Water Management Partnership is a collaborative program with funding provided by the FDEP, FDACS and SJRWMD and technical support from NRCS and UF/IFAS. The purpose is to work with row crop growers in Putnam, Flagler and St. Johns counties to reduce offsite nutrient loading to the St. Johns River. Fertilizer banding equipment and conversions from seepage irrigation to sub-irrigation drain tile, linear overhead or center pivot systems are expected to result in water resource protection above that of the standard BMPs required by the Lower St. Johns River Basin TMDL and BMAP.

Agricultural operations are required to obtain a Consumptive Use Permit (CUP) for agricultural irrigation and other uses that exceed thresholds required for an individual permit. District staff provide assistance in permit and renewal applications as well as water use reporting. The District provides flow meter calibration at no cost to producers in order to accurately report water use. Information can be found at the District's website: https://www.sjrwmd.com/permitting/#about-cups.

Unless exempt or below thresholds, agricultural operations must obtain an ERP to construct or implement a surface water management system. These systems are constructed or implemented to control the flow of water. They include ditches, canals,

dams, ponds, culverts, berms, pumps, dredging, filling, and impervious surfaces that restrict water infiltration, such as buildings, roads, and parking lots. Generally, they do not include a well, well pump, and associated irrigation pipe. See the District's website for further information: <u>https://www.sjrwmd.com/permitting/#about-erps</u>.

As provided for in the statutory exemptions, normal agricultural activities such as clearing upland trees to put in pasture, fences, firebreaks, plowing, brush management, or certain types of access roads (unpaved, at grade) are exempt. This exemption only applies to commercial agriculture.

# Southwest Florida Water Management District (SWFWMD)

The SWFWMD issues three main types of permits, as follows:

- A Water Use Permit allows a user to withdraw a specified amount of water, either from a ground water well or from a surface water source.
   The water can be used for agricultural, industrial, and mining activities; for domestic or commercial uses; or for public drinking supply.
- A Well Construction Permit is required prior to the drilling or construction of a new well, and the repair or plugging of an existing well. Well Construction Permits ensure that wells are constructed by qualified contractors to meet safety, durability, and resource protection standards.
- An ERP must be obtained before beginning any construction activity that would affect wetlands, alter surface water flows, or contribute to stormwater pollution. This permit regulates activities such as the construction of drainage facilities, dredging and filling in wetlands, stormwater containment and treatment, the construction of dams or reservoirs, and other activities affecting wetlands and other surface waters.

The SWFWMD has also implemented a number of technical assistance and regulatory incentive programs to minimize agricultural NPS pollution. The most comprehensive of these is the voluntary **Agricultural Ground and Surface Water Management (AGSWM) Program**, an alternative regulatory process for new and significantly altered agricultural operations.<sup>41</sup> Since the AGSWM Program began in 1991, the district encourages farmers who are planning activities subject to ERP or Water Use Permit regulation to use the AGSWM preapplication review process to help facilitate exemption determination or permit review. Conservation Plans consisting of a compilation of site specific BMPs developed by the USDA-NRCS or FDACS is an integral part of this AGSWM approval

<sup>&</sup>lt;sup>41</sup> For more information, see the discussion under Water Management District Regulatory Programs.

process. Furthermore, agriculturally trained staff members are available to assist farmers with AGSWM procedures. Information on other <u>SWFWMD technical assistance</u> <u>programs, activities, and brochures to reduce agricultural NPS pollution</u> is available online.

### South Florida Water Management District (SFWMD)

Like the other WMDs, the SFWMD regulates agricultural surface water management systems, including stormwater discharges and activities that impact wetlands, and consumptive water use for all land uses in a 16-county area of south Florida. The criteria for issuance of permits are comparable to those of the SRJWMD and SWFWMD.

Additionally, however, the SFWMD requires an Everglades Works of the District Permit<sup>42</sup> for landowners or entities within or discharging to drainage basins in the Everglades Agricultural Area (EAA) or C-139 Basin that ultimately drain to the Everglades. A permit requires a BMP plan and a discharge (water quality and quantity) monitoring plan where applicable. The goal is to achieve a 25% reduction in phosphorus loads from the EAA Basin as a whole and to maintain historical phosphorus discharge loads in the C-139 Basin.

In 1987, the Florida Legislature directed the SFWMD to achieve specific nutrient load reduction targets in Lake Okeechobee. This included research and development, water quality monitoring, on-farm technical assistance through engineering design and construction oversight, cost-share for the construction and implementation of various BMPs, and cost-share to demonstrate alternative management practices that were not yet proven. Since that time, research and demonstration projects have continued to take place, and water quality improvements have been achieved.

The Everglades Forever Act levies an annual Agricultural Privilege Tax on every acre of agricultural land in the EAA and in the C-139 area.<sup>43</sup> The annual tax is "charged for the privilege of conducting an agricultural trade or business on each acre of real property or portion thereof"; the tax was \$35 per acre through November 2013.<sup>44</sup> However, the act provides an opportunity to offset the tax (providing for an incentive credit) for reductions in phosphorus loads.<sup>45</sup>

As of 2009, there were 670,000 acres of BMP permits in the EAA and C-139 Basin areas. In the EAA Basin, the target phosphorus reduction of 25% was exceeded, with an

<sup>&</sup>lt;sup>42</sup> For more information, see the Everglades Works of the District (EWOD) website (last accessed October 11, 2012).

<sup>&</sup>lt;sup>43</sup> Subsection 373.4592(6) and (7), F.S.

<sup>44</sup> Subparagraph 373.4592(6)(c)1., F.S.

<sup>&</sup>lt;sup>45</sup> Subparagraph 373.4592(6)(c)2., F.S.

observed 68% reduction.<sup>46</sup> Over a 14-year period, BMPs averaged a 54% load reduction, which prevented 2,118 metric tons from leaving the EAA Basin.<sup>47</sup> The SFWMD is hoping to re-create that success in the C-139 Basin.

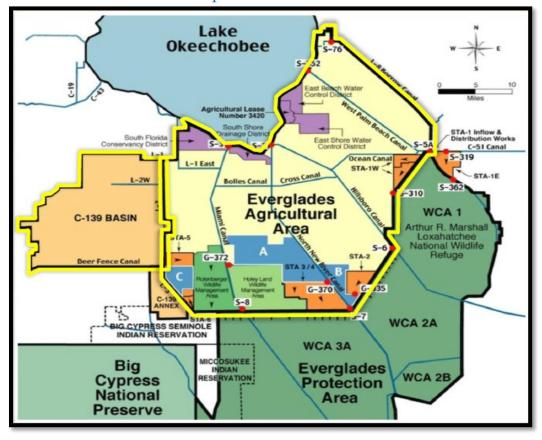


Figure 4. EAA and C-139 Basin Map<sup>48</sup>

### The Western Basins and the Northern Everglades and Estuaries Protection Programs

The "Western Basins" include the C-139 Basin, Feeder Canal Basin, and L-28 Basin. The C-139 Basin is included in the Everglades Forever Act (EFA) "Everglades Construction Project (ECP) basins." The Feeder Canal and L-28 Basins are included in the EFA "Non-ECP" basins. As required in the EFA, the SFWMD monitors the water flow volumes and water quality exiting each basin. These data are captured and analyzed in the <u>South</u> Florida Environmental Report, Appendix 3-2. As such, there is a very good dataset to characterize the "baseline" of water quality.

<sup>&</sup>lt;sup>46</sup> SFWMD, Everglades Agricultural Area and C-139 Basin Compliance Annual Update presentation, August 12, 2009.

<sup>&</sup>lt;sup>47</sup> Id.

<sup>&</sup>lt;sup>48</sup> SFWMD, Everglades Agricultural Area and C-139 Basin Compliance Annual Update presentation, August 12, 2009.

Passed in 2000, LOPA (Section 373.4595, F.S.) established a restoration and protection program for the lake. In 2007, the Florida Legislature amended LOPA (Section 373.4595, F.S.), which is now known as the Northern Everglades and Estuaries Protection Program (NEEPP)." NEEPP promotes a comprehensive, interconnected watershed approach to protect Lake Okeechobee and the Caloosahatchee and St. Lucie Rivers (SFWMD 2014; see reference below).

NEEPP includes the Lake Okeechobee, Caloosahatchee River, and St. Lucie River watershed protection programs. The watershed protection plans (WPPs) developed under NEEPP for each of these three Northern Everglades watersheds identify actions (*e.g.*, programs and projects) to help achieve water quality and quantity objectives for the watersheds and to restore habitat. Water quality objectives are based on TMDLs established by the Department (SFWMD 2014; see reference below). Each of the WPPs contains a research and water quality monitoring plan to track progress towards achieving the water quality and storage targets.

For more information on these important programs, see the following:

- SFWMD, <u>South Florida Environmental Report 2014, Chapter 8</u>, for the Lake Okeechobee Water Protection Plan Update.
- SFWMD, <u>South Florida Environmental Report 2012</u>, <u>Appendix 10-1</u>, for the most recent St. Lucie River Watershed Protection Plan Update.
- SFWMD, <u>South Florida Environmental Report 2012</u>, <u>Appendix 10-2</u>, for the most recent Caloosahatchee River Watershed Protection Plan Update.

### **Partners**

The Department works with many partners to protect and restore waters in the agricultural areas. These partners include FDACS, the WMDs, USDA-NRCS, USDA Farm Service Agency, UF-IFAS, FAMU, FDOH, FWCC, other universities, agricultural commodity associations, and third-party interest groups.

# SILVICULTURE NPS MANAGEMENT



Page 87 of 109, Florida Nonpoint Source Program Update – October 2021

# 7. SILVICULTURE NPS MANAGEMENT PROGRAM

Florida's agricultural industry includes a great deal of silviculture. Identifying water quality improvements in the agricultural industry in Florida is a priority. The Department works with FDACS as well as universities in the state to identify, develop, and update BMPs for various agricultural activities, including silviculture, to reduce NPS nutrient pollution. These practices not only reduce agricultural runoff and nutrients into waterways but also are designed to save farmers money. In addition, the Department is coordinating with the USDA–NRCS for the NWQI.

Florida takes a multifaceted approach to address the issue of NPS pollutants contributed by silviculture activities. This approach includes regulation, regulatory incentives, technical and financial assistance, public education, and compliance monitoring. The silvicultural NPS management program involves a partnership between the Department, FDACS' FFS, the WMDs, the United States Forest Service (USFS), the Florida Forestry Association, a number of conservation groups, and the forest industry.

Florida's forests cover 17.1 million acres, or about 50% of the state. The state's forestry sector including forest products and paper companies collectively contribute \$25.1 billion in revenue and \$6.6 billion in labor income impacts into the local economies. The sector generates a total of 124,100 jobs comprised of forestry production (16,600), wood and chemical products manufacturing (34,800), paper products manufacturing (58,000), trade and allied manufacturing (14,700).

Florida's forests also help improve our environment: trees provide needed shade and clean the air, while their roots help to control erosion and purify the water. Florida's forests also acts as a haven for thousands of creatures, including the Florida panther, black bear, deer, gopher tortoise, red-cockaded woodpecker, and bald eagle. They also provide outdoor enthusiasts with over 2.5 million acres of recreational lands that include thousands of miles of hiking trails and a multitude of recreational opportunities.

Silviculture is considered a part of the agricultural commodities in Florida, and so is one of the main industries in the state. As such, it is a high priority for implementing water quality and water quantity restoration efforts, so that the industry may continue to thrive while being protective of the environment. Because of the importance of Florida's forests, commercially and recreationally, the state, together with the forest industry, has developed and implemented a cooperative program to minimize NPS pollution from the management and use of forestlands. This chapter describes the program and the tools that are being used to protect the water quality associated with Florida's forests.

### Florida Silviculture NPS Management Program

The foundation for Florida's silviculture NPS management program was developed in the mid-1970s as a result of the 1972 federal CWA. The "Silviculture NPS Element" was

the second part of the State Water Quality Management Plan to be completed and submitted to the EPA for approval. In conformance with EPA recommendations at the time, this plan established a nonregulatory program to manage forestry NPS pollution. Today, NPS management of silviculture activities is conducted by FDACS' FFS with input from UF–IFAS, the WMDs, and the Department. Nonpoint source pollutants from silviculture activities that can impact water resources include nutrients from fertilizers, pesticides and sediment.

# FFS BMPs

FFC's mission "is to protect Florida and its people from the dangers of wildland fire and manage the forest resources through a stewardship ethic to assure they are available for future generations."<sup>49</sup> Its core program areas are Wildfire Prevention, Detection and Suppression, State Land Management, and Forestry Technical Assistance. More information on <u>FFS's programs</u> is available online.

Florida's BMPs for silviculture operations, which began in 1979, represent the "minimum standards necessary for protecting and maintaining the State's water quality as well as some wildlife habitat values while conducting forestry activities." <sup>50</sup> FFS's Forest Hydrology Section is "responsible for BMP development and implementation, as well as monitoring BMP's for both compliance and effectiveness." <sup>51</sup> FFS's BMPs are incorporated in Chapter 5I-6, F.A.C. The rule provides the framework for a nonregulatory, incentive-based program designed to avoid cumulative impacts to the water resources of the state.

The adopted Silviculture BMP manual addresses the unique nature of Florida's geology and hydrology as it relates to the Timber industry. Itincludes specific sections on practices to implement when conducting forestry operations in karstic areas (springs areas, around sinkholes and other karst features), and in areas where surface water features could potentially be impacted. The manual is a cooperative effort with the Department's Bioassessment Program and FFS, and was last updated in 2008.<sup>52</sup> ."<sup>53</sup> A copy of the <u>Silviculture BMP Manual</u> is available online.

Over three grant years – FY01, FY02, and FY03 – the Department awarded a Section 319(h) grant to FFS for a project titled *Enhancing the Effectiveness of Florida's Silviculture Nonpoint Source Management Program.* The final project report was submitted to the Department in September 2008 and represented the culmination of \$790,813 in grant

<sup>&</sup>lt;sup>49</sup> <u>About the Florida Forestry Service</u> (last accessed October 11, 2012).

<sup>&</sup>lt;sup>50</sup> UF–IFAS, <u>Florida's silviculture best management practices</u> (last accessed October 11, 2012).

<sup>&</sup>lt;sup>51</sup> <u>FFS Forest Hydrology</u> (last accessed October 11, 2012).

<sup>&</sup>lt;sup>52</sup> Id.

<sup>&</sup>lt;sup>53</sup> *Id.* at 1.

funds, with a 44% match. The project was intended to enhance FFS's NPS program effectiveness through education and outreach and site evaluations in impaired waters. The project identified forestry operations close to surface waters or wetlands and/or those in areas with high slope or high soil erodibility. With that information, FFS trained, educated, and interacted with loggers and landowners to ensure that silviculture BMPs were implemented properly.

In 2017, FDACS' Florida Forest Service (FFS) completed the 19<sup>th</sup> statewide survey on silviculture BMPs. By delegation from the Department, the FFS is the lead agency for the statewide development, implementation, and monitoring of silviculture BMPs. This survey fulfills the implementation monitoring element of the FFS responsibility for controlling silviculture-related NPS pollution. More information on the <u>2017</u> <u>Implementation Survey Report</u> is available online.

# FFS's Additional Forest Activities

In addition to its BMP program, FFS manages, to date, 37 state forests totaling over 1 million acres. In the management of state forests, FFS focuses on a "multiple land use management ethic which includes conservation of natural and cultural resources, wildlife management, protection of water resources, and outdoor recreation."<sup>54</sup> In state forests, FFS's Forest Hydrology section provides a comprehensive wetland restoration guidance to address the approximately 30% of the forests that are classified as jurisdictional wetlands. Through partnerships with the WMDs, the Department, and other public and private entities, over 100,000 acres of wetlands in state forests have been enhanced or restored since the program was initiated in 2000, with a total investment of almost \$5 million through October 2010.<sup>55</sup> In 2007, FFS began a Wetland Restoration Needs Assessment on all state forests with impaired wetlands that is still under way.<sup>56</sup>

### Department's NPS Management Program

By delegation from the Department, FFS is the lead agency for the statewide development, implementation, and monitoring of silviculture BMPs. As a result, the Department's role in the NPS management of silviculture is primarily in the arena of funding BMP effectiveness efforts and supporting FFS's activities.

In addition to funding the project entitled *Enhancing the Effectiveness of Florida's Silviculture Nonpoint Source Management Program,* discussed earlier, the Department's NPS Management Section has funded other projects, such as the *Effectiveness of Silviculture Best Management Practices for Forest Fertilization in Pine Straw Production to* 

<sup>&</sup>lt;sup>54</sup> <u>FFS, History</u> (last accessed October 11, 2012).

<sup>&</sup>lt;sup>55</sup> FFS, Wetland restoration on state forests (last accessed October 11, 2012).

<sup>&</sup>lt;sup>56</sup> Id.

*Protect Water Quality in Florida,* which primarily address fertilizer use and other practices. The Department has also supported the *Silviculture Best Management Practices Manual.* 

# **Other NPS Silviculture Activities**

The Florida Forestry Association and the Florida Sustainable Forestry Initiative State Implementation Committee sponsor the Master Logger educational program in Florida. The program is designed to enhance the professionalism of loggers through training in safety, timber harvesting, business, and environmental regulations. This program, established in 1995, includes curriculum on Florida's Silviculture BMP Program for protecting water quality during forestry operations, and in regulatory programs of the WMDs related to the construction of forest roads and surface water management systems (*e.g.*, stream crossings).

A full two-day workshop is the initial requirement for being designated a Florida Master Logger, and an additional four hours of continuing education is required yearly to maintain Florida Master Logger status. As of this update, 475 loggers and other participants are actively listed as Master Loggers.

### Silviculture NPS Technical Advisory Committee (TAC)

To assure coordination among FFS, the Department, WMDs, forestry industry, and environmental groups, the Commissioner of Agriculture re-established a TAC in 1991. This 22-member TAC includes representatives from each of the agencies, several of the major forestry companies in the state, several environmental groups, and trade associations. The TAC was instrumental in the revision of the Silviculture BMP Manual and now meets biennially to review the status of the Silviculture NPS Management Program and recommend any changes to improve it.

### **Partners**

The Department works with a number of partners to protect and restore waters in the forested areas. These partners include FDACS FFS, the WMDs, Florida Forestry Association, forestry companies, universities, and third-party interest groups.

# ON-SITE WASTEWATER TREATMENT AND DISPOSAL SYSTEM PROGRAM



Page 92 of 109, Florida Nonpoint Source Program Update – October 2021

# 8. ON-SITE WASTEWATER TREATMENT AND DISPOSAL SYSTEM PROGRAM

As discussed in the Ground Water and Surface and Coastal Waters sections, OSTDS can be a source of nutrients to Florida's springs, surface waters, and coastal systems in some circumstances. Addressing OSTDS in areas where they are a significant nutrient contributor to impaired waters is a priority for the Department.

In addition, the Department has developed several tools to help determine OSTDS' impact on surface and ground water in Florida. These tools are being used in BMAPs to help identify areas where OSTDS projects would be most helpful.

In 2016, the Florida Legislature passed the Florida Springs and Aquifer Protection Act which identified 30 "Outstanding Florida Springs" that require additional protections to ensure their conservation. In areas where OSTDS have been identified as a major contributor to nitrogen pollution. Where this occurs, the Act requires the Department to include a septic system remediation plan within that spring's BMAP. The law requires specific actions regarding both existing and new septic systems located near impacted springs within areas known as Priority Focus Areas. The Department is developing these OSTDS Remediation Plans in cooperation with other state and local governments, industry, environmental groups and other vested stakeholders. These OSTDS Remediation Plans identify an appropriate path forward for addressing OSTDS in impaired springsheds. This will also help identify areas where OSTDS projects would be beneficial, and includes an educational component to help homeowners understand the connection between OSTDS and water quality issues.

The Department is also exploring innovative and less costly approaches to nutrient reduction in OSTDS drainfields. NPS staff work with BMAP staff to identify potential OSTDS projects for funding.

Educating the public, developing a better statewide inventory of OSTDS, and developing an initiative to bring stakeholders in springs areas together to evaluate and develop projects for OSTDS are priorities for the Department.

FDOH is the designated lead agency for the regulation of OSTDS. Under state law, it must ensure that OSTDS are "sized, designed, constructed, installed, repaired, modified, abandoned, used, operated, and maintained in compliance ... to prevent ground water contamination and surface water contamination and to preserve the public health" (Paragraph 381.0065[3][c], F.S.).

FDOH estimates, based on the Florida Water Management Inventory and cumulative permitting data, that there are between 2.1 and 2.7 million OSTDS in use in Florida. More information on <u>FDOH's OSTDS programs</u> is available online.

On March 27, 2008, in accordance with the Coastal Zone Management Act, the EPA and NOAA found that "the state of Florida has satisfied all conditions placed on approval of the Florida coastal nonpoint pollution control program ...." To date, of the 29 coastal states (excluding territories), Florida is one of 17 states to have a fully approved program. Within its approval, for new and operating OSTDS, the EPA stated that Florida "has satisfied" the requirements of the Coastal Zone Act Reauthorization Amendments (CZARA) by "incorporating a well-funded and targeted approach statewide." The approval notes the use of a data systems program; the state's "robust" OSTDS licensing, certification, and standards of inspection program; point-of-sale outreach; and a "very professional" public outreach campaign. The EPA notes "most importantly" that Florida is "providing guidance and technical assistance to the local Health Department offices to help them systematically implement broad [OSTDS] inspection programs on a county-to-county basis and to educate the public about inspections and maintenance."

The Department is committed to continue to work with Health Departments county offices on OSTDS inventory and inspection programs.

# **OSTDS Regulation**

By statute, OSTDS is defined as "a system that contains a standard subsurface, filled, or mound drainfield system; an aerobic treatment unit; a graywater system tank; a laundry wastewater system tank; a septic tank; a grease interceptor; a pump tank; a solids or effluent pump; a waterless, incinerating, or organic waste-composting toilet; or a sanitary pit privy that is installed or proposed to be installed beyond the building sewer on land of the owner or on other land to which the owner has the legal right to install a system. The term includes any item placed within, or intended to be used as a part of or in conjunction with, the system. This term does not include package sewage treatment facilities and other treatment works regulated under chapter 403, [Florida Statutes]" (Paragraph 381.0065[2][k], F.S.). In addition, statute defines engineer-designed performance-based systems as a category of OSTDS (381.0065 (4)(j), F.S. In general, the statutes (chiefly, Chapter 381.0065, F.S.), authorize and require permitting, setbacks, performance criteria, pollutant limits, and more.

A 2020 Law of Florida directed a "Clean Waterways Act", including a Title Two transfer of the Onsite Sewage Program within the Department of Health to the DEP. (1) By December 31, 2020, the Department of Health and the Department of Environmental Protection shall submit recommendations to the Governor, the President of the Senate, and the Speaker of the House of Representatives regarding the transfer of the Onsite Sewage Program from the Department of Health to the Department of Environmental Protection. The recommendations must address all aspects of the transfer, including the continued role of the county health departments in the permitting, inspection, data management, and tracking of onsite sewage treatment and disposal systems under the direction of the Department of Environmental Protection. (2) By June 30, 2021, the Department of Health and the Department of Environmental Protection shall enter into an interagency agreement based on the Department of Health report required under subsection (2) and on recommendations from a plan that must address all agency cooperation for a period not less than 5 years after the transfer.

The permitting and setback requirements (and possibly others) may be updated if the program is ultimately transitioned to function under DEP.

### Permitting

"Where a publicly owned or investor-owned sewerage system is not available, the department [of Health] shall issue permits for the construction, installation, modification, abandonment, or repair of onsite sewage treatment and disposal systems" (Paragraph 381.0065[1][b], F.S; see also Section 64E-6.003, F.A.C.).

### Setbacks

Setbacks are specified from specific protected features such as drinking water wells, surface water bodies, stormwater treatment structures, *etc.* Setbacks of at least 75 feet are required for septic systems from potable wells and surface waterbodies (Paragraph 381.0065[4][e], F. S; see also Section 64E-6.005, F. A. C).

### **Performance Criteria**

The minimum standards for the construction of conventional septic systems are protective of human health, but in some areas of the state enhanced treatment is desired. Of most interest in recent years has been nitrogen. Aerobic treatment units (ATUs), since 1979, and performance-based treatment systems (PBTS), since 1998, are permitting approaches for for enhanced nitrogen removal. Aerobic treatment units are required by some localities, mainly in coastal counties. In Monroe County (Florida Keys), since 2000, interim (until sewer became available) systems had to be aerobic treatment units, nearly all of which had by 2017 been replaced by sewer. Following the passage of the Florida Aquifer and Springs Protection Act of 2016, the Department has been developing OSTDS remediation plans for priority focus area for impaired outstanding Florida Springs (373.807, F. S.). A key question in this development is the establishment of performance criteria for new OSTDS in these areas. Current discussions focus on the use of approved nitrogen-reducing ATUs and PBTSs that are demonstrated to meet a minimum nitrogen reduction standard of 50% before disposing treated wastewater to the drainfield .

### Pollutant Limits in the Florida Keys

For the Florida Keys, permanent OSTDS systems must "must comply with Department rules and provide the level of treatment that, on a permitted annual average basis, produces an effluent that contains no more than the following concentrations" or cease discharge by December 31, 2015 (Paragraph 381.0065(4)(l)2., F.S.):

- Five-day biochemical oxygen demand (CBOD<sub>5</sub>) of 10 mg/L.
- Suspended solids of 10 mg/L.
- Total nitrogen (TN), expressed as N, of 10 mg/L.
- Total phosphorus (TP), expressed as P, of 1 mg/L.<sup>57</sup>

# **OSTDS Technical and Advisory Committees**

The Florida Legislature has created two important mechanisms for coordinating policy and implementation activities for the regulation of OSTDS. These are the Technical Review and Advisory Panel (TRAP) and the Research Review and Advisory Committee (RRAC).

The stated purpose of the TRAP is to "enhance the [FDOH's] decision-making by drawing on the expertise of representatives from several groups that have an interest in onsite sewage treatment and disposal systems" (Section 381.0068, F.S.). All rules proposed by FDOH relating to OSTDS must be presented to the TRAP for review and comment, but not approval, prior to adoption.

Research is performed in coordination with the direction of the RRAC, which meets semiannually (Paragraph 381.0065[4][o], F.S.). The statutes authorize FDOH to charge a permit fee and provide for a \$5 fee to fund OSTDS research, demonstration, and training projects (Paragraph 381.0066[2][1], F.S.). The committee advises FDOH on the direction for new research, reviews and ranks proposals for research contracts, and reviews draft research reports and makes comments.

This process may change during the transfer of these systems from DOH to DEP, which is currently supposed to have rulemaking completed by July 1, 2022.

# Local Ordinances

As of this update, 47 Florida counties had enacted local ordinances specifically addressing OSTDS. Many of these pose more restrictive standards for surface water setbacks (17), wetlands setback (six), lot size (12), density (four), land spreading (16), and ATUs (six). A number of counties (including Polk, Lake, Sarasota, Monroe, Charlotte, Duval, Escambia, Santa Rosa, and Marion) have established or are currently evaluating

inspection and maintenance programs. For example, Escambia and Santa Rosa Counties require system evaluations during real estate transactions.

# **Education and Compliance**

The OSTDS projects funded by the NPS Management Program often include educational components for OSTDS systems. These educational outreach programs include the design and production of fact sheets, brochures, door hangers, *etc.*, that local governments may use for their outreach activities. They also include radio and television advertisements. For example, local governments have aired a series of radio and television ads, paid for in part by Section 319(h) funds, on the importance of pumping and preventive maintenance.

In addition, FDOH uses a portion of permit fees to fund a hands-on training center for its staff, septic tank contractors, and other interested parties. The center offers an accelerated training course for FDOH staff, master contractor training, and basic and advanced continuing education courses. FDOH also produces the popular *Septic System Homeowners Guide and Record Keeping Folder*, used by county Health Departments as well as septic tank contractors and their clients.

As part of its restoration effort, the Department is identifying areas of high septic tank densities in vulnerable areas, such as those with permeable soils, in springs focus areas, and adjacent to impaired waterbodies. The Department is exploring opportunities for sewering or upgrading to an enhanced nitrogen removal system. The Department is also funding feasibility studies to identify the right wastewater solutions and plant to fund grants to local governments to implement those feasibility study results, via either helping to fund homeowner connection costs or septic upgrades where connection to sewer is not feasible in the short term. Where the Department has identified these are a significant source of nutrient loading addressing OSTDS issues is a priority.

### Inventory

The state and local Health Departments, with funding assistance from the Section 319 grant program, spent a considerable amount of effort identifying the type and location of OSTDS systems statewide. In 2008, the Florida Legislature provided an additional \$250,000 to FDOH for a statewide inventory project. The project combined FDOH's permitting database with the Florida Department of Revenue's property tax data and service connection records from public and private utilities to create GIS county-by-county mappings of the known or probable locations of OSTDS. Where service connection records were not available, the contractor used an algorithm to determine if a property was likely to have an on-site system.


### **OSTDS Influence on Springs and Surface Waters**

In recent years, the Department has conducted several research projects to better understand the function of septic systems in vulnerable areas and their influence on ground water and nearby surface waters. The Department continues to support enhancements of a tool developed by the Florida State University (FSU) Department of Scientific Computing to create and enhance a simplified GIS-based model that can be used to estimate/predict nitrogen loading from septic tanks to receiving surface waterbodies. The model is being used during TMDL development to predict allocation for septic tanks and as a planning tool during the BMAP phase to help stakeholders and the Department better estimate nitrogen reductions associated with sewer line extensions, among other things. This model, <u>ArcNLET</u>, is available to the public and can be downloaded online.

### **Partners**

The Department works with a number of partners to reduce pollution from OSTDS. These partners include FDOH, local governments, universities, and third-party interest groups.

# BIOASSESSMENT



# **10. BIOASSESSMENT OF WATERBODIES**

The Department has historically had a robust Bioassessment Program. With the adoption of Florida's numeric nutrient criteria (NNC), the Bioassessment Program is more important than ever. The ability to use bioassessment tools to fully understand the health of Florida's waterbodies is a cornerstone to Florida's NNC. The use of bioassessment information helps the Department determine if waterbodies are impaired and what which nutrient is the leading cause of the impairment. The bioassessment information and data also help the Department evaluate successes and challenges in its BMAP Program.

The responsibility for monitoring the condition of Florida's surface and ground water resources lies with the Department and its restoration partners, including the WMDs and local governments. Overarching goals driving the Department's Bioassessment Program include the assessment of waterbodies in support of the evaluation of attainment of numeric nutrient standards, the determination of appropriate Site-Specific Alternative Criteria (SSAC), determination of the highest attainable use and appropriate classification, the restoration of waterbodies, and the development of scientifically based assessment tools.

### Florida's Bioassessment Program

Biological assessment is an applied scientific discipline that uses the response of resident aquatic biological communities to various stressors as a method of evaluating ecosystem health. Bioassessments play a major role in helping define problem areas and evaluate the effectiveness of pollution control efforts. The Department's Bioassessment Program has developed several bioassessment tools used in various monitoring and regulatory applications throughout the state. These tools directly measure whether the designated aquatic life use, a "well-balanced population of fish and wildlife," <sup>58</sup> is being attained.

Bioassessment results are important in determining aquatic life use support because the biota inhabiting a waterbody function as continual natural monitors of environmental quality, capable of detecting the effects of both episodic, as well as cumulative, water quality, hydrologic, and habitat alterations. By monitoring the composition and abundance of these biological communities, the Department is able to determine the health of streams, rivers, lakes, and wetlands. The bioassessment tools are used in conjunction with physical and chemical water quality measurements to determine not only the impairment status of a waterbody but proper strategies for restoration.

The **Stream Condition Index (SCI)**, a composite macroinvertebrate index, and **BioRecon**, a field approach targeting specific numbers of individuals for subsequent laboratory

<sup>58</sup> Rule 62-302.400, F.A.C.

identification, measure the biological health of benthic macroinvertebrates in Florida streams and rivers. The **Stream and River Habitat Assessment (HA)**, which measures eight attributes known to have potential effects on stream biota, assists in data interpretation—since low SCI scores may sometimes be due to a lack of sufficient habitat or altered hydrology rather than impaired water quality. The **Linear Vegetation Survey (LVS)** is a rapid assessment tool for evaluating the ecological condition of streams based on vascular plants. The **Rapid Periphyton Survey (RPS)**, which measures the thickness and extent of periphyton in a 100-meter segment of a stream, is used to quantify the abundance of nuisance or problematic algal growth.

The Lake Vegetation Index (LVI) is a composite plant index that measures the biological health of the vascular plant communities in Florida lakes. A Wetland Condition Index (WCI), using vegetation, macroinvertebrates, and algae, has been developed for some freshwater wetland systems (*e.g.*, forested and depressional wetland strands and floodplains). Additionally, Florida has developed geochemical- and biology-based tools to measure the quality of sediments in marine and freshwater systems.

Bioassessments are currently used in the following Department programs:

- Determination of attainment of the numeric nutrient standard for streams takes into account numeric thresholds for TN and TP, and an assessment of numeric thresholds for both flora (chlorophyll *a*, algal mats or blooms, nuisance macrophyte growth, and changes in algal species composition, as measured by the RPS, LVS, and algal community composition data) and fauna (as measured by the SCI).
- **Basinwide assessments** evaluate watershed health.
- **Fifth year inspections** evaluate the discharge of domestic and industrial wastewater treatment plants (WWTPs) that discharge to surface waters.
- An impaired waters determination evaluates stream or river SCI scores and lake LVI scores to determine if the waterbody should be put on the 303(d) list.
- Mitigation assessments evaluate the success of created or restored aquatic ecosystems.
- SSAC development using SCI and LVI scores to show that a waterbody is biologically healthy under water quality conditions that may be different from the generally applicable criteria.

- Waterbody reclassification as part of a Use Attainability Analysis, which is a biological assessment in conjunction with other physical and water quality data and which may provide justification for reclassifying waters to the Class III-Limited category.
- An educational tool used in citizen/volunteer monitoring programs to provide basic information about watershed health.

# **Surface Water Monitoring Program**

Florida utilizes approximately 78 data providers across the state, each of whom conducts ambient monitoring of water chemistry, collects biological data, and samples sediments. Most of these data were historically entered into Florida's STORET database. Beginning in May 2017, most of these data are entered into Florida's new Watershed Information Network (WIN) database. Together, these partners and the Department have created the Integrated Water Resources Monitoring (IWRM) Program, which integrates surface water and ground water monitoring.

The elements of Florida's Water Monitoring and Assessment Program are broken into 10 categories, as follows: <sup>59</sup>

- Monitoring objectives.
- Monitoring strategy.
- Monitoring design.
- Indicators.
- Quality assurance.
- Data management.
- Data analysis and assessment.
- Reporting.
- Programmatic evaluation.
- General support and infrastructure planning.

<sup>&</sup>lt;sup>59</sup> Department, March 26, 2009, Elements of Florida's Water Monitoring and Assessment Program, p.2.

Each is further explained in the <u>Elements of Florida's Water Monitoring and</u> <u>Assessment Program</u> document.

# Integrated Water Resources Monitoring

The IWRM Program is an efficient, multiresource, tiered, comprehensive monitoring network designed to fulfill many of the Department's monitoring needs. In general, Tier I addresses statewide and regional (in Florida) questions, Tier II focuses on basin-specific to waterbody-specific questions, while Tier III answers site-specific questions. More specifically, Tier I monitoring comprises two monitoring efforts – status monitoring and trend monitoring – which are both designed to answer statewide to regional questions. Tier II monitoring includes basin assessments and monitoring required for TMDL development. This monitoring is more localized in nature than Tier I monitoring, yet may encompass a broader area than that employed in Tier III. Tier III includes all monitoring tied to regulatory permits issued by the Department and is associated with evaluating the effectiveness of point source discharge reductions, BMPs, or TMDLs. The program addresses both surface and ground waters of the state.

For more information on water quality results in Florida, see the latest <u>*Florida Integrated*</u> <u>*Water Quality Assessment Report*</u> online.

### **IWRM'S THREE TIERS<sup>60</sup>**

- Tier I consists of the Department's statewide surface water and ground water Status and Trend Networks. The Status Network<sup>61</sup> uses a probabilistic monitoring design to estimate water quality across the entire state, based on a representative subsample of water resource types. The Trend Network<sup>62</sup> uses a fixed station design to examine changes in water quality over time in river systems and in ground water throughout the state. The objective of these networks is to provide scientifically defensible information on the important chemical, physical, and biological characteristics of surface waters and major aquifer systems of Florida. Both networks are designed to measure condition using a variety of threshold values, including water quality standards, water quality indices, and other appropriate ecological indicators.
- Tier II includes the Strategic Monitoring Program, designed to address questions in specific basins and stream segments that are associated with determinations of waterbody impairment for the TMDL Program. Monitoring in response to citizen concerns and environmental emergencies is also considered Tier II. In addition, this tier includes the Springs Initiative, which encompasses all of the extensive monitoring activities begun in 1999 to address the needs of Florida's freshwater spring systems. This fragile and unique resource type is considered to be at risk.
- Tier III generally answers site-specific questions that are regulatory in nature. Examples of Tier III monitoring activities include monitoring to determine whether moderating provisions such as SSAC should apply to certain waters, all monitoring tied to regulatory permits issued by the Department, monitoring to establish TMDLs (intensive surveys), and monitoring associated with evaluating the effectiveness of BMPs. On a much more infrequent basis, when state water quality standards are under evaluation for revision or new development, Tier III also includes monitoring activities associated with these efforts.

<sup>60</sup> Id.

<sup>61</sup> Status Network.

<sup>62</sup> Trend Network.

Program		
	Consists of a probabilistic monitoring design to estimate water quality across the entire state based on a representative subsample of water resource types.	Large lakes, small lakes, rivers, streams, confined aquifers, and unconfined aquifers
	Comprises a fixed station design to examine changes in water quality and flow over time throughout the state.	Rivers, streams, confined aquifers, and unconfined aquifers

# TABLE 6. TIER I MONITORING PROGRAMS<sup>63</sup>

# TABLE 7. TIER I AND TIER II BLENDED MONITORING PROGRAMS<sup>64</sup>

Program		
	Consists of a fixed station network of freshwater	First-magnitude springs,
	springs intended to enhance the understanding of	second-magnitude springs,
	Florida's springs, stop the degradation and loss of	subaquatic conduits, river
	spring flow, and restore springs to their former	rises, and coastal submarine
	health.	springs

# TABLE 8. TIER II MONITORING PROGRAMS<sup>65</sup>

Program	n	
	Addresses questions in springs, lakes, estuaries, rivers, and stream segments that are associated with determinations of waterbody impairment per the Impaired Waters Rule, 62-303, F.A.C	All surface waters based on the schedule in the watershed management cycle

<sup>65</sup> Id.

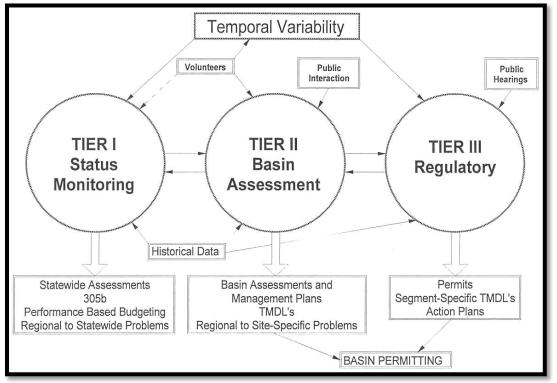
<sup>&</sup>lt;sup>63</sup> Department, June 2018, *Integrated water quality assessment for Florida: 2018 303(d), 305(b) and 314 Report and Listing* <u>Update</u>.

<sup>&</sup>lt;sup>64</sup> Id.

Program		
	Provides detailed, time-limited investigations of the	Specific surface water
	conditions of specific surface water resources that are	resources identified as
	identified as impaired.	impaired
	Develops, evaluates, and revises new and existing	
	surface water quality standards. Carries out	Surface water and ground
	monitoring to determine concentrations to protect	water
	aquatic life and human health.	
	Develops moderating provisions unique to a	Surface waterbodies to which
	waterbody that does not meet particular water	particular ambient water quality criteria may not be applicable
	quality criteria, due to natural background	
	conditions or human-induced conditions that cannot	
	be controlled or abated.	applicable
	Achieves and maintains compliance through sound	Surface waters that receive
	environmental monitoring and permitting practices.	point source discharges

### TABLE 9. TIER III MONITORING PROGRAMS<sup>66</sup>

# FIGURE 5. TIERS I, II, AND III OF THE IWRM NETWORK<sup>67</sup>

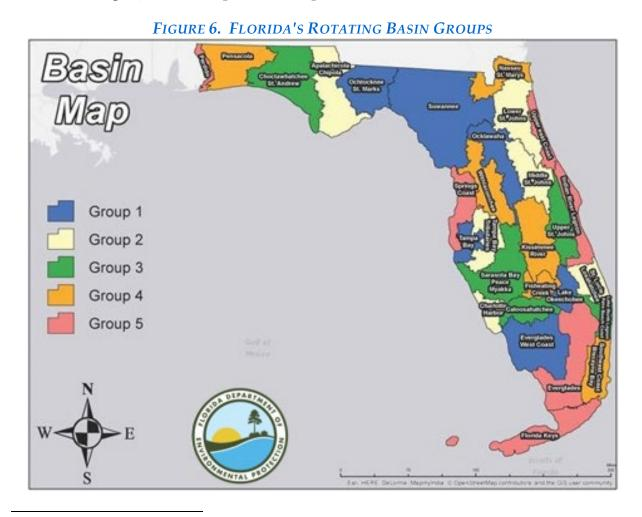


<sup>&</sup>lt;sup>66</sup> Id.

<sup>67 &</sup>lt;u>Elements of Florida's Water Monitoring and Assessment Program</u>

### **Rotating Basin Approach**

Using data from the monitoring program and other sources, the Department's Watershed Assessment Section evaluates the impacts of wastewater facilities, industries, agriculture, septic tanks, urban development, and other sources of pollution on Florida's surface waters. The state has 52 watersheds, which have been grouped into 29 basins and which make up the foundation for basin assessments. Each year, an assessment is completed for the basins in one of the five groups, leading to the development and adoption of updates to the Verified List of Impaired Waters, which identifies surface waters that do not attain water quality standards ("impaired waters"). Florida's surface water quality standards are set forth primarily in Chapter 62-302, F.A.C., and the associated table of water quality criteria. However, the Verified List is developed using the methodology specified in the IWR,<sup>68</sup> which has been adopted as water quality standards for the purposes of these assessments. For those waters that are impaired, TMDLs (water quality restoration targets) are developed and adopted.<sup>69</sup>



<sup>&</sup>lt;sup>68</sup> Chapter 62-303, F.A.C.

<sup>69</sup> Chapter 62-304, F.A.C.

# The IWR

The designated uses of a given waterbody are established using the surface water quality classification system described in the section on Florida's Water Quality Standards Program. The EPA uses slightly different terminology in its description of designated uses. Because the Department is required to provide use attainment status for both the state's 305(b) report and the state's 303(d) list of impaired waters, it uses EPA terminology when assessing waters for use attainment.

The water quality evaluations and decision processes for listing impaired waters that are defined in Florida's IWR are based on the following designated use attainment categories:

- Drinking Water Use Attainment: Class I waters.
- Fish and Shellfish Consumption Attainment: Class II waters.
- Limited Fish Consumption; Recreation or Limited Recreation; and/or Propagation and Maintenance of a Limited Population of Fish and Wildlife: Class III Limited.
- Aquatic Life Use Support-Based Attainment: Class I, II, and III waters.
- **Primary Contact and Recreation Attainment:** Class I, II, and III waters.
- **Protection of Human Health:** Class I, II, and III waters.

As part of the watershed management approach, for each river basin in the state, the Department follows the methodology in the IWR to develop basin-specific assessment lists that include a Verified List of impaired waters and a Study List of waters that need additional information or data to be fully assessed. The methodology for developing the Verified and Study Lists includes an evaluation of aquatic life use support, primary contact and recreational use support, fish and shellfish consumption use support, drinking water use support, and protection of human health. After evaluating the available data, the Department determines the waters that are, in fact, impaired and places them on a Verified List.

### Delisting

If it is determined that the original listing was in error, a state TMDL has been adopted, or if it can be demonstrated that water quality criteria are currently being met for a waterbody or segment/analyte combination that was previously included on the state's Verified List, the Department may propose that a previously listed waterbody segment be delisted. The Department may also propose that waterbody or segment/analyte

combinations that were previously included on the Florida 303(d) list (but not on the Verified List) be removed from the 303(d) list following the approval by EPA.