The Underline 10-mile linear park, urban trail and living art destination

WHY THE UNDERLINE?

ECONOMIC IMPACT Increase property value, job creation, attract & retain talent

ALTERNATIVE TRANSPORTATION & SAFETY Attract new users to transit, provide safe alternative **Transportation Solution**

PUBLIC SPACE Adding over one hundred acres open space

> **PUBLIC ART & PROGRAMMING** Civic Engagement

WHY THE UNDERLINE?

HEALTH IMPACT Promote mobility, mobility, recreation

CONNECTIVITY Miami-Dade Parks Regional trail system masterplan

ECO-TOURISM Serve as a destination for bicyclists and tourists

SUPERLATIVE The longest biking, walking corridor in the country running below transit

IT TAKES A VILLAGE

Miami-Dade County – Parks, Recreation & Open Spaces Department Transportation & Public Works Department FTA, FDOT, State of Florida Miami Dade Metroropolitan Planning Organization Rails to Trails Cities of Miami, Coral Gables, South Miami Friends of The Underline 501C3

Public Private Partnership

TEUNDERINE 10 MILES **8 STATIONS 3 MUNICIPALITIES** 1 LINE

Douglas Road Station

University Station

South Miami Station

Dadeland North Station

Dadeland South Station



Brickell Station

ŝ

Vizcaya Station

Coconut Grove Station

A CENTRAL SPINE IN A NETWORK OF REGIONAL TRAILS

Western Greenway

River of Grass Greenway

Miccosukee Link

Snapper Creek Trail

Krome Trail

South Dade Trail

Miami River Greenway

Black Creek Trail

Biscayne Trail A & B

DRAFT FRAMEWORK PLAN, THE UNDERLINE, MIAMI

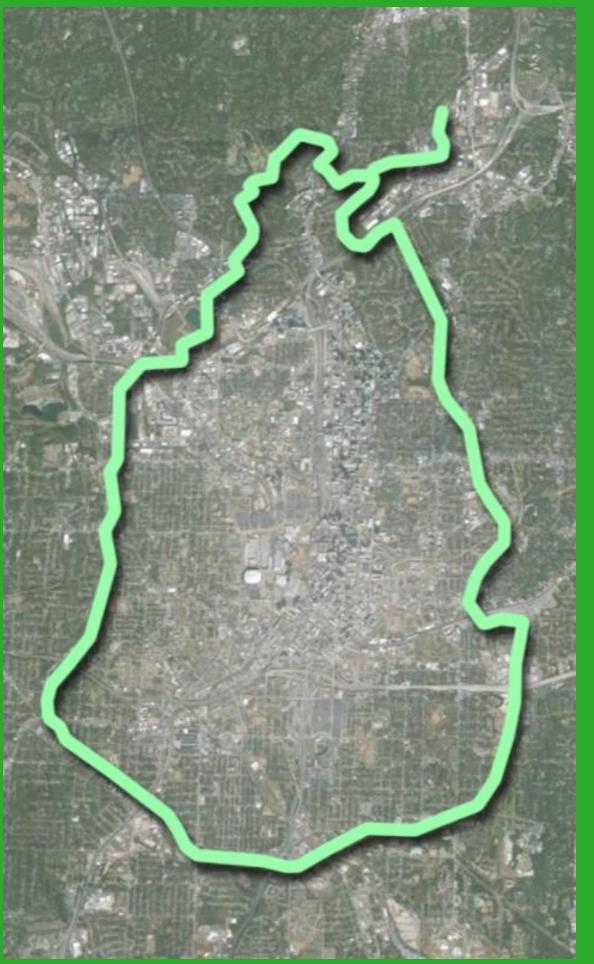


JAMES CORNER FIELD OPERATIONS

Proposed

Complete

22 MILES+ OFF-ROAD CONNECTED URBAN TRAILS





Atlanta Beltline

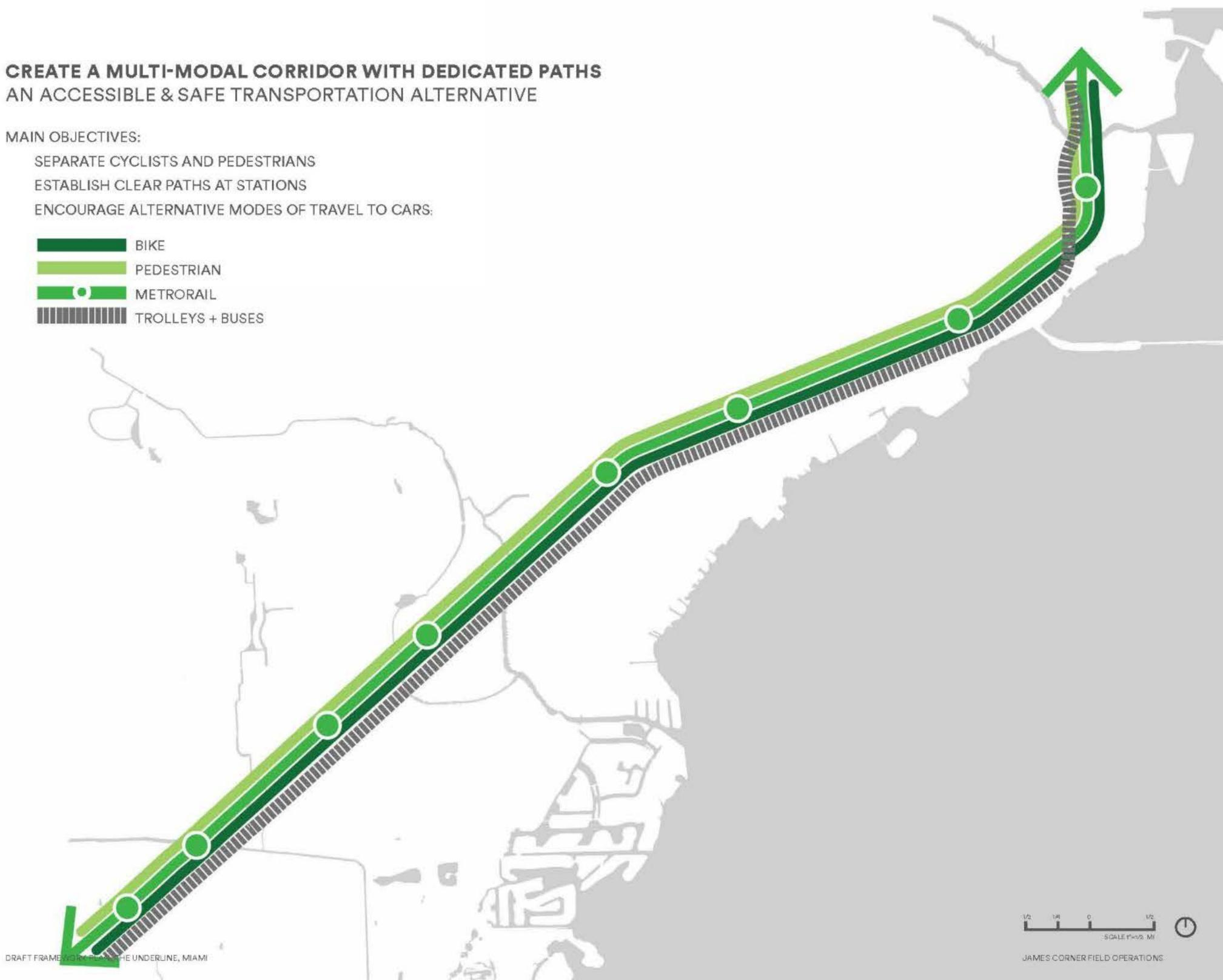
Miami-Dade Loop

The Atlanta Beltline is the largest trails-and-transit infrastructure project in the USA. Only a fraction is complete, but the Beltline has already had billions of dollars of economic impact. Imagine the transforming potential of a "Miami Loop."

A SAFE HAVEN FOR WALKING & BIKING



CREATE A MULTI-MODAL CORRIDOR WITH DEDICATED PATHS AN ACCESSIBLE & SAFE TRANSPORTATION ALTERNATIVE



CREATE A CONTINUOUS GREEN CORRIDOR

DEVELOP PLANTING PALETTE INSPIRED BY NATIVE PINE ROCKLAND AND HARDWOOD HAMMOCK ECOLOGIES



3

ENRICH EXISTING CANAL AND CREEK ECOLOGIES, WHILE ACCOMMODATING STORMWATER RUNOFF

RETAIN EXISTING, HEALTHY, AND ESTABLISHED TREES



MINIMIZE MAINTENANCE



O VIZCAYA COCONUT GROVE

DOUGLAS ROAD

BISCAYNE BAY





INSPIRED BY THE PINE ROCKLANDS



HAMMOCK COMMUNITY

INSPIRED BY THE HARDWOOD HAMMOCK



RIVER + CANAL CROSSINGS

INSPIRED BY FRESHWATER MARSHES & WET PRAIRIES



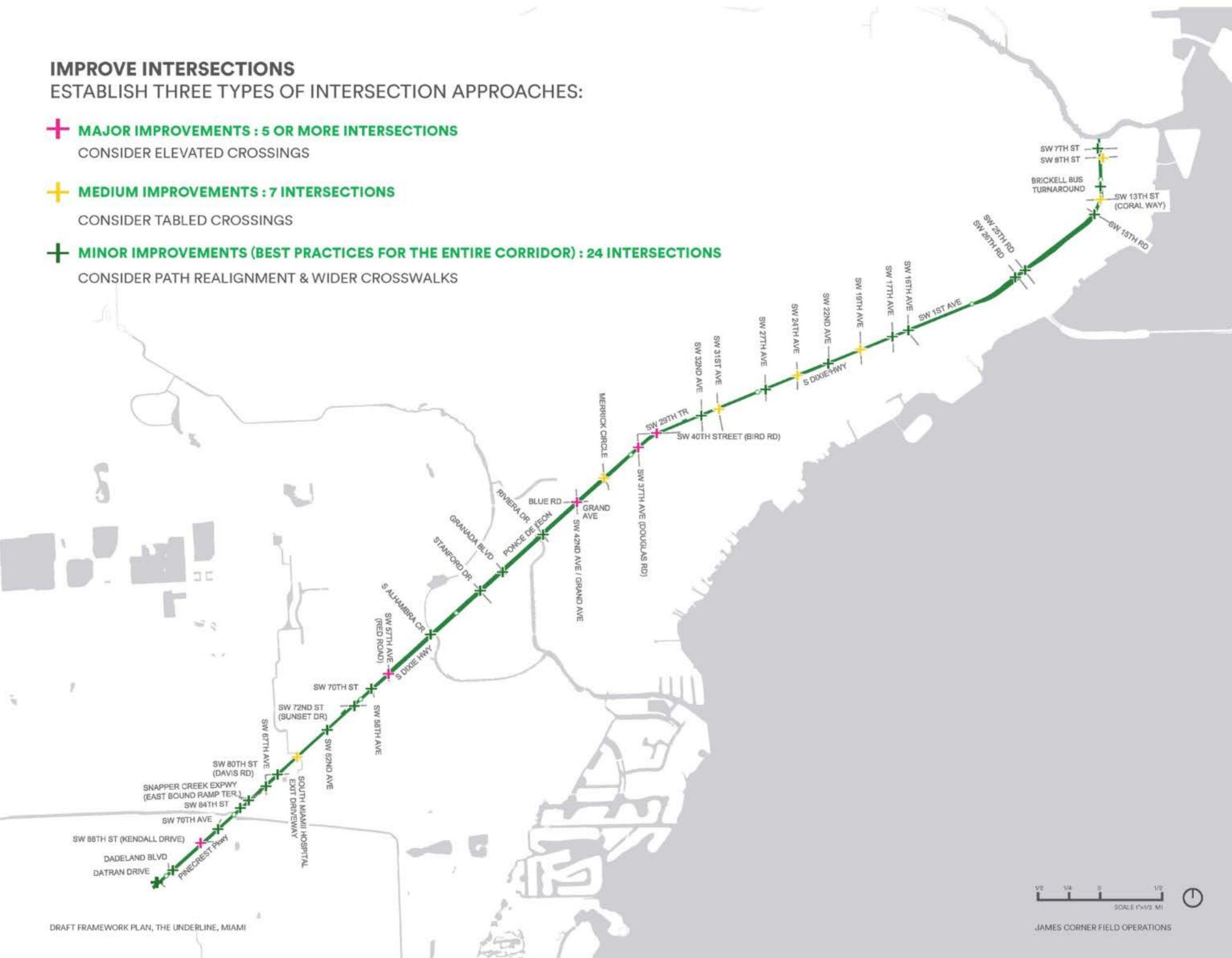


(THROUGHOUT)

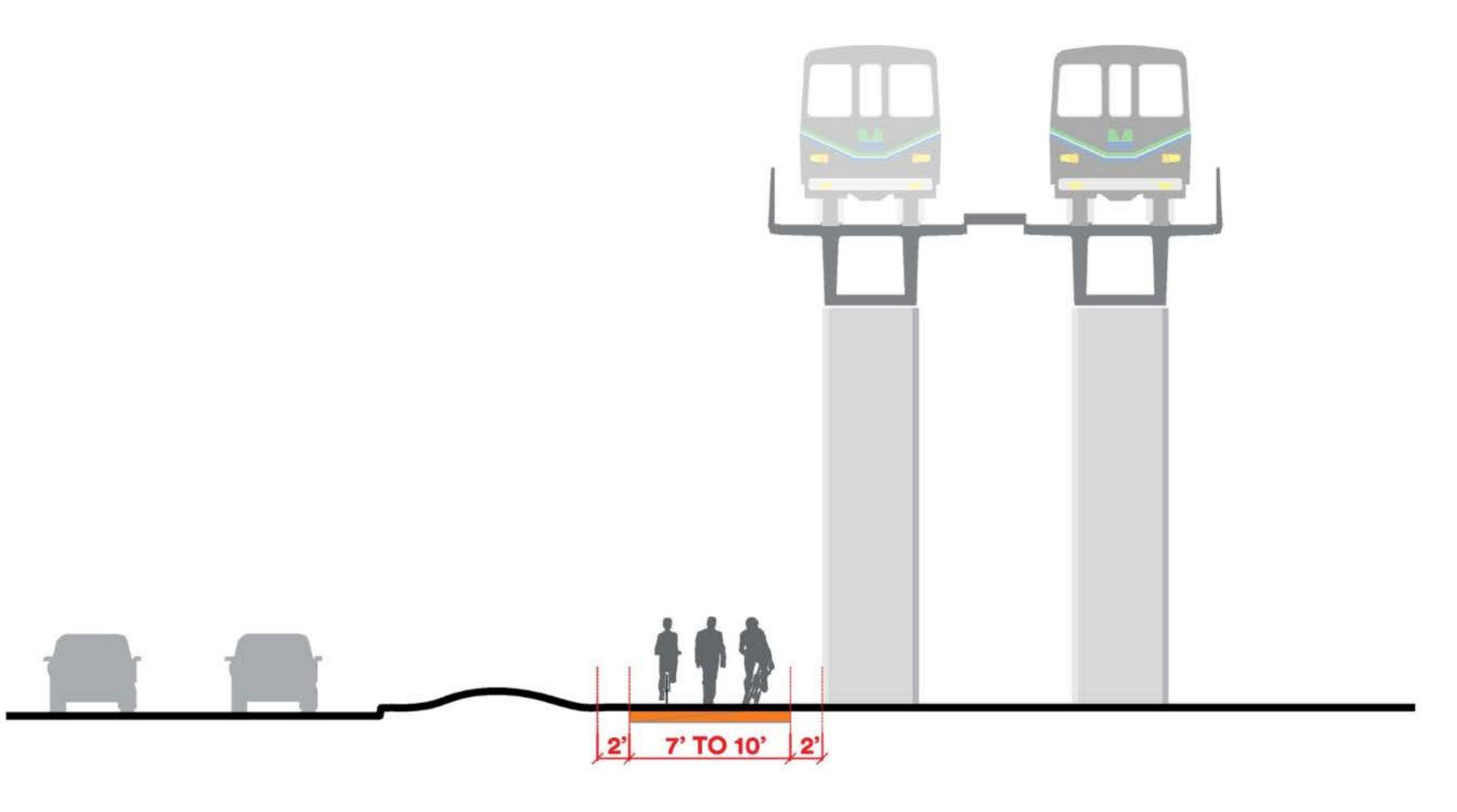




12 14 0 12 SCALE I'-12 M



TYPICAL UNDERLINE | EXISTING






DEDICATED OFF-ROAD TWO-WAY BICYCLE PATH W/ PAVED SHOULDERS

THE UNDERLINE | PROPOSED



THE UNDERLINE | BY NIGHT



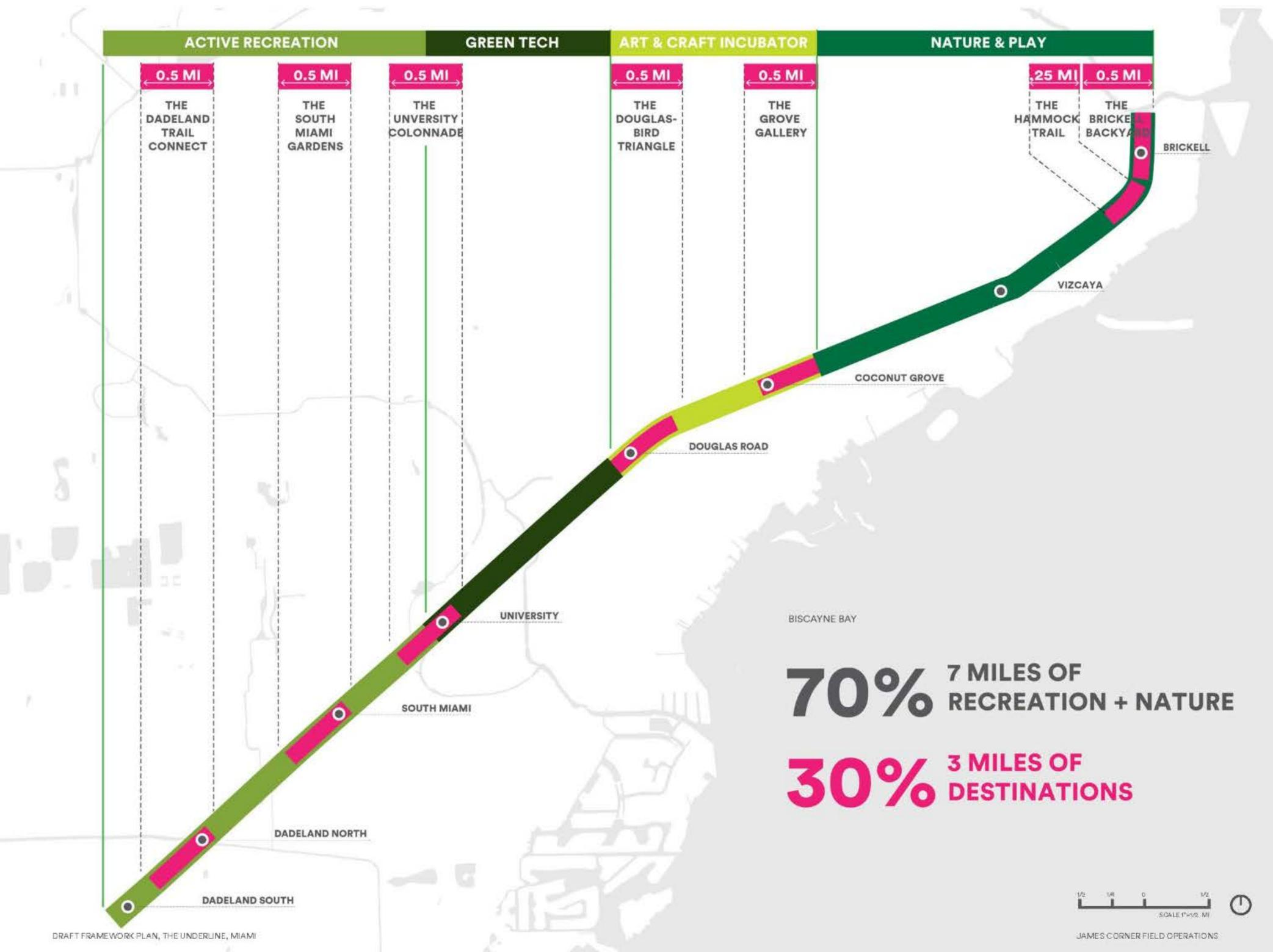
THE BRIDGE | THE SW 57TH AVE BRIDGE PROPOSED






FRAMEWORK PLAN, THE UNDERLINE, MIAMI






THE RIVER ROOM | AT THE MIAMI RIVER EXISTING



THE RIVER ROOM | AT THE MIAMI RIVER PROPOSED







FRAMEWORK PLAN, THE UNDERLINE, MIAMI



THE GYM | BETWEEN SW8TH ST TO SW 9TH EXISTING



THE GYM | BETWEEN SW8TH ST TO SW 9TH PROPOSED





FRAMEWORK PLAN, THE UNDERLINE, MIAMI



THE BRICKELL BACKYARD | MIAMI RIVER TO SW 17TH RD EXISTING





THE BRICKELL BACKYARD | MIAMI RIVER TO SW 17TH RD PROPOSED





FRAMEWORK PLAN, THE UNDERLINE, MIAMI



THE HAMMOCK PLAY ZONE | BETWEEN SW 15TH RD TO SW 17TH RD EXISTING



THE HAMMOCK PLAY ZONE | BETWEEN SW 15TH RD TO SW 17TH RD PROPOSED








THE GROVE GALLERY | SW 24TH AVE TO SW 31ST EXISTING



THE GROVE GALLERY | SW 24TH AVE TO SW 31ST PROPOSED







THE DOUGLAS-BIRD TRIANGLE | BIRD ROAD TO SW 38TH AVE EXISTING



THE DOUGLAS-BIRD TRIANGLE | BIRD ROAD TO SW 38TH AVE PROPOSED







THE UNIVERSITY COLONNADE | STANFORD DRIVE TO SW 57TH AVE EXISTING



THE UNIVERSITY COLONNADE | STANFORD DRIVE TO SW 57TH AVE PROPOSED





FRAMEWORK PLAN, THE UNDERLINE, MIAMI





GREEN TECH GALLERY UM STATION PLAZA EXISTING



GREEN TECH GALLERY UM STATION PLAZA PROPOSED






FRAMEWORK PLAN, THE UNDERLINE, MIAMI



THE RAIN GARDEN | CABALLERO BLVD TO S ALHAMBRA CR PROPOSED





FRAMEWORK PLAN, THE UNDERLINE, MIAMI



THE SOUTH MIAMI GARDENS | SW 72ND ST TO SW 62ND AVE EXISTING

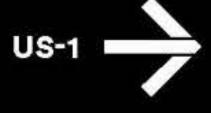


THE SOUTH MIAMIGARDENS | SW 72ND ST TO SW 62ND AVE PROPOSED





FRAMEWORK PLAN, THE UNDERLINE, MIAMI



DADELAND TRAIL CONNECT | SNAPPER CREEK EXPWY TO SW 88TH STREET EXISTING



DADELAND TRAIL CONNECT | SNAPPER CREEK EXPWY TO SW 88TH STREET PROPOSED





FRAMEWORK PLAN, THE UNDERLINE, MIAMI



JAMES CORNER FIELD OPERATIONS

HEALTH IMPACTS

- Over 50% of Miami-Dade County residents don't exercise 20 minutes/day
- Car-centric design
- Walk, bike, take transit, it's good for your health
- Exercise decreases risk of major disease
- Incorporating Active Design Principles into standards & requirements for adjacent development

The Underline

What we have done What we need to do



ACCOMPLISHMENTS Incorporated 501C3 non-profit Jan. 2014

Master Plan Cost Estimate Economic Impact Study Management & Maintenance Plan NEPA Compliance Design Phase 1 Brickell

BUILD THE UNDERLINE First phase – Brickell Backyard

\$7.250 Million for construction raised: Miami-Dade County \$3 Million State of Florida \$2 Million City of Miami \$1 Million FDOT \$1 Million Knight Foundation \$250,000

BUILD THE UNDERLINE Additional commitments

CITY OF MIAMI Up to \$50 Million from park impact fees from nearby development

GABLES STATION DEVELOPER Will build 1/3 mile in Coral Gables

TRANSIT ORIENTED DEVELOPMENT Douglas Road, Coconut Grove and South Miami Stations

SOUTH MIAMI HOSPITAL PARK

EXHIBIT P_PH1 Scope of Work Diagram

UNDERLINE PHASE 1 MIAMI RIVER ST TO SW13TH ST- \$7.2 BUDGET

- 6 ACRE PROJECT AREA
- 261,954 SQ FT
- 2,549 LF BIKE PATH OR 0.5 MILES
- **4 RE-DESIGNED INTERSECTIONS**

TOTAL BUDGET = \$9.9M*

BASE BUDGET OF \$7.2

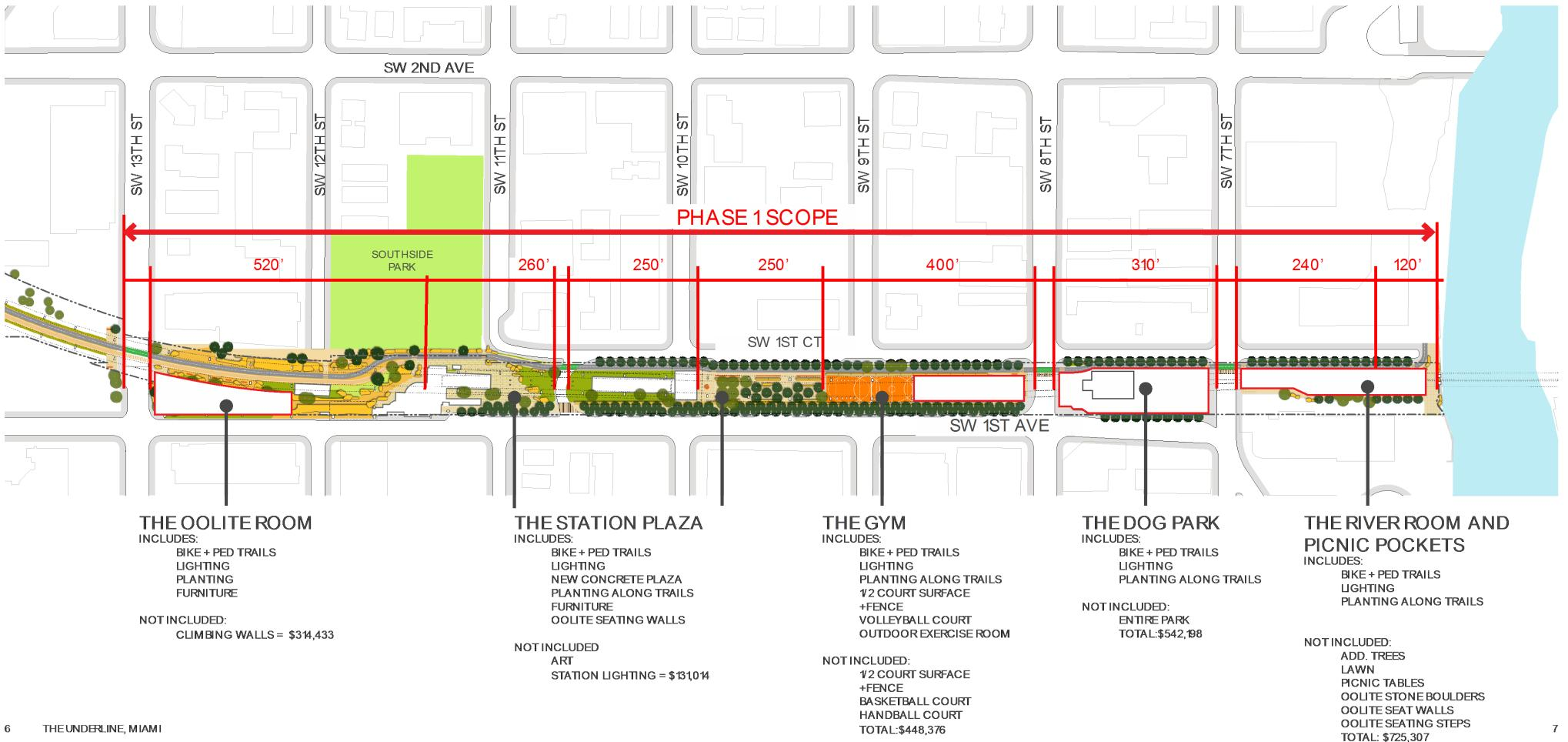
ADDITIONAL BUDGET REQUIRED= \$2.7 M*

*COSTS INCLUDE ALL MARK-UPS

- BIKE +PED ASPHALT PATHS W/ SHOULDER +MARKINGS
- + OOLITE STONE STRIP • ALL COLUMN + PATH SIGNAGE & GRAPHICS
- ALL PATH LIGHTING (2 POLES EVERY 40')

- CRETE)

- BENCHES (34)
- DRINKING WATER FOUNTAINS (4)



BUDGET OF \$7.2* INCLUDES=

- UP-LIGHTING FOR COLUMNS WITH SIGNAGE
- ALL INTERSECTION ELEMENTS
- INTERSECTION PLAZA PAVING (ASSUME CON-
- NEW STATION PLAZA PAVING (CONCRETE)
- ALL SIDEWALK ADJUSTMENTS AT SW1ST CT
 - AND SW1ST AVE
- BIKE PARKING (30)

- TRASH RECEPTACLES (12)
- BIKE REPAIR STATIONS (2)
- ALL TREES AND PLANTING ALONG PATH AND SIDEWALK
- HALF OF GYM WITH VOLLEYBALL COURT AND OUTDOOR EXERCISE AREA ONLY
- OOLITE SEAT WALLS
- REQUIRED UTILITIES
- NEW TRAFFIC SIGNAL AT SW8TH ST

*COSTS INCLUDE ALL MARK-UPS

FUNDING & USES

TEN-MILE TRAIL \$80 MILLION 75% public grants, 25% private

36 INTERSECTION IMPROVEMENTS \$20 MILLION 100% public grants

THREE MILES OF DESTINATION PARKS \$20 MILLION 100% private



CREATE VALUE & ROI

- \$3 Billion pipeline of new development near corridor

construction

completion

- \$170 million in total economic output during
- years
- \$450-\$600 million incremental assessed value \$180-\$260 million in new tax revenue over 20

- \$50 million in economic activity annually after
- 1,400 jobs from construction & operations

#TRANSFORM MIAMI

MIAMI SPENDS LESS ON PARKS THAN PEERS \$80 per resident/yr vs. \$160/resident in San Jose, New York, LA, Austin

URBAN AMENITIES ATTRACT BUSINESS & TALENT

Quality of life assets including parks and cultural attractions attract high-impact industries and Information tech and creative design workers

COMPARABLE PROJECTS





COMPARABLE

Atlanta Beltline Total Beltline: 22 miles planned, 6 miles built Transforming Atlanta "A Soulless Parking Lot" \$3 billion investment, 1 Million+ users/year **\$14 Million/mile**

Chicago 606 **Total 606: 2.7 miles** Opening day: 50,000 people attended \$35 Million/mile

Indianapolis Cultural Trail **Total Cultural Trail: 8 miles 30' wide \$865** *Million economic impact* 11,000 jobs **\$8 Million/Mile**

The Underline THANK YOU!

www.theunderline.org @theunderlinemia

#transformmiami
#underlinemiami
#biketheunderline
#lovetheunderline