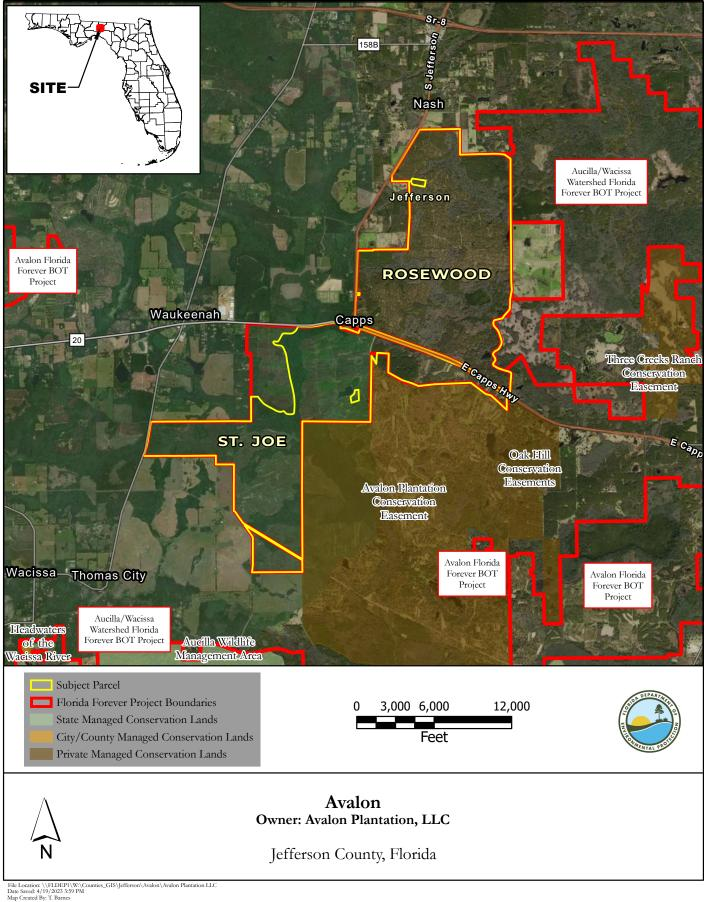


Date Saved: 4/19/2023 3:59 F Map Created By: T. Barnes

ATTACHMENT 4 PAGE 1



Attorne

OPTION AGREEMENT FOR SALE AND PURCHASE Date:

WHEREAS, Avalon Plantation, LLC, a Georgia limited liability company, is/are the owner(s) in fee simple absolute of certain lands in Jefferson County, Florida more particularly described below; and

WHEREAS, the owner(s) intend(s) that the conservation values of the referenced property be preserved and maintained by the continuation of land use patterns existing at the time of this grant that do not significantly impair or interfere with the property's conservation values; and

WHEREAS, the owner(s) further intend(s), as owner(s) of the property described in this Option Agreement, to convey to the Board of Trustees of the Internal Improvement Trust Fund of the State of Florida the right to preserve and protect the conservation values of the referenced property in perpetuity; and

WHEREAS, the Board of Trustees of the Internal Improvement Trust Fund of the State of Florida is authorized to acquire conservation easements for the purpose of protecting natural, scenic or open space values of real property, assuring its availability for agricultural, forest, recreational or open space use, protecting natural resources, maintaining or enhancing air or water quality, or preserving sites or properties of historical, architectural, archaeological or cultural significance; and

WHEREAS, the Board of Trustees of the Internal Improvement Trust Fund of the State of Florida desires to honor the intentions of the owners to preserve and protect in perpetuity the conservation values of the property for the benefit of this generation, the generations to come and the people of the State of Florida, pursuant to section 704.06, Florida Statutes;

NOW, THEREFORE:

THIS AGREEMENT is made this ______ day of ______, 2023, between AVALON PLANTATION, LLC, a Georgia limited liability company, whose address is 133 Luckie Street, Atlanta, Georgia, 30303, as "Seller" and the BOARD OF TRUSTEES OF THE INTERNAL IMPROVEMENT TRUST FUND OF THE STATE OF FLORIDA ("Trustees"), whose address is Florida Department of Environmental Protection, Division of State Lands, 3900 Commonwealth Blvd., Mail Station 115, Tallahassee, Florida 32399-3000, as "Buyer". Buyer's agent in all matters shall be the Division of State Lands of the Florida Department of Environmental Protection ("DSL").

1. <u>GRANT OF OPTION</u>. Seller hereby grants to Buyer the exclusive option to purchase a perpetual conservation easement (the "Easement") in the real property located in Jefferson County, Florida, described in Exhibit "A", (the "Property"), in accordance with the provisions of this Agreement. This Option Agreement becomes legally binding on execution of this Agreement, but exercise of the option is subject to approval by Buyer and is effective only if DSL gives written notice of exercise to Seller.

2. <u>OPTION TERMS</u>. The consideration for the option granted by this Agreement is \$100.00 ("Option Payment"). Upon execution of this Option Agreement by DSL, DSL will apply to the Chief Financial Officer for a state warrant in the amount of the Option Payment, which, will be forwarded to the escrow agent to hold for the benefit of Seller. The Option Payment is non-refundable such that Seller shall be entitled to retain the Option Payment regardless of whether Buyer exercises the Option; Provided, however, the Option Payment shall be credited toward the purchase price at closing if Buyer timely exercises the option as discussed below. The option may be exercised during the period beginning with Buyer's approval of this Agreement at a regularly scheduled meeting of the Governor and Cabinet sitting as the Trustees and ending 120 days after Buyer's approval of this Agreement ("Option Expiration Date"), unless extended by other provisions of this Agreement. If Buyer's funds in the amount of the purchase price (as hereinafter defined in paragraph 3.A.) are not available by the Option Expiration Date the period of exercise of the option may be extended until such funds become available, not to exceed 60 days after the Option Expiration Date, by written notice to Seller. If Buyer's funds are not available at the end of the 60-day extension, then this Agreement shall terminate and neither party shall have further obligations under the provisions of this Agreement. If Buyer does not exercise its option by the Option Expiration Date, as extended if applicable, then the escrow agent is directed to

release and disburse the Option Payment to Seller the following day. If Buyer does timely exercise its option, then escrow agent shall credit the Option Payment toward the purchase price paid by Buyer at closing.

3.A. <u>PURCHASE PRICE</u>. The purchase price for the Easement is FOUR MILLION THREE HUNDRED TWO THOUSAND EIGHT HUNDRED FIFTY AND NO/100 DOLLARS (\$4,302,850) ("Initial Purchase Price") which, after credit for the Option Payment, will be paid at closing. Seller hereby authorizes Buyer to issue a state warrant for the Purchase Price directly to an escrow agent who is authorized by law to receive such payment, and who is acceptable to Buyer, and to require the escrow agent to pay Seller's expenses of sale. The Initial Purchase Price is subject to adjustment in accordance with paragraph 3.B. This Agreement is contingent upon approval of the Final Adjusted Purchase Price, hereinafter defined, by Buyer and upon confirmation that the Final Adjusted Purchase Price is not in excess of the maximum value of the Easement as determined in accordance with Section 253.025, Florida Statutes ("DSL Approved Value"). The determination of the DSL Approved Value and the Final Adjusted Purchase Price can only be made after the completion and DSL's approval of the survey required in paragraph 5.

3.B. <u>ADJUSTMENT OF PURCHASE PRICE</u>. If, prior to closing, DSL determines that the Initial Purchase Price exceeds the DSL Approved Value of the Easement, the Initial Purchase Price will be reduced to the DSL Approved Value of the Easement (herein the "Final Adjusted Purchase Price"). If the Final Adjusted Purchase Price is less than 98% of the Initial Purchase Price because of the adjustment provided for in this paragraph 3.B., Seller shall, in Seller's sole discretion, have the right to terminate this Agreement and neither party shall have any further obligations under this Agreement. If Seller elects to terminate this Agreement, Seller's receipt of written notice to DSL of Seller's election to terminate this Agreement within 10 days after Seller's receipt of written notice from DSL of the Final Adjusted Purchase Price. If Seller fails to give Buyer a written notice of terminate this Agreement based upon a reduction in the Initial Purchase Price pursuant to the provisions of this paragraph 3.B. The Final Adjusted Purchase Price as calculated in this paragraph 3.B. is subject to further adjustment in accordance with the provisions of this Agreement. The Initial Purchase Price and the Final Adjusted Purchase Price, whichever is applicable depending on whether or not an adjustment has occurred under the provisions of this paragraph 3.B. are hereinafter referred to as the "Purchase Price".

4.A. <u>ENVIRONMENTAL SITE ASSESSMENT</u>. Buyer, prior to the exercise of the option and at its sole cost and expense, may conduct an environmental site assessment of the Property to determine the existence and extent, if any, of any Hazardous Materials on the Property. Subject to the terms of paragraph 4.B, if further investigations, testing, monitoring or environmental site assessments are required by DSL to determine the existence or extent of Hazardous Materials on the Property, Buyer, at its sole option may elect to extend the Option Expiration Date to conduct such procedures at the Buyer's sole cost and expense. Seller reserves the right to be present, itself or through its employees, agents or other representatives, at the Property for any and all such investigations, testing, monitoring, or assessments. For purposes of this Agreement "Hazardous Materials" shall mean any hazardous or toxic substance, material or waste of any kind or any other substance which is regulated by any Environmental Law (as hereinafter defined in paragraph 4.B.).

4.B. HAZARDOUS MATERIALS. If the environmental site assessment provided for in paragraph 4.A. confirms the presence of Hazardous Materials on the Property, either party, at its sole option, may elect to terminate this Agreement and neither party shall have any further obligations under this Agreement. Should neither party elect not to terminate this Agreement, Seller shall, at Seller's sole cost and expense and prior to the exercise of the option and closing, promptly commence and diligently pursue any assessment, clean up and monitoring of the Property necessary to bring the Property into full compliance with Environmental Law. "Environmental Law" shall mean all federal, state and local laws, including statutes, regulations, ordinances, codes, rules, judgments, orders, decrees, permits, concessions, grants, franchises, licenses, agreements and other governmental restrictions relating to the protection of the environment or human health, welfare or safety, or to the emission, discharge, seepage, release or threatened release of any contaminant, solid waste, hazardous waste, pollutant, irritant, petroleum product, waste product, radioactive material, flammable or corrosive substance, carcinogen, explosive, polychlorinated biphenyl, asbestos, hazardous or toxic substance, material or waste of any kind into the environment, including, without limitation, ambient air, surface water, ground water, or land including, but not limited to, the Federal Solid Waste Disposal Act, the Federal Clean Air Act, the Federal Clean Water Act, the Federal Resource and Conservation and Recovery Act of 1976, the Hazardous and Solid Waste Amendments of 1984, the Federal Comprehensive Environmental Response, Compensation and Liability Act of 1980, the Federal Superfund Amendments and Reauthorization Act of 1986, Chapters 161, 253, 373, 376 and 403, Florida Statutes, Rules of the U.S. Environmental Protection Agency, Rules of the Florida Department of Environmental Protection, and the rules of the Florida water management districts now or at any time hereafter in effect.

Page 2 of 12

BLA# 328723 – Avalon Plantation, LLC (Rosewood) Project Name: Avalon Further, if neither party elects to terminate this Agreement as provided above, Seller shall indemnify and save harmless and defend Buyer, its officers, servants, agents and employees from and against any and all claims, suits, actions, damages, liabilities, expenditures or causes of action of whatsoever kind arising from Hazardous Materials placed on the Property prior to closing whether the Hazardous Materials are discovered prior to or after closing. Seller shall defend, at Seller's sole cost and expense, any legal action, claim or proceeding instituted by any person against Buyer as a result of any claim, suit, or cause of action for injuries to body, life, limb or property for which Hazardous Materials placed on the Property prior to closing are alleged to be a contributing legal cause. Seller shall save Buyer harmless from and against all judgments, orders, decrees, attorney's fees, costs, expenses and liabilities in and about any such claim, suit, investigation or defense thereof, which may be entered, incurred or assessed as a result of the foregoing. If Hazardous Materials placed on the Property prior to closing are discovered after closing, Seller shall remain obligated hereunder, with such obligation to survive the closing and delivery and recording of the deed described in paragraph 8. of this Agreement, to diligently pursue and accomplish the clean-up of Hazardous Materials in a manner consistent with all applicable Environmental Laws and at Seller's sole cost and expense. However, should the estimated cost to Seller of clean-up of Hazardous Materials exceed a sum which is equal to 2% of the Initial Purchase Price as stated in paragraph 3.A. Seller may elect to terminate this Agreement and neither party shall have any further obligations under this Agreement.

Any limitation herein on Seller's contractual obligation to indemnify Buyer as specified in this paragraph 4.B. shall not be construed to limit Seller's legal liability under any Environmental Law for Hazardous Materials located on the Property or to limit Buyer's legal and equitable remedies against Seller under any Environmental Law for Hazardous Materials located on the Property.

5. <u>SURVEY</u>. Buyer may have the Property surveyed at its expense. If the survey ("Survey"), certified by professional surveyor and mapper licensed by the State of Florida, shows any reduction in acreage from the appraised acreage to the surveyed acreage, any encroachment on the Property or that improvements intended to be located on the Property encroach on the land of others, the same shall be treated as a title defect.

6. <u>TITLE INSURANCE</u>. Buyer may provide a marketable title insurance commitment, to be followed by an owner's marketable title insurance policy (ALTA Form "B" with Florida revisions) from a title insurance company approved by DSL, insuring marketable title to the Property in the amount of the Purchase Price at Buyer's expense.

7. <u>DEFECTS IN TITLE</u>. If the title insurance commitment or Survey furnished pursuant to this Agreement discloses any defects in title which are not acceptable to Buyer, Seller shall, within 90 days after notice from Buyer, remove said defects in title. Seller agrees to use diligent effort to correct the defects in title within the time provided therefor (except that Seller shall not be required to bring any lawsuits to eliminate defects in title). If Seller is unsuccessful in removing the title defects within said time, Buyer shall have the option to either: (a) accept the title as it then is with no reduction in the Purchase Price, (b) extend the amount of time Seller has to remove the defects in title, (c) cut out the affected portion of the Property and reduce the Purchase Price by an amount equal to the product of the Purchase Price per acre for the acres being cut out, multiplied by the acreage cut out, or (d) terminate this Agreement, thereupon releasing Buyer and Seller from all further obligations under this Agreement. If Seller fails to make a diligent effort to remove the title defects, Seller shall be in default and the provisions of paragraph 17 of this Agreement shall apply.

8. <u>INTEREST CONVEYED</u>. At closing, Seller shall execute and deliver to Buyer a perpetual, enforceable conservation easement in substantially the same form as attached hereto as Exhibit "B", free and clear of all liens, reservations, restrictions, easements, leases, tenancies and other encumbrances, except for those that are acceptable encumbrances in the sole discretion of Buyer and do not impair the marketability of the title to the Easement, and the lien of ad valorem taxes for the year of closing that are not yet due and payable.

8.1 <u>SUBORDINATION</u>. If at the time of conveyance of the Easement, the Property is subject to a mortgage or other liens and encumbrances not accepted by Buyer and Seller elects to subordinate the such encumbrances rather than satisfy them at closing, Seller shall obtain the agreement of the holder of such encumbrances, by separate instrument that will be recorded immediately after the Easement, to subordinate its rights in the Property to the Easement to the extent necessary to permit the Buyer to enforce the purpose of the Easement in perpetuity and to prevent any modification or extinguishment of the Easement by the exercise of any superior rights of the holder. The priority of any existing mortgage with respect to any valid claim on the part of the mortgage holder to the proceeds of any sale, condemnation proceedings, or insurance or to the leases, rents, and profits of the Property shall not be affected by the Easement, and any lien that may be created by Buyer's exercise of any of its rights under this Option Agreement Page 3 of 12

BLA# 328723 – Avalon Plantation, LLC (Rosewood) Project Name: Avalon or by Buyer's rights under the provisions of the Easement shall be junior to any such existing mortgage. Upon request, Buyer agrees to subordinate its rights under this Option Agreement and the Easement to the rights of any future mortgage holders or beneficiaries of deeds of trust to the proceeds, leases, rents, and profits described above and likewise to subordinate its rights under any lien and to execute any documents required with respect to such subordination, except that the priority of any lien created by Buyer's exercise of any of its rights under this Option Agreement or Buyer's rights under the provisions of the Easement prior to the creation of a mortgage or deed of trust shall not be affected thereby, nor shall this Option Agreement or the Easement be subordinated in any other respect.

9. <u>PREPARATION OF CLOSING DOCUMENTS</u>. Upon execution of this Agreement, Seller shall submit to Buyer a properly completed and executed beneficial interest affidavit and disclosure statement as required by Sections 286.23, 375.031(1) and 380.08(2), Florida Statutes. Buyer shall prepare the easement described in paragraph 8 of this Agreement, Buyer's and Seller's closing statements and the title, possession and lien affidavit certified to Buyer and title insurer and an environmental affidavit on DSL forms provided by DSL.

9.1 <u>BASELINE DOCUMENTATION.</u> Buyer shall prepare baseline documentation adequately documenting the condition of the Property at the date of closing. Seller shall have an opportunity to review and comment on the baseline documentation. The cost of the baseline documentation shall be borne by Buyer. If the form of conservation easement provides for use of a management plan, the management plan shall be prepared as a part of the baseline documentation and the cost therefor absorbed in the same manner the cost of the baseline documentation is absorbed.

10. <u>DSL REVIEW FOR CLOSING</u>. DSL will approve or reject each item required for closing under this Agreement. If DSL rejects an item for closing which was submitted by the Seller, Seller will have 30 days thereafter to remove and resubmit any rejected item. If Seller fails to timely deliver any items required of Seller, or DSL rejects any item after delivery, the Option Expiration Date shall be extended until DSL approves Seller's documents or until Buyer elects to terminate the Agreement.

11. <u>EXPENSES</u>. Seller will pay the documentary revenue stamp tax and all other taxes or costs associated with the conveyance, including the cost of recording the Easement described in paragraph 8. of this Agreement and any other recordable instruments that DSL deems necessary to assure good and marketable title to the Easement.

12. <u>TAXES AND ASSESSMENTS</u>. At closing, Seller shall satisfy all real estate taxes and assessments that are a lien against the Property. Ad valorem taxes on the Property and any assessments on the Property for the year of closing and for all subsequent years shall be and remain the expense of Seller.

13. <u>CLOSING PLACE AND DATE</u>. The closing shall be on or before 15 days after Buyer exercises the option; provided, however, that if a defect exists in the title to the Property, title commitment, Survey, environmental site assessment, or any documents required to be provided or completed and executed, the closing shall occur either on the original closing date or within 60 days after receipt of documentation removing the defects, whichever is later. Buyer shall set the date, time and place of closing.

14. <u>RISK OF LOSS AND CONDITION OF PROPERTY</u>. Seller assumes all risk of loss or damage to the Property and warrants that the conservation easement shall be transferred and conveyed to Buyer in the same or essentially the same condition as of the date of Seller's execution of this Agreement, ordinary wear and tear excepted. If the condition of the Property is altered, by an act of God or other natural force beyond the control of Seller, however, Buyer may elect, at its sole option, to terminate this Agreement and neither party shall have any further obligations under this Agreement. Seller represents and warrants that there are no parties other than Seller in occupancy or possession of any part of the Property. Seller warrants that there are no facts known to Seller materially affecting the value of the conservation easement or the Property that are not readily observable by Buyer or which have not been disclosed to Buyer. Seller warrants that any billboards on the property shall be removed prior to closing.

Seller agrees to clean up and remove all abandoned personal property, refuse, garbage, junk, rubbish, trash and debris (hereafter, "trash and debris") from the Property to the satisfaction of DSL prior to the exercise of the option by Buyer. If the Seller does not remove all trash and debris from the Property prior to closing, Buyer at its sole option, may elect to: (a) deduct the expense necessary to remove trash and debris from the Seller's proceeds of sale up to but not to exceed 5% of the Initial Purchase Price and proceed to close, with the Buyer incurring any additional expenses necessary to remove all trash and debris from the Property subsequent to closing, (b) extend the amount of time the Seller has to remove all trash and debris from the Property, (c) terminate this Agreement, and neither party shall have any further obligations under the Agreement.

15. <u>RIGHT TO ENTER PROPERTY AND POSSESSION</u>. Seller agrees that from the date this Agreement is executed by Seller, Buyer and its agents, upon reasonable notice, shall have the right to enter the Property for all lawful purposes in connection with this Agreement.

16. <u>ACCESS</u>. Seller warrants that there is legal and practical ingress and egress for the Property over public roads or valid, recorded easements for the use and benefit of and as an appurtenance to the Property.

17. <u>DEFAULT</u>. If Seller defaults under this Agreement, Buyer may waive the default and proceed to closing, seek specific performance, or refuse to close and elect to receive the return of any money paid, each without waiving any action for damages, or any other remedy permitted by law or in equity resulting from Seller's default.

18. <u>BROKERS</u>. Seller warrants that no persons, firms, corporations or other entities are entitled to a real estate commission or other fees as a result of this Agreement or subsequent closing, except as accurately disclosed on the disclosure statement required in paragraph 9. Seller shall indemnify and hold Buyer harmless from any and all such claims, whether disclosed or undisclosed.

19. <u>RECORDING</u>. Buyer may record this Agreement, or notice of it, in the appropriate county or counties.

20. <u>ASSIGNMENT</u>. This Agreement may be assigned by Buyer, in which event Buyer will provide written notice of assignment to Seller. Seller may not assign this Agreement without the prior written consent of Buyer.

21. TIME. Time is of essence with regard to all dates or times set forth in this Agreement.

22. <u>SEVERABILITY</u>. If any of the provisions of this Agreement are deemed to be unenforceable and the unenforceability of said provisions does not adversely affect the purpose and intent of this Agreement, in Buyer's sole discretion, the enforceability of the remaining provisions of this Agreement shall not be affected.

23. <u>SUCCESSORS IN INTEREST</u>. This Agreement shall bind and inure to the benefit of Seller and Buyer and their respective heirs, legal representatives and successors. Whenever used, the singular shall include the plural and one gender shall include all genders.

ENTIRE AGREEMENT. This Agreement contains the entire agreement between the parties pertaining to 24. the subject matter contained in it and supersedes all prior and contemporaneous agreements, representations and understandings of the parties. No supplement, modification or amendment to this Agreement shall be binding unless executed in writing by the parties. Notwithstanding the foregoing, the parties acknowledge that the legal description contained in Exhibit "A" was prepared based upon historic chain of title information, without the benefit of a current survey of the Property. The parties agree that if, in the opinion of DSL, it becomes necessary to amend the legal description of the Property to correct errors, to more properly describe the Property, to cut out portions of the Property affected by title defects unacceptable to Buyer or which cannot be timely cured by the Seller, or to otherwise revise the legal description of the Property, the legal description to be used in the Survey (if any) and in the closing instruments required by this Agreement shall be revised by or at the direction of DSL, and shall be subject to the final approval of DSL. Anything to the contrary hereinabove notwithstanding, such a revision of the legal description of the Property shall not require a written amendment to this Agreement. In such event, the Seller's execution and delivery of the closing instruments containing the revised legal description and the Buyer's acceptance of said instruments and of the final Survey (if any) containing the revised legal description shall constitute a full and complete ratification and acceptance of the revised legal description of the Property by the parties.

Seller acknowledges that the Trustees have made various delegations of power for the purpose of land acquisition, and not all representatives of the Trustees or the DSL have authority to act in all situations. Consequently, this Agreement may be terminated by the Trustees pursuant to any provision therefor contained in this Agreement only in writing signed by the person or persons who signed this Agreement on behalf of the Trustees or that person's successor.

25. <u>WAIVER</u>. Failure of Buyer to insist upon strict performance of any covenant or condition of this Agreement, or to exercise any right herein contained, shall not be construed as a waiver or relinquishment for the future of any such covenant, condition or right; but the same shall remain in full force and effect.

26. <u>AGREEMENT EFFECTIVE</u>. This Agreement or any modification, amendment or alteration thereto, shall not be effective or binding upon any of the parties hereto until it has been executed by all of the parties hereto and approved by or on behalf of the Board of Trustees of the Internal Improvement Trust Fund of the State of Florida.

27. <u>COUNTERPARTS</u>. This Agreement may be executed in one or more counterparts, but all such counterparts, when duly executed, shall constitute one and the same Agreement.

28. <u>ADDENDUM</u>. Any addendum attached hereto that is signed by the parties shall be deemed a part of this Agreement.

29. <u>NOTICE</u>. Whenever either party desires or is required to give notice unto the other, it must be given by written notice, and either delivered personally, transmitted via facsimile transmission, mailed postage prepaid, or sent by overnight courier to the appropriate address indicated on the first page of this Agreement, or such other address as is designated in writing by a party to this Agreement.

30. <u>CERTIFICATION REGARDING TERRORISM</u>. Seller hereby certifies that to the best of Seller's knowledge, after making all appropriate inquiries, Seller is in compliance with, and shall use all funds derived from the sale of the Property in compliance with all applicable anti-terrorism laws, regulations, rules and executive orders, including but not limited to, the USA Patriot Act of 2001, 18 U.S.C. sections 2339A-C, and U.S. Presidential Executive Orders 12947 and 13224.

31. <u>SURVIVAL</u>. The covenants, warranties, representations, indemnities and undertakings of Seller set forth in this Agreement shall survive the closing and the delivery and recording of the easement described in paragraph 8. of this Agreement.

IF THIS INSTRUMENT IS NOT EXECUTED BY THE SELLER, ON OR BEFORE **APRIL 24, 2023**, BUYER SHALL BE UNDER NO OBLIGATION TO ACCEPT THIS INSTRUMENT. BUYER'S EXECUTION OF THIS INSTRUMENT IS SUBJECT TO APPROVAL BY THE BOARD OF TRUSTEES OF THE INTERNAL IMPROVEMENT TRUST FUND OF THE STATE OF FLORIDA. THE EXERCISE OF THE OPTION PROVIDED FOR HEREIN IS SUBJECT TO: (1) CONFIRMATION THAT THE PURCHASE PRICE IS NOT IN EXCESS OF THE DSL APPROVED VALUE OF THE PROPERTY, AND (2) DSL APPROVAL OF ALL DOCUMENTS TO BE FURNISHED HEREUNDER. THE STATE OF FLORIDA'S PERFORMANCE AND OBLIGATION TO PAY UNDER THIS AGREEMENT IS CONTINGENT UPON AN ANNUAL APPROPRIATION BY THE LEGISLATURE AND UPON THE FUNDING OF THE APPROPRIATION THROUGH THE ISSUANCE OF FLORIDA FOREVER REVENUE BONDS BY THE STATE OF FLORIDA OR OTHER FUNDING AS PROVIDED BY THE LEGISLATURE.

THIS IS INTENDED TO BE A LEGALLY BINDING AGREEMENT WHEN DULY EXECUTED. IF NOT FULLY UNDERSTOOD, SEEK THE ADVICE OF AN ATTORNEY PRIOR TO SIGNING.

[SIGNATURE PAGE TO FOLLOW]

Page 6 of 12

SELLER

AVALON PLANTATION, LLC, A Georgia limited liability company

Printed Name / Title David K. Withers/CFO

4/21/2023 Date signed by Seller

Phone No.

Margaret Bear Printed Name of Witness

anolter willitms Witness as to Seller

Andrea

Printed Name of Witnes

STATE OF _____

COUNTY OF

The foregoing instrument was acknowledged before me by means of [X] physical presence or [] online notarization this 215^{+} day of $April ______$, 2023 by 121440 with vers _______. Such person(s) (Notary Public must check applicable box):

is/are personally known to me. produced a current driver license(s) produced

(NOTARY PUBLIC SEAL)

DANETTE LYNN VAUGHAN Notary Public - State of Georgia Forsyth County My Commission Expires Jan 27, 2026

cense(s).	
25	identification.
061	1
1 Jal de	a la
N NIX INT	
Pro Or	1400
Notary Public	0
	1 Manalacia

Printed, Typed or Stamped Name of

Notary Public)

Commission No.:

My Commission Expires: 1/27

2026

Page 7 of 12

BUYER

BY:

BOARD OF TRUSTEES OF THE INTERNAL IMPROVEMENT TRUST FUND OF THE STATE OF FLORIDA

BY DIVISION OF STATE LANDS OF THE STATE OF FLORIDA DEPARTMENT OF ENVIRONMENTAL PROTECTION

Witness as to Buyer

NAME: Callie DeHaven AS ITS: Director, Division of State Lands

Printed Name of Witness

Witness as to Buyer

Date signed by Buyer

Printed Name of Witness

Approved as to Form and Legality

By:

Date:

STATE OF FLORIDA

COUNTY OF LEON

The foregoing instrument was acknowledged before me by means of [] physical presence or [] online notarization this _____ day of _____, 20___ by Callie DeHaven, Director, Division of State Lands, the State of Florida Department of Environmental Protection, as agent for and on behalf of the Board of Trustees of the Internal Improvement Trust Fund of the State of Florida. She is personally known to me.

(NOTARY PUBLIC SEAL)

Notary Public

(Printed, Typed or Stamped Name of Notary Public)

Commission No.:

My Commission Expires:

Page 8 of 12

EXHIBIT "A" LEGAL DESCRIPTION OF PROPERTY

EXHIBIT A

The Land referred to herein below is situated in the County of Jefferson, State of Florida, and is described as follows:

Begin at an iron rod marking the Southeast comer of the Northwest quarter of Section 35, Township 1 North, Range 4 East, Jefferson County, Florida, and run South 89 degrees 32 minutes, 38 seconds West, along the South boundary of the Southeast Quarter of the Northwest Quarter of said Section 35, 709.80 feet to a point, thence South 84 degrees 25 minutes 09 seconds East, 713.09 feet to a point on the East boundary of the Southwest Quarter of said Section 35, thence North 00 degrees 03 minutes 15 seconds East, along the East boundary of the Southwest Quarter of said Section 35, 75.00 feet to the POINT OF BEGINNING.

AND

8EGIN at the Southwest Corner of the Northeast Quarter of Section 2, Township 1 South, Range 4 East, Jefferson County, Florida and run North 01 degrees 54 minutes 35 seconds East 1298.31 feet to the Southwest corner of the Northwest Quarter of the Northeast Quarter of said Section 2, thence North 01 degrees 49 minutes 25 seconds East 1298.22 feet to the Northwest corner of the Northeast Quarter of said Section 2, thence North 00 degrees 03 minutes 14 seconds East 2666.96 feet to the Northwest corner of the Southeast Quarter of Section 35, Township 1 North, Range 4 East, thence South 89 degrees 32 minutes 38 seconds West 1418.48 feet to the Southwest corner of the Southeast Quarter of the Northwest Quarter of said Section 35, thence North 00 degrees 48 minutes 37 seconds West, along the West line of said Southeast Quarter of the Northwest Quarter of Section 35, 419.31 feet to a point on the East right of way line of U.S. Highway 19 (State Road 57), thence North 31 degrees 21 minutes 46 seconds East, along said right of way line, 4014.04 feet to a point, said point being on a curve concave to the West, thence run along said right of way line and curve having a radius of 5797.65 feet, through a central angle of 01 degrees 45 minutes 14 seconds, for an arc distance of 177.47 feet, chord of said arc being North 30 degrees 29 minutes 09 seconds East 177.47 feet to a point on the North boundary of the South Half of the Southeast Quarter of Section 26, Township 1 North, Range 4 East, thence leaving said right of way line, run North 89 degrees 46 minutes 40 seconds East, along North boundary of the South Half of the Southeast Quarter of said Section 26, and the North boundary of the Southwest Quarter of the Southwest Quarter of Section 25, 3055.14 feet to the Northeast comer of the Southwest Quarter of the Southwest Quarter of Section 25, thence South 00 degrees 06 minutes 29 seconds East, along the East boundary of the Southwest Quarter of the Southwest Quarter of Section 25 and the East boundary of the Northwest Quarter of the Northwest Quarter of Section 36, 1989.97 feet to the Southeast corner of the North Half of the Northwest Quarter of the Northwest Quarter of said Section 36, thence North 89 degrees 09 minutes 45 seconds East, along the North line of the Southwest Quarter of the Northeast Quarter of the Northwest Quarter of Section 36, 710.35 feet to the Northeast corner of the Southwest Quarter of the Northeast Quarter of the Northwest Quarter of said Section 36, thence North 00 degrees 30 minutes 27 seconds West, along the West line of the Northeast Quarter of the Northeast Quarter of the Northwest Quarter of said Section 36, 62.99 feet to a point in the centerline of County Graded W.P.A. Road, thence run along the centerline of said W.P.A. Road as follows: North 89 degrees 44 minutes 24 seconds East 637.40 feet to a point, thence North 88 degrees 59 minutes 40 seconds East 377.69 feet to

Avalon Avalon Plantation, LLC (Rosewood) Jefferson County Page 1 of 4

BLA# 328723 - Avalon Plantation, LLC (Rosewood) Project Name: Avalon Page 9 of 12

a point, thence North 89 degrees 07 minutes 15 seconds East 162,21 feet to a point, thence North 89 degrees 48 minutes 41 seconds East 202.39 feet to a point, thence South 89 degrees 08 minutes 15 seconds East 150.70 feet to a point, thence South 88 degrees 18 minutes 10 seconds East 170.89 feet to a point, thence South 86 degrees 17 minutes 03 seconds East 110.81 feet to a point, thence South 85 degrees 09 minutes 06 seconds East 185.58 feet to a point, thence South 85 degrees 18 minutes 48 seconds East 146.71 feet to a point, thence South 85 degrees 26 minutes 35 seconds East 579.65 feet to a point, thence South 75 degrees 46 minutes 32 seconds East 63.69 feet to a point, thence South 59 degrees 03 minutes 57 seconds East 51.04 feet to a point, thence South 54 degrees 29 minutes 00 seconds East 477.81 feet to a point, thence South 47 degrees 16 minutes 50 seconds East 79.18 feet to a point, thence South 21 degrees 18 minutes 58 seconds East 134.13 feet to a point, thence South 02 degrees 51 minutes 35 seconds East 103.68 feet to a point, thence South 00 degrees 11 minutes 05 seconds West 1124.50 feet to a point, thence South 01 degrees 35 minutes 28 seconds West 952.54 feet to a point, thence South 00 degrees 14 minutes 23 seconds East 962.51 feet to a point, thence South 00 degrees 27 minutes 26 seconds East 1524.11 feet to a point, thence South 00 degrees 28 minutes 28 seconds East 1146.11 feet to a point, thence South 00 degrees 18 minutes 15 seconds East 599.92 feet to a point, thence South 01 degrees 24 minutes 28 seconds East 291.50 feet to a point, thence South 01 degrees 10 minutes 04 seconds East 223,84 feet to a point, thence South 00 degrees 02 minutes 09 seconds West 497.01 feet to a point, thence South 00 degrees 16 minutes 29 seconds West 1257.77 feet to a point, thence South 01 degrees 10 minutes 25 seconds East 305.86 feet to a point, thence South 03 degrees 32 minutes 54 seconds East 493.79 feet to a point, thence South 01 degrees 32 minutes 09 seconds East 378.68 feet to a point, thence South 01 degrees 07 minutes 34 seconds West 143.85 feet to a point, thence South 08 degrees 22 minutes 13 seconds West 116.89 feet to a point, thence South 11 degrees 01 minutes 13 seconds West 503,93 feet to a point, thence South 07 degrees 02 minutes 02 seconds West 112.45 feet to a point, thence South 02 degrees 08 minutes 11 seconds West 284.75 feet to a point, thence South 01 degrees 30 minutes 11 seconds West 322.90 feet to a point, thence South 05 degrees 11 minutes 52 seconds West 125.32 feet to a point, thence South 18 degrees 47 minutes 32 seconds West 86.46 feet to a point, thence South 36 degrees 41 minutes 14 seconds West 84.98 feet to a point, thence South 40 degrees 38 minutes 34 seconds West 550.91 feet to a point, thence South 44 degrees 30 minutes 31 seconds West 98.10 feet to a point, thence South 60 degrees 18 minutes 03 seconds West 90.71 feet to a point, thence South 73 degrees 18 minutes 19 seconds West 105.84 feet to a point, thence South 77 degrees 02 minutes 59 seconds West 502.57 feet to a point, thence South 62 degrees 28 minutes 38 seconds West 65.13 feet to a point, thence South 34 degrees 27 minutes 46 seconds West 63.54 feet to a point, thence South 12 degrees 48 minutes 30 seconds West 110.55 feet to a point, thence South 00 degrees 05 minutes 32 seconds West 96.35 feet to a point, thence South 10 degrees 53 minutes 56 seconds East 76.81 feet to a point, thence South 24 degrees 57 minutes 38 seconds East 92.36 feet to a point, thence South 36 degrees 30 minutes 03 seconds East 106.08 feet to a point, thence South 43 degrees 06 minutes 07 seconds East 270.14 feet to a point, thence South 34 degrees 36 minutes 48 seconds East 116.62 feet to a point, thence South 25 degrees 56 minutes 06 seconds East 101.03 feet to a point, thence South 21 degrees 11 minutes 29 seconds East 127.36 feet to a point, thence South 17 degrees 34 minutes 11 seconds East 240.26 feet to a point, thence South 20 degrees 13 minutes 10 seconds East 193.13 feet to a point, thence South 15 degrees 06 minutes 18 seconds East 119.14 feet to a point, thence South 05 degrees 25 minutes 10 seconds East 145.11 feet to a point, thence South 04 degrees 06 minutes 07 seconds West 94.59 feet to a point, thence South 18 degrees 16 minutes 56 seconds West 93.08 feet to a point, thence South 27 degrees 47 minutes 30 seconds West 294.25 feet to a point, thence South 33 degrees 03 minutes 42 seconds West 92.12 feet to a point, thence South 48 degrees 34 minutes 20 seconds West 73.09 feet to a point, thence South 61

Avalon Avalon Plantation, LLC (Rosewood) Jefferson County Page 2 of 4

BLA# 328723 - Avalon Plantation, LLC (Rosewood) Project Name: Avalon Page 10 of 12

degrees 08 minutes 38 seconds West 254.98 feet to a point, thence South 49 degrees 42 minutes 52 second's West 92.13 feet to a point, thence South 37 degrees 00 minutes 00 seconds West 122.55 feet to a point, thence South 16 degrees 39 minutes 26 seconds West 91.31 feet to a point, thence South 16 degrees 31 minutes 47 seconds East 85.32 feet to a point, thence South 34 degrees 40 minutes 52 seconds East 226.76 feet to a point, thence South 21 degrees 23 minutes 30 seconds East 95.47 feet to a point, thence South 00 degrees 29 minutes 28 seconds West 93.31 feet to a point, thence South 24 degrees 21 minutes 44 seconds West 79.66 feet to a point, thence South 39 degrees 51 minutes 24 seconds West 161.08 feet to a point, thence South 28 degrees 30 minutes 27 seconds West 85.62 feet to a point, thence South 01 degrees 36 minutes 33 seconds West 60.43 feet to a point, thence South 25 degrees 06 minutes 36 seconds East 57.23 feet to a point, thence South 48 degrees 46 minutes 44 seconds East 76.26 feet to a point, thence South 59 degrees 30 minutes 29 seconds East 301.63 feet to a point, thence South 66 degrees 08 minutes 21 seconds East 165.01 feet to a point, thence South 71 degrees 19 minutes 45 seconds East 216.35 feet to a point, thence South 73 degrees 46 minutes 06 seconds East 242.56 feel to a point, thence South 74 degrees 07 minutes 16 seconds East 49.97 feet to a point, thence South 74 degrees 05 minutes 30 seconds East 208.70 feet to a point, thence South 71 degrees 43 minutes 48 seconds East 121.17 feel to a point, thence South 62 degrees 11 minutes 30 seconds East 65.61 feet to a point, thence South 42 degrees 58 minutes 54 seconds East 60.92 feet to a point, thence South 09 degrees 18 minutes 23 seconds East 77.55 feet to a point, thence South 03 degrees 37 minutes 50 seconds West 868.60 feet to a point, thence South 03 degrees 38 minutes 17 seconds West 400.48 feet to a point, thence South 02 degrees 50 minutes 49 seconds West 352.77 feet to a point on the North right of way line of U.S. Highway 27 & 19 (State Road 20), thence leaving the centerline of said County Graded W.P.A. Road run along the Northerly right of way line of U.S. Highway 27 & 19 (State Road 20) as follows: North 57 degrees 12 minutes 17 seconds West 3618.38 feet to a point, said point being on a curve concave to the South, thence run along said curve having a radius of 11364.32 feet, through a central angle of 13 degrees 13 minutes 35 seconds, for an arc length of 2623.39 feet, chord of said arc being North 63 degrees 49 minutes 04 seconds West 2617.54 feet to a point, thence North 70 degrees 25 minutes 52 seconds West 6402.39 feet to a point, thence North 86 degrees 20 minutes 19 seconds West 207.96 feet to a point, thence North 70 degrees 25 minutes 52 seconds West 16.17 feet to a point on the Loeb property as described in the Public Records of Jefferson County, Florida in Official Record Book 325, page 53, thence leaving said right of way line run North 22 degrees 43 minutes 16 seconds East, along the East boundary of said Loeb property, 62.73 feet to the Northeast corner of said Loeb property, thence North 65 degrees 14 minutes 04 seconds West, along the North boundary of said Loeb property, 418.97 feet to a point on the East right of way line of said U.S. Highway 19 (State Road 57), thence run along said right of way line as follows: North 02 degrees 02 minutes 57 seconds East 137.75 feet to a point, thence South 83 degrees 56 minutes 47 seconds East 9.87 feet to a point, thence North 01 degrees 54 minutes 08 seconds East 72.84 feet to a point, thence North 84 degrees 40 minutes 39 seconds West 9.68 feet to a point, thence North 02 degrees 02 minutes 57 seconds East 241.27 feet to a point, thence North 89 degrees 26 minutes 48 seconds East 9.94 feet to a point, thence North 03 degrees 29 minutes 10 seconds East 73.74 feet to a point, thence North 00 degrees 33 minutes 57 seconds West 258.24 feet to a point, thence North 02 degrees 02 minutes 57 seconds East 1000.13 feet to a point, thence South 87 degrees 57 minutes 03 seconds East 18.00 feet to a point, thence North 02 degrees 02 minutes 57 seconds East 437.64 feet to a point to the Southwest comer of the Linton property as described in said Public Records in Official Record Book 410 page 382 thence leaving said right of way line run South 87 degrees 57 minutes 03 seconds East 235.00 feet to the Southeast comer of said Linton property, thence North 02 degrees 03 minutes 00 seconds East 149.90 feet to the Northeast corner of said Linton property, thence North 87 degrees 57 minutes 03 seconds

Avalon Avalon Plantation, LLC (Rosewood) Jefferson County Page 3 of 4

BLA# 328723 - Avalon Plantation, LLC (Rosewood) Project Name: Avalon Page 11 of 12

West 235.00 feet to the Northwest comer of said Linton property, said point being on the East right of way line of said U.S. Highway 19 (State Road 57), thence North 02 degrees 02 minutes 57 seconds East, along said right of way line, 3348.08 feet to a point on the South boundary of the Northeast Quarter of Section 3, Township 1 South, Range 4 East, thence North 89 degrees 13 minutes 22 seconds East, along said South boundary, 1121.69 feet to the Southeast corner of the Northeast Quarter said Section 3, thence North 89 degrees 22 minutes 47 seconds East, along the South boundary of the Northwest Quarter of Section 2, Township 1 South, Range 4 East, 2837.48 feet to the POINT OF BEGINNING.

LESS AND EXCEPT the following described property, to-wit:

Commence at an iron rod marking the Southeast corner of the Northwest Quarter of Section 35, Township 1 North, Range 4 East, Jefferson County, Florida and run South 84°14'11" East 131.49 feet to the POINT OF BEGINNING; thence run North 30°07 59" East 253.62 feet, thence run South 81°23'57" East 1,054.05 feet, thence run South 11°10'41" East 484.04 feet, thence North 79°29'32" East 959.49 feet, thence run North 29°02'54" West 272.43 feet to the POINT OF BEGINNING.

AND FURTHER LESS EXCEPT that portion of thereof lying within the following described property, to-wit:

COMMENCE AT a terra cotta concrete monument marking the Southwest corner of the Northeast Quarter of Section 2, Township 1 South, Range 4 East, Jefferson County, Florida and run South 89 degrees 22 minutes 47 seconds West 3837.48 feet to a concrete monument marking the Southeast corner of the Northeast Quarter of Section 3, Township 1 South, Range 4 East, thence run South 89 degrees 12 minutes 26 seconds West 1130.94 feet tot an iron rod (LB#7896 cap) on the Easterly right-of-way line of U, S. Highway 19 (State Road #57), thence run South 01 degree 54 minutes 01 second West, along said right-of-way line, 3345.81 feet to an iron rod (LB#7896 cap) for the POINT OF BEGINNING, thence from said POINT OF BEGINNING and leaving said right-of-way line, run South 89 degrees 03 minutes 08 seconds East 125.33 feet to an iron rod (LB#7896 cap), thence run South 89 degrees 08 minutes 08 seconds East 129.85 feet to an iron rod (LB#7896 cap), thence run South 86 degrees 44 minutes 18 seconds West 16.45 feet to an iron rod (LB#7896 cap), thence run South 86 degrees 10 minutes 18 seconds West 16.45 feet to an iron rod (LB#7896 cap), thence run South 88 degrees 10 minutes 18 seconds West 235.22 feet to an iron rod (LB#7896 cap) on the Easterly right-of-way line of U.S. Highway 19 (State Road #57), thence run North 01 degree 55 minutes 54 seconds East along said right-of-way line 152.08 feet to the Point of Beginning.

NOTE: This legal description is for appraisal purposes, the may be revisions based on a boundary survey and title insurance commitment of the property.

BSM APPROVED

By: Q.A. Date: 03/31/2023

Avalon Avalon Plantation, LLC (Rosewood) Jefferson County Page 4 of 4

BLA# 328723 - Avalon Plantation, LLC (Rosewood) Project Name: Avalon Page 12 of 12

EXHIBIT B

Project Name: Rosewood

This instrument prepared by and returned to: Angel O'Connor Division of State Lands 3900 Commonwealth Blvd. Mail Station 115 Tallahassee, FL 32399-3000

DEED OF CONSERVATION EASEMENT

THIS GRANT OF CONSERVATION EASEMENT is made this ______ day of ______, by AVALON PLANTATION, LLC, a Georgia limited liability company, whose address is 133 Luckie Street, Atlanta, Georgia 30303 ("Grantor"), in favor of the BOARD OF TRUSTEES OF THE INTERNAL IMPROVEMENT TRUST FUND OF THE STATE OF FLORIDA ("Trustees"), whose address is Florida Department of Environmental Protection ("DEP"), Division of State Lands, 3900 Commonwealth Blvd., Mail Station 115, Tallahassee, Florida 32399-3000, ("Grantee").

The terms "Grantor" and "Grantee" shall include the singular and the plural, and the heirs, successors and assigns of Grantor and Grantee, and the provisions of this easement shall be binding upon and inure to the benefit of Grantor, Grantee and their heirs, successors and assigns.

RECITALS

A. Grantor is the sole owner in fee simple of certain real property in Jefferson County, Florida, more particularly described in Exhibit A attached hereto and incorporated by reference (hereinafter, the "Property").

B. Grantor and the Grantee mutually recognize the special character of the Property and have the common purpose of conserving certain values and character of the Property by conveyance to the Grantee of a perpetual conservation easement on, under, over, and across the Property, to conserve the character of the Property, continue certain land use patterns that do not significantly impair the character of the Property, and prohibit certain further development activity on the Property.

C. The specific conservation values of the Property are documented in the "Baseline Inventory Report for the Rosewood Conservation Easement Tract in Jefferson County, Florida", dated XXXX ("Baseline Documentation"), which consists of reports, maps, photographs, and other documentation that the parties agree provide, collectively, an accurate representation of the Property at the time of this grant, and which is intended to serve as an objective information baseline for monitoring compliance with the terms of this grant. The Baseline Documentation is maintained in the offices of DEP and is incorporated by this reference. A copy of the Baseline Documentation is available from the DEP on request.

D. Grantee is an agency authorized under the provisions of §704.06, Florida Statutes, to hold conservation easements for the preservation and protection of land in its natural, scenic, historical, agricultural, forested, or open space condition.

E. Grantee agrees by accepting this grant to honor the intentions of Grantor stated herein and to preserve and protect in perpetuity the conservation values of the Property for the benefit of this generation and the generations to come.

F. The fact that any use of the Property that is expressly prohibited by the terms of this Easement may become greatly more economically valuable than uses allowed by the terms of this Easement, or that neighboring properties may, in the future, be put entirely to uses that are not allowed by this Easement has been considered by Grantor in granting this Easement and by Grantee in accepting it.

To achieve these purposes, and in consideration of \$10.00 and other good and valuable consideration, including but not limited to the above and the mutual covenants, terms, conditions, and restrictions contained herein, the receipt and sufficiency of which is acknowledged, and pursuant to the laws of Florida, and in particular \$704.06, Florida Statutes, but without intending the validity of this Easement to be dependent on the continuing existence of such laws, Grantor hereby voluntarily grants and conveys to Grantee a conservation easement in perpetuity over the Property of the nature and character and to the extent hereinafter set forth ("Easement").

ARTICLE I. DURATION OF EASEMENT

This Conservation Easement shall be perpetual. It is an easement in gross, runs with the land, and is enforceable by Grantee against Grantor, Grantor's personal representatives, heirs, successors and assigns, lessees, agents, and licensees.

ARTICLE II. PURPOSE OF EASEMENT

It is the purpose of this Easement to assure that the Property will be retained forever in its natural, scenic, wooded condition to provide a relatively natural habitat for fish, wildlife, plants or similar ecosystems, and to preserve portions of the Property as productive farmland and forest land that sustains for the long term both the economic and conservation values of the Property and its environs, through management guided by the following principles:

- Protection of scenic and other distinctive rural character of the landscape;
- Maintenance of soil productivity and control of soil erosion;
- Maintenance and enhancement of wildlife and game habitat;
- Protection of unique and fragile natural areas and rare species habitats;
- Maintenance or creation of a healthy balance of uneven aged timber classes;
- Maintenance or improvement of the overall quality of the timber resource;
- Maintenance of the value of the resource in avoiding land fragmentation;
- Protection of surface water quality, the Floridan Aquifer, wetlands, and riparian areas;
- Maintenance of economically viable agricultural practices that protect the landscape as a working enterprise in harmony with the open space and scenic qualities of the Property;
- Maintenance of existing upland/wetland natural communities;
- Restoration of disturbed upland/wetland natural communities.

The above purposes are hereinafter sometimes referred to as "the Conservation Purposes". Grantor intends that this Easement will confine the use of the Property to such activities as are consistent with the Conservation Purposes of this Easement.

ARTICLE III. RIGHTS GRANTED TO THE GRANTEE

To accomplish the Conservation Purposes of this Easement the following rights are conveyed to Grantee by this Easement:

A. The right to enforce protection of the conservation values of the Property;

B. All future residential, commercial, industrial and incidental development rights that are now or hereafter allocated to, implied, reserved, or inherent in the Property except as may be specifically reserved to Grantor in this Easement. The parties agree that such rights are hereby terminated and extinguished and may not be used on or transferred to other property. Neither the Property nor any portion thereof may be included as part of the gross area of other property not subject to this Easement for the purposes of determining density, lot coverage, or open space requirements, under otherwise applicable laws, regulations or ordinances controlling land use and building density. No development rights that have been encumbered or extinguished by this Easement shall be transferred to any other lands pursuant to a transferable development rights scheme or cluster development arrangement or otherwise. Nor shall any development rights or density credits be transferred onto the Property from other property. C. The right to enter upon the Property at reasonable times in order to monitor compliance with and otherwise enforce the terms of this Easement; provided that such entry shall be upon prior reasonable notice to Grantor, and Grantee shall not unreasonably interfere with Grantor's use and quiet enjoyment of the Property.

D. The right to prevent any activity on or use of the Property that is inconsistent with the Conservation Purposes or provisions of this Easement and to require the restoration of or to restore such areas or features of the Property that may be damaged by any inconsistent activity or use, at Grantor's cost.

E. The right of ingress and egress to the Property.

F. The right to have the ad valorem taxes, assessments and any other charges on the Property paid by Grantor.

G. A right to notice of intent to sell. The terms of this right are such that if Grantor intends to sell the Property, or any interest therein or portion thereof, Grantor shall deliver to Grantee notice of such intent, and shall, in good faith, afford Grantee an opportunity to negotiate the acquisition of the Property, or such portion thereof or interest therein that Grantor intends to sell. If Grantee desires to negotiate the acquisition of the Property, or such portion thereof or interest therein, Grantee shall so notify Grantor within 30 days after receipt of Grantor's notice of intent. If Grantor and Grantee are unable, in good faith to agree to terms of an acquisition of the Property, or such interest therein or portion thereof as applicable, within 120 days from said notice to Grantee, Grantor may sell the Property free of the right granted herein. If the Property, or such portion thereof or interest therein as is applicable, has not sold within one year after Grantee's notice to Grantee. This right of notice shall not be triggered by sales or transfers between Grantor and lineal descendants of R.E. Turner, III ("Turner"), any trust or entity established for the benefit of such lineal descendants, or entities which, directly or indirectly, control, are controlled by are under common control with, Grantor, Turner or any of his lineal descendants. The right or notice granted herein applies to the original Grantor and to said original Grantor's, heirs, successors and assigns.

H. The right to be indemnified by Grantor for any and all liability, loss, damage, expense, judgment or claim (including a legally recognizable claim for attorney fees) arising out of any negligent or willful action or activity resulting from the Grantor's use and ownership of or activities on the Property or the use of or activities of Grantor's agents, guests, lessees or invitees on the Property.

I. The right to be indemnified by Grantor for any liability for injury or property damage to persons on the Property arising out of any condition of the Property known to the Grantor to the best of Grantor's knowledge.

J. The right to have the Property maintained as reflected on the Baseline Documentation, as the Property may develop through the forces of nature hereafter, subject only to the exercise of Grantor's Reserved Rights, and the Rights Granted to the Grantee, as described in this Easement.

K. If Grantor fails to cut and remove timber damaged by natural disaster, fire, infestation or the like, then the right, but not the duty, of Grantee, in its sole discretion to cut and remove said timber. Any such cutting and removal by Grantee shall be at the expense of Grantee and all proceeds from the sale of any such timber shall inure to the benefit of Grantee.

ARTICLE IV. PROHIBITED USES

The Property shall be maintained to preserve the Conservation Purposes of this Easement. Without limiting the generality of the foregoing Grantor agrees that the following uses and practices, though not an exhaustive recital of inconsistent uses and practices, are expressly prohibited or restricted:

A. No soil, trash, liquid or solid waste (including sludge), or unsightly, offensive, or hazardous materials, wastes or substances, toxic wastes or substances, pollutants or contaminants, including, but not limited to, those as now or hereafter defined by federal or Florida law defining hazardous materials, wastes or substances, toxic wastes

or substances, pollutants or contaminants shall be dumped or placed on the Property. This prohibition shall not be construed to include reasonable amounts of waste generated as a result of allowed activities.

B. The exploration for and extraction of oil, gas, minerals, dolostone, peat, muck, marl, limestone, limerock, kaolin, fuller's earth, phosphate, common clays, gravel, shell, sand and similar substances either directly or indirectly by Grantor or on Grantor's behalf or with the joinder or consent of Grantor in any application for a permit so to do, under and by virtue of the authority of a grant or reservation or other form of ownership of or interest in or control over or right to such substances, except as reasonably necessary to combat erosion or flooding, or except as necessary and lawfully allowed for the conduct of allowed activities.

C. Activities that will be detrimental to drainage, flood control, water conservation, erosion control, soil conservation, or fish and wildlife habitat preservation unless otherwise provided in this Easement. There shall be no dredging of new canals, construction of new dikes, manipulation of natural water courses, or disruption, alteration, pollution, depletion, or extraction on the Property of existing surface or subsurface water flow or natural water sources, fresh water lakes, ponds and pond shores, marshes, creeks or any other water bodies, nor any activities or uses conducted on the Property that would be detrimental to water purity or that could alter natural water level or flow in or over the Property, unless approved by DEP or the water management district for the purposes of environmental benefits through altered hydrology and/or improved water quality. Provided, however, Grantor may continue to operate, maintain, or replace existing ground water wells incident to allowed uses on the Property, subject to legally required permits and regulations. Notwithstanding this restriction, Grantor shall be allowed to dig one well for each residence allowed under the provisions of Article V.

D. Acts or uses detrimental to the preservation of the structural integrity or physical appearance of any portions of the Property having historical or archaeological significance. Grantor shall notify the Florida Department of Historical Resources or its successor ("FDHR") if historical, archaeological or cultural sites are discovered on the Property, and any sited deemed to be of historical or archaeological significance shall be afforded the same protections as significant sites known to exist at the time of entering into this easement. Grantor will follow the Best Management Practices of the Division of Historic Resources, as amended from time to time.

E. The removal, destruction, cutting, trimming, mowing, alteration or spraying with biocides of trees, shrubs or other natural vegetation, including but not limited to cypress trees, except as otherwise specifically provided in this Easement.

F. There shall be no planting of invasive or non-native plants as listed by the Florida Invasive Species Council (FISC) or its successor. The Grantor shall, to the extent practical, control and prevent the spread of invasive or non-native plants on the Property. Grantor hereby grants to Grantee the right, in Grantee's sole discretion and at Grantee's expense, to develop and implement an invasive plant removal plan for the eradication of invasive or non-native plants on the Property. Under no circumstances shall this right conveyed to Grantee be construed to diminish Grantor's responsibilities under this paragraph or as an obligation of the Grantee.

G. Commercial or industrial activity, or ingress, egress or other passage across or upon the Property in conjunction with any commercial or industrial activity including but not limited to swine, dairy and poultry operations and confined animal feed lot operations. Notwithstanding this provision, Grantor may conduct the activities reserved in Article V.A. and conduct guest lodging/hospitality services on the property.

H. New construction or placing of temporary or permanent buildings, mobile homes or other structures in, on or above the ground of the Property except as may be necessary by Grantor for maintenance or normal operations of the Property or during emergency situations or as may otherwise be specifically provided for hereinafter. For purposes of this paragraph the term "emergency" shall mean those situations that will have an immediate and irreparable adverse impact on the Conservation Purposes.

I. The construction or creation of new roads or jeep trails.

J. There shall be no operation of motorized vehicles except on established trails and roads unless necessary: (i) to protect or enhance the Conservation Purposes of this Easement, (ii) for emergency purposes, (iii) for silviculture or agriculture purposes, and (iv) to retrieve game that has been hunted legally.

K. Areas currently improved for agricultural activities as established by the Baseline Documentation may continue to be used for those activities. Lands that are depicted in the Baseline Documentation as being natural areas shall remain natural areas.

L. If the Property is in a spring recharge area, fertilizer use for agriculture activities shall be in accordance with agricultural best management practices recommended therefor by the Natural Resources Conservation Service or the Florida Department of Agriculture and Consumer Services, whichever is more stringent, as those best management practices may be amended from time to time. No agricultural activities shall occur within a 100-foot buffer around sinkholes and other karst features that are connected to spring conduits.

M. Actions or activities that may reasonably be expected to adversely affect threatened or endangered species.

N. Any subdivision of the land except as may otherwise be provided in this Easement.

O. There shall be no signs, billboards, or outdoor advertising of any kind erected or displayed on the Property. Grantors, however, may erect and maintain reasonable: (a) signs indicating the name of the Property, (b) boundary markers, (c) directional signs, (d) signs regarding hunting, fishing, trapping, trespassing on the Property or signs otherwise regarding public access to the Property, (e) signs informing the public of a use approved pursuant to Section V., below. Grantee may erect and maintain signs designating the Property as land under the protection of Grantee.

P. There shall be no commercial water wells on the Property.

Q. There shall be no mitigation bank established pursuant to sections 373.4135 et seq. Florida Statutes, on the Property.

ARTICLE V. GRANTOR'S RESERVED RIGHTS

Grantor reserves to Grantor, and to Grantor's personal representatives, heirs, successors, and assigns, the following specified rights, which are deemed to be consistent with the Conservation Purposes of the Easement. The exercise of the Reserved Rights shall be in full accordance with all applicable local, state and federal law, as amended from time to time, as well as in accordance with the Conservation Purposes of this Easement.

A. The right to observe, maintain, photograph, introduce and stock fish or wildlife, native to the state of Florida, on the Property; the right for Grantor, its guests and invitees to use the property for passive resource based recreational activities including, but not limited to, hunting, fishing, camping, horseback riding, and hiking, so long as the same do not constitute a danger to Grantee's employees, agents, officers, directors and invitees, and so long as such activities do not violate any of the prohibitions applicable to the Property or Grantee's rights, as stated above. Grantor reserves, and shall continue to own, the hunting and fishing rights on, or related to, the Property, including the right to construct, locate and maintain temporary structures typically used for hunting and camping that result in no surface alteration, so long as said structures do not cause impact adverse to the conservation values of the property and Grantor may lease and sell privileges of such rights.

B. The right to conduct controlled or prescribed burning on the Property; provided, however, that Grantor shall obtain and comply with a prescribed fire authorization from the local and state regulatory agencies having jurisdiction over controlled or prescribed burning.

C. The right to mortgage the Property; provided, however, that the Mortgagee's lien shall be inferior to and lower in priority than this Easement.

D. The right to contest tax appraisals, assessments, taxes, and other charges on the Property.

E. The right to continue to use, maintain, repair, and reconstruct, but not to relocate or enlarge, all existing buildings, barns, dog pens, outbuildings, fences, roads, ponds, drainage ditches and such other facilities on Page 5 of 13

the Property as depicted in the Baseline Documentation. If any of the now existing facilities on the Property requires reconstruction or replacement due to depreciation, obsolescence, destruction or severe damage, the replacement structures may be increased in size no larger than one hundred twenty- five (125%) percent of the size of the original structure it replaces as such size is documented in the Baseline Documentation and shall be situated at the same site.

F. The right to exclusive use of the improvements depicted in the Baseline Documentation and as otherwise allowed in this Easement.

G. The right to continue existing agricultural practices as depicted in the Baseline Documentation. Grantor may use commonly accepted fertilizers, pesticides and herbicides, so long as Grantor uses agricultural best management practices as may be adopted from time to time by the Florida Department of Agriculture and Consumer Services or its successor.

H. The right to host on the Property relocated endangered or threatened species or species of special concern that are native to the State of Florida.

I. The right to maintain or restore the existing natural upland and wetland communities on the Property, as depicted in the Baseline Documentation; or the right to restore the disturbed upland and wetland to its native condition by engaging in activities that may include, but are not limited to, removal of invasive non-native plant and animal species, implementation of prescribed fire, and the reintroduction of native plant and animal species in consultation with qualified public or private land management agencies.

J._ The right to construct six (6) new residential structures on the Property, along with access driveways and appropriate-sized outbuildings, as more particularly described hereinafter. Each of the six (6) residential structures and outbuildings shall be limited to 15,000 cumulative square feet. The new residential and outbuilding impacts shall be limited to 5 contiguous acres, including new access driveways, all of which shall be located at least 150 feet from any wetland area as identified in the Baseline Documentation. In establishing access to the new residential structures allowed herein, the Grantor shall avoid creating new internal roadways within the Property unless no reasonable alternative access is available, and in such event new roads can be established in a manner to produce minimum environmental impact to the conservation values. Grantor shall submit final design and construction plans to the Grantees for review to determine compliance with the terms of this Easement prior to submittal of any local application for construction or building permits. Grantees shall have thirty (30) business days within which to provide Grantor with any comments.

K. The right to divide the Property for sale or other disposition by Grantor into a total of three (3) parcels, so long as the subdivisions meet the following criteria:

1. The parcels shall be no less than 1000 acres each.

2. In advance of recording a deed relating to any subdivision authorized herein, Grantor shall provide legal descriptions and surveys for each parcel at the time of the subdivision.

3. For any subdivided parcels, the allocation of reserved rights for agricultural uses and development of residential structures shall be addressed in a restrictive covenant that shall run with the land and authorize the State to enforce the terms.

4. The provisions of this paragraph shall not be construed as releasing the subdivided lots from the terms of this Easement. The terms of this Easement shall remain in full force and effect over the allowed subdivided lots as well as the remaining area of the Property.

L. The right to operate and maintain existing impoundments (duck ponds) for waterfowl habitat management including planting, draining, and refilling subject to legally required permits and regulations. The right to construct, use, maintain, repair, and reconstruct, one (1) impoundment (duck pond), not to exceed 50 acres, in the areas depicted in the Baseline Documentation. Waterfowl habitat management or recreational fishing shall be permitted and uses shall comply with all applicable federal, state, and local laws and regulations

_ M. Grantor reserves the right in the silvicultural or agricultural areas as depicted in the Baseline Documentation, to construct such additional agricultural structures as may be required for its silvicultural and

agricultural operations including equipment barns, and tool sheds so long as such structures do not significantly impair the conservation values of the Property and do not exceed 10,000 cumulative square feet.

N. The right to maintain existing firebreaks as depicted on the Baseline Documentation through disking or mowing, but by no other means.

O. The right to construct new firebreaks only after consultation with and approval of the Florida Forest Service or successor agency in order to minimize surface or wetland disturbances.

P. The right to engage in silviculture in those areas depicted on the Baseline Documentation as silvicultural or agriculture areas or as planted pine plantation, in accordance with the best management practices of the Florida Forest Service of the Florida Department of Agriculture and Consumer Services or its successor. There shall be no harvesting in wetlands. Notwithstanding the terms of this paragraph, the Grantor shall continue to have the right to prune and thin trees according to accepted forestry practices and to remove trees that are damaged, diseased, or dangerous.

Q. The right to continue existing vegetation management practices for wildlife habitat within those areas depicted in the Baseline Documentation as silvicultural or agricultural areas, including mowing, or chopping temporary hunting trails, discing, or mowing firelanes, and distributing supplemental feed, in accordance with applicable best management practices as may be adopted from time to time by FDACS or its successor.

R. The right to continue existing vegetation management practices for wildlife food plots within those areas depicted in the Baseline Documentation as agricultural areas in accordance with applicable best management practices as may be adopted from time to time by FDACS or its successor.

S. The right to maintain and construct perimeter fencing of the property to protect the property from trespassing and Grantor may add new fencing so long as such fencing does not significantly impair the conservation values of the Property.

T. The right to participate in programs or projects that benefit from, enhance and/or manage the environmental attributes or permissible agricultural uses of the Property and which may also be of economic benefit to the Grantor, so long as participation in such programs is consistent or complimentary with the Conservation Purposes. The parties stipulate that participation in such projects or programs would not constitute commercial activities within the Property when the activity is consistent with existing or permitted uses under this easement.

ARTICLE VI. GRANTEE'S REMEDIES

A. Remedies. If Grantee determines that Grantor is in violation of the terms of this Easement or that a violation is threatened, Grantee shall give written notice to Grantor of such violation and demand corrective action sufficient to cure the violation and, where the violation involves injury to the Property resulting from any use or activity inconsistent with the Conservation Purposes of this Easement, to restore the portion of the Property so injured. If Grantor fails to cure the violation within thirty (30) days after receipt of notice thereof from Grantee, or under circumstances where the violation cannot reasonably be cured within a 30-day period, fails to begin curing such violation within the 30-day period, or fails to continue diligently to cure such violation until finally cured, Grantee may bring an action at law or in equity in a court of competent jurisdiction to enforce the terms of this Easement, to enjoin the violation, ex parte as necessary, by temporary or permanent injunction, to recover any damages to which it may be entitled for violation of the terms of this Easement or injury to any conservation values protected by this Easement, including damages for the loss of scenic, aesthetic, or environmental values, and to require the restoration of the Property to the condition that existed prior to any such injury. Without limiting Grantor's liability therefore, Grantee, in its sole discretion, may apply any damages recovered to the cost of undertaking any corrective action on the Property. If Grantee, in its sole discretion, determines that circumstances require immediate action to prevent or mitigate significant damage to the conservation values of the Property, Grantee may pursue its remedies under this paragraph without prior notice to Grantor or without waiting for the period provided for cure to expire. Grantee's rights under this paragraph apply equally in the event of either actual or

threatened violations of the terms of this Easement, and Grantor agrees that Grantee's remedies at law for any violation of the terms of this Easement are inadequate and that Grantee shall be entitled to the injunctive relief described in this paragraph, both prohibitive and mandatory, in addition to such other relief to which Grantee may be entitled, including specific performance of the terms of this Easement, without the necessity of proving either actual damages or the inadequacy of otherwise available legal remedies. Grantee's remedies described in this paragraph shall be cumulative and shall be in addition to all remedies now or hereafter existing at law or in equity.

B. **Grantee's Discretion**. Enforcement of the terms of this Easement shall be at the discretion of Grantee, and any forbearance by Grantee to exercise its rights under this Easement in the event of any breach of any term of this Easement by Grantor shall not be deemed or construed to be a waiver by Grantee of such term or of any subsequent breach of the same or any other term of this Easement or of any of Grantee's rights under this Easement. No delay or omission by Grantee in the exercise of any right or remedy upon any breach by Grantor shall impair such right or remedy or be construed as a waiver.

C. Waiver of Certain Defenses. Grantor hereby waives any defense of estoppel, adverse possession, or prescription.

D. Acts Beyond Grantor's Control. Nothing contained in this Easement shall be construed to entitle Grantee to bring any action against Grantor for any injury to or change in the Property resulting from causes beyond Grantor's control, including, without limitation, fire, flood, storm, and earth movement, or from any prudent action taken by Grantor under emergency conditions to prevent, abate, or mitigate significant injury to the Property resulting from such causes.

E. Hold Harmless. Grantor shall hold harmless, indemnify, and defend Grantee and its members, directors, officers, employees, agents, and contractors and the heirs, personal representatives, successors, and assigns of each of them (collectively "Indemnified Parties") from and against all liabilities, penalties, costs, losses, damages, expenses, causes of action, claims, demands, or judgments, including, without limitation, reasonable attorney fees, arising from or in any way connected with: (1) injury to or the death of any person, or physical damage to any property, resulting from any act_{a5} omission, condition, or other matter related to or occurring on or about the Property, regardless of cause, unless due solely to the negligence of any of the Indemnified Parties; (2) the obligations specified in paragraph VIII.A. and VIII.B.; and (3) the existence or administration of this Easement.

ARTICLE VII. NO PUBLIC ACCESS

The granting of this Easement does not convey to the public the right to enter the Property for any purpose whatsoever, and Grantee will cooperate with Grantor in the enforcement of this prohibition.

ARTICLE VIII. MISCELLANEOUS

A. **Costs and Liabilities**. Grantor retains all responsibilities and shall bear all costs and liabilities of any kind related to the ownership, operation, upkeep, and maintenance of the Property, including the maintenance of adequate comprehensive general liability coverage. Grantor shall keep the Property free of any liens arising out of any work performed for, materials furnished to, or obligations incurred by Grantor.

B. **Taxes.** Grantor shall pay before delinquency all taxes, assessments, fees, and charges of whatever description levied on or assessed against the Property by competent authority (collectively "taxes"), including any taxes imposed upon, or incurred as a result of, this Easement, and shall furnish Grantee with satisfactory evidence of payment upon request. Grantee is authorized but in no event obligated to make or advance any payment of taxes, upon three (3) days prior written notice to Grantor, in accordance with any bill, statement, or estimate procured from the appropriate authority, without inquiry into the validity of the taxes or the accuracy of the bill, statement, or estimate, and the obligation created by such payment shall bear interest until paid by Grantor at the maximum rate allowed by law.

C. **Extinguishment.** If circumstances arise in the future such as render the Conservation Purposes of this Easement impossible to accomplish, this Easement can only be terminated or extinguished, whether in whole or in part, by judicial proceedings in a court of competent jurisdiction, and the amount of the proceeds to which Grantee

shall be entitled, after the satisfaction of prior claims, from any sale, exchange, or involuntary conversion of all or any portion of the Property subsequent to such termination or extinguishment, shall be determined, unless otherwise provided by Florida law at the time, in accordance with paragraph VIII.D. Grantee shall use all such proceeds in a manner consistent with the Conservation Purposes of this grant or the purposes of the bond or statutory program under which Grantee obtained the purchase money for this Easement. Grantor believes that any changes in the use of neighboring properties will increase the benefit to the public of the continuation of this Easement, and Grantor and Grantee intend that any such changes shall not be deemed to be circumstances justifying the termination or extinguishment of this Easement. In addition, the inability of Grantor to conduct or implement any or all of the uses allowed under the terms of this Easement, or the unprofitability of doing so, shall not impair the validity of this Easement or be considered grounds for its termination or extinguishment.

D. **Proceeds**. This Easement constitutes a real property interest immediately vested in Grantee, which, for the purposes of paragraph VIII.C., the parties stipulate to have a fair market value determined by multiplying the fair market value of the Property unencumbered by the Easement (minus any increase in value after the date of this grant attributable to improvements) by the ratio of the value of the Easement at the time of this grant to the value of the Property, without deduction for the value of the Easement, at the time of this grant. For the purposes of this paragraph, the ratio of the value of the Easement to the value of the Property unencumbered by the Easement to the value of the Property unencumbered by the Easement to the value of the Property unencumbered by the Easement to the value of the Property unencumbered by the Easement to the value of the Property unencumbered by the Easement to the value of the Property unencumbered by the Easement to the value of the Property unencumbered by the Easement to the value of the Property unencumbered by the Easement shall remain constant.

E. **Condemnation**. If the Easement is taken, in whole or in part, by exercise of the power of eminent domain, Grantee shall be entitled to compensation in accordance with applicable law.

F. Assignment. This Easement is transferable, but Grantee may assign its rights and obligations under this Easement only to allowed entities under §193.501, Florida Statutes, and §704.06, Florida Statutes, whose purposes include the conservation of land or water areas or the preservation of sites or properties. As a condition of such transfer, Grantee shall require that the Conservation Purposes that this grant is intended to advance continue to be carried out. Additionally, Grantee acknowledges that releases or conveyance of certain rights under this Easement is subject to §193.501, Florida Statutes, and Grantee shall comply with the provision of §193.501, Florida Statutes, to the extent it is applicable to this Easement.

G. **Subsequent Transfers**. Grantor agrees to incorporate the terms of this Easement in any deed or other legal instrument by which Grantor divests any interest in all or a portion of the Property, including, without limitation, a leasehold interest. Grantor further agrees to give written notice to Grantee of the transfer of any interest at least twenty (20) days prior to the date of such transfer. The failure of Grantor to perform any act required by this paragraph shall not impair the validity or priority of this Easement or limit its enforceability in any way.

H. **Notices**. Any notice, demand, request, consent, approval, or communication that either party desires or is required to give to the other shall be in writing and either served personally or sent by first class mail, postage prepaid, addressed to the parties as set forth above, or to such other addresses such party may establish in writing to the other.

I. **Recordation**. Grantee shall record this instrument and any amendments in timely fashion in the official records of Jefferson County, Florida, and may re-record it at any time as may be required to preserve its rights in this Easement.

J. **Non-Homestead Certification**. Grantor hereby certifies that if a Grantor who is married signs this Easement without the joinder of his or her spouse, the Property is neither the homestead of Grantor nor the primary physical residence of Grantor, nor is the Property contiguous to the homestead or primary physical residence of Grantor.

K. Amendments. The terms and provisions of this Easement may be amended by the mutual consent of the parties hereto. No amendment shall be effective until executed with the formality of a deed and recorded in the public records. The Grantor acknowledges that amendments that release or convey certain rights under this Easement may be subject to §193,501, Florida Statutes, and any such amendments shall comply with the provisions of §193.501, Florida Statutes, to the extent it is applicable to such amendment.

L. Controlling Law. The laws of the State of Florida shall govern the interpretation and performance of this Easement.

M. Liberal Construction. Any general rule of construction to the contrary notwithstanding, this Easement shall be liberally construed in favor of the grant to effect the Conservation Purposes of this Easement and the policy and purpose of §704.06, Florida Statutes. If any provision in this instrument is found to be ambiguous, an interpretation consistent with the Conservation Purposes of this Easement that would render the provision valid shall be favored over any interpretation that would render it invalid.

N. **Severability**. If any provision of this Easement, or the application thereof to any person or circumstance, is found to be invalid, the remainder of the provisions of this Easement, or the application of such provision to persons or circumstances other than those as to which it is found to be invalid, as the case may be, shall not be affected thereby.

O. No Forfeiture. Nothing contained herein will result in a forfeiture or reversion of Grantor's title in any respect.

P. Joint Obligation. The obligations imposed by this Easement upon Grantor shall be joint and several.

Q. **Successors**. The covenants, terms, conditions, and restrictions of this Easement shall be binding upon, and inure to the benefit of, the parties hereto and their respective personal representatives, heirs, successors, and assigns and shall continue as a servitude running in perpetuity with the Property.

R. Termination of Rights and Obligations. A party's rights and obligations under this Easement terminate upon transfer of the party's interest in the Easement or Property, except that liability for acts or omissions occurring prior to transfer shall survive transfer.

S. **Captions**. The captions in this instrument have been inserted solely for convenience of reference and are not a part of this instrument and shall have no effect upon construction or interpretation.

TO HAVE AND TO HOLD unto Grantee, its successors, and assigns forever.

IN WITNESS WHEREOF Grantor and Grantee have set their hands on the day and year first above written.

[REMAINDER OF PAGE INTENTIONALLY LEFT BLANK – SIGNATURE PAGE TO FOLLOW]

GRANTOR

AVALON PLANTATION, LLC, A Georgia limited liability company

Witness as to Grantor	
Printed Name of Witness	Date signed by Grantor
	Phone No.
Witness as to Grantor	Phone No 8 a.m. – 5 p.m.
Printed Name of Witness	
STATE OF)	
COUNTY OF)	
notarization; this day of for and on behalf of box):] is/are personally	
[] produced a curre [] produced	ent driver license(s) as identification.
(NOTARY PUBLIC SEAL)	Notary Public
	(Printed, Typed or Stamped Name of Notary Public)
	Commission No.:
	My Commission Expires:

	GRANTEE
	BOARD OF TRUSTEES OF THE INTERNAL IMPROVEMENT TRUST FUND OF THE STATE OF FLORIDA BY DIVISION OF STATE LANDS OF THE STATE OF FLORIDA DEPARTMENT OF
Witness as to Grantee	ENVIRONMENTAL PROTECTION BY: NAME: Callie DeHaven AS ITS: Director, Division of State Lands
Printed Name of Witness	
Witness as to Grantee	Date signed by Grantee
Printed Name of Witness	
Approved as to Form and Legality	
Ву:	
Date:	

STATE OF FLORIDA

COUNTY OF LEON

The foregoing instrument was acknowledged before me by means of ______physical presence or ______online notarization; this _______day of ______, 20____ by Callie DeHaven, Director, Division of State Lands, Department of Environmental Protection, as agent for and on behalf of the Board of Trustees of the Internal Improvement Trust Fund of the State of Florida. She is personally known to me.

(NOTARY PUBLIC SEAL)

Notary Public

(Printed, Typed or Stamped Name of Notary Public)

Commission No.:

My Commission Expires:

Page 12 of 13

EXHIBIT "A" LEGAL DESCRIPTION OF PROPERTY

ADDENDUM BENEFICIAL INTEREST AND DISCLOSURE AFFIDAVIT (CORPORATION/PARTNERSHIP)

Before me, the undersigned authority, personally appeared David K. Withers ("affiant"), this 21st day of April, 2023, who, first being duly sworn, deposes and says:

1) That affiant is the Chief Financial Officer of AVALON PLANTATION, LLC, a Georgia limited liability company, as "Seller", whose-address is 133 Luckie Street, Atlanta, Georgia, 30303, and in such capacity has personal knowledge of the matters set forth herein and has been duly authorized by Seller to make this affidavit on Seller's behalf. That Seller is the record owner-of the Property. As required by Section 286.23, Florida Statutes, and subject to the penalties prescribed for perjury, the following is a list of every "person" (as defined in Section 1.01(3), Florida Statutes) holding 5% or more of the beneficial interest in the disclosing entity: (if more space is needed, attach separate sheet)

Name	Address	Interest	
R.E. Turner, III	133 Luckie Street Atlanta, Georgia 30323	100%	

2) That-to the best of the affiant's knowledge, all persons who have a financial interest in this real estate transaction or who have received or will receive real estate commissions, attorney's or consultant's fees or any other fees, costs, or other benefits incident to the sale of the Property are: (if non-applicable, please indicate "None" or "Non-Applicable")

Name Address Reason for Payment Amount

None

BRES - 141.1, Revised 01/22/15

3) That, to the best of the affiant's knowledge, the following is a true history of all financial transactions (including any existing option or purchase agreement in favor of affiant) concerning the Property which have taken place or will take place during the last five years prior to the conveyance of title to the State of Florida: (if non-applicable, please indicate "None"

or-"Non-Applicable")

Name and Address Of Parties Involved

Type of <u>Transaction</u>

Date

Amount of Transaction

None

This affidavit is given in compliance with the provisions of Sections 286.23, 375.031(1), and 380.08(2), Florida Statutes.

AND FURTHER AFFIANT SAYETH NOT.

AFFIANT

David K. Withers Dill. Int

STATE OF GEORGIA

COUNTY OF FULTON

SWORN TO AND SUBSCRIBED before me this 215th day of April, 2023, by David K. Withers. Such person(s) (Notary Public must check applicable box):

[X] [] is/are personally known to me. produced a current driver license(s).

[] produced

Notary Public

as identification.

<u>Vanetic</u> (<u>jpn</u><u>Vaughan</u> (Printed, Typed or Stamped Name of Notary Public) Commission No.: My Commission Expires; (272020

(NOTARY PUBLIC SEAL)

DANETTE LYNN VAUGHAN Notary Public - State of Georgia Forsyth County My Commission Expires Jan 27, 2026

BRES - 141.1, Revised 01/22/15

ATTACHMENT 4 PAGE 29

ADDENDUM (LIMITED LIABILITY COMPANY/NON -FLORIDA)

A. At the same time that Seller submits the closing documents required by paragraph 9. of this Agreement, Seller shall also submit the following to DSL:

1. Copies of the articles of organization and operating agreement and all amendments thereto,

2. Certificate of Good Standing from the Secretary of State of the State of Georgia,

3. All certificates, affidavits, resolutions or other documents as may be required by DSL or the title insurer, which authorize the sale of the Property to Purchaser in accordance with the terms of this Agreement and evidence the authority of one or more of the members of Seller to execute this Agreement and all other documents required by this Agreement, and

4. Copy of proposed opinion of counsel as required by paragraph B. below.

B. As a material inducement to Buyer entering into this Agreement and to consummate the transaction contemplated herein, Seller covenants, represents and warrants to Buyer as follows:

1. The execution of this Agreement and the performance by it of the various terms and conditions hereof, including, without limitation, the execution of all agreements, notices and other documents hereunder, have been duly authorized by the requisite authority of Seller.

2. Seller is a limited liability company duly organized, validly existing and in good standing under the laws of the State of Georgia and is duly qualified to own real property in the State of Florida.

3. This Agreement, when executed and delivered, will be valid and legally binding upon Seller and enforceable in accordance with its terms and neither the execution of this Agreement and the other instruments to be executed hereunder by Seller, nor the performance by it of the various terms and conditions hereto will violate the Articles of Organization or Operating Agreement of Seller, any provisions of applicable law or any applicable order or regulation of any court or governmental agency, nor will they constitute a breach or default by Seller under any agreement, indenture or other instrument to which Seller is a party or by which Seller is bound.

At the closing, Seller shall deliver to Buyer an opinion of counsel from an attorney licensed to practice law in the State of Florida and an active member in good standing with the Florida Bar, to the effect that the covenants, representations and warranties contained above in this paragraph B. are true and correct as of the closing date. In rendering the foregoing opinion, such counsel may rely as to factual matters upon such other documents and data as counsel may deem necessary or advisable to render the opinions set forth above.

SELLER

AVALON PLANTATION, LLC, A Georgia limited liability company

BY: NAME: David K. Withers

NAME: David K. Withers AS ITS: Chief Financial Officer

PURCHASER

BOARD OF TRUSTEES OF THE INTERNAL IMPROVEMENT TRUST FUND OF THE STATE OF FLORIDA

BY DIVISION OF STATE LANDS OF THE FLORIDA DEPARTMENT OF ENVIRONMENTAL PROTECTION

BY:	
NAME: Callie DeHaven	
AS ITS: Director	

CORPORATE SEAL

Date Signed by Seller

Phone No. ______ 8 a.m. - 5 p.m.

Date signed by Purchaser



FLORIDA DEPARTMENT OF **Environmental Protection**

Ron DeSantis Governor

Jeanette Nuñez Lt. Governor

Shawn Hamilton Secretary

April 7, 2023

Marjory Stoneman Douglas Building 3900 Commonwealth Boulevard Tallahassee, FL 32399

MEMORANDUM

To: Angel O'Connor, GOC II, Bureau of Real Estate Services FROM: FRANCES ALFORD, SENIOR APPRAISER, Bureau of Appraisal APPROVED BY: Jay Scott, Chief, Bureau of Appraisal SUBJECT: Appraisal Approval Memorandum **DATE:** April 4, 2023

Project: Avalon Plantation B/A File No.: 23-8525 Avalon Properties - Rosewood - Turner County: Jefferson

Fee Appraisers:	(1)	Stephen J. Albright, Jr. MAI	Date of Value:	March 9, 2023
	(2)	Stephen A. Griffith, MAI, SRA	Date of Value:	March 9, 2023

Review Appraiser: Rhonda A. Carroll, MAI

Owner	Land Size (Acres)	Appraised Values		Maximum Value	Divergence
Avalon Plantation, LLC	3,662	(1) (2)	\$4,395,000 \$4,028,000	\$4,395,000	9.11%

COMMENTS ON DIVERGENCE:

The divergence in value falls within the acceptable range as indicated in 18-1.006, Florida Administrative Code.

SUMMARY OF COMMENTS:

An administrative review of the appraisals and the attached appraisal review memorandum performed for the above referenced property has been conducted.

The contract review appraiser conducted a "technical review" which is a detailed review of the appraisals of the above referenced property. In the technical review, the review appraiser provides a certification indicating that the appraisal reports and the appraisal review were performed in accordance with the Uniform Standards of Professional Appraisal Practice as well as with the current edition of the Supplemental Appraisal Standards for the Board of Trustees.

The review appraiser's memorandum and comments as to the content and appropriateness of the methods, techniques and data are accepted. The review appraiser states that the appraisal reports comply with the required standards and are approved as reviewed.

Frances Alford

Staff Appraiser

Jay Scott Chief Appraiser

Date of Review:

ATTACHMENT 4 PAGE 31

Rhonda A. Carroll, MAI St. Cert. Gen. REA RZ459



P.O. Box 2501 Tallahassee, FL 32316

Office (850) 575-1999 / Fax (850) 575-1911 www.CarrollAppraisal.com

DATE:	April 6, 2023
TO:	Frances Alford, Senior Appraiser Bureau of Appraisal
FROM:	Rhonda A. Carroll, MAI, AI-GRS Fee Review Appraiser Carroll Appraisal Company, Inc.
SUBJECT:	Avalon Plantation, LLC Rosewood Parcel Proposed Conservation Easement B/A File #21-8525 Jefferson County, Florida

As requested, I have made a field review and technical review of the appraisal reports for the parcel referenced above. The appraisals were prepared by Steve Griffith, MAI, SRA and Steve Albright, Jr., MAI. Mr. Griffith's appraisal is dated April 6, 2023, and reflects a date of value of March 9, 2023. Mr. Albright's report is dated April 3, 2023, and also reflects a date of value of March 9, 2023.

GENERAL INFORMATION AND SCOPE OF REVIEW

The fee simple interest was appraised, and a value was obtained; this value is referred to as the "before" value. Then the value as though encumbered was estimated, known as the "after" value. The difference between the figures reflects the value of the easement. The purpose of the appraisals is to provide an opinion of the impact of a proposed restrictive easement on the property. The scope of this review included inspecting the subject parcel and all comparable sales which were relied upon in forming the opinions of the value of the parcel. The appraisal reports were reviewed to determine their completeness, accuracy, adequacy, relevance and reasonableness. Where necessary, revisions were requested for clarification/corrections in the appraisals, and this review report reflects my opinions after corrections have been received. In conducting my review analysis, I reviewed sales records to determine if there were any additional sales which the appraisers should have considered in their reports. I possess geographic competence, as I have been appraising real estate in this area for over 35 years. Additionally, I personally own a 600-acre tract encumbered with a restrictive easement and have bought and sold property encumbered with restrictive easements, as well as negotiated one.

MEMORANDUM

Frances Alford April 6, 2023 Page Two (2)

The appraisals were reviewed to determine their compliance with the Supplemental Appraisal Standards for Board of Trustees, revised March 2016, the Uniform Standards of Professional Appraisal Practice (2020-2021), with an effective date of December 31, 2023. After revisions, both appraisals comply with minimum appraisal standards as stated in both publications. By way of signing this review memorandum, the appraisals are complete and I have formed the opinion that the appraisals are well supported. The divergence of the restrictive easement value is 9.1%.

The following table summarizes the value conclusions reached by the appraisers:

Appraisers	Before Value	After Value	Restrictive Easement Value
Griffith	\$20,507,000	\$16,479,000	\$4,028,000*
Albright	\$21,240,000	\$16,845,000	\$4,395,000*

*Both appraisals are subject to the hypothetical condition that the proposed easement exists in the after scenario.

OWNER OF RECORD

Avalon Plantation, LLC 2133 Luckie Street, 8th Floor Atlanta, Georgia, 30303

PRIOR SALES PAST FIVE YEARS/CURRENT LISTING HISTORY

There have been no recorded sales of the subject property within the past five years. As of the date of valuation was not formally offered for sale, nor were there any known offers to purchase.

CLIENT

The client of the appraisals and of the review is The Bureau of Appraisal of the Department of Environmental Protection.

INTENDED USE/INTENDED USERS

The intended use of these appraisals is to assist the State of Florida with purchase decisions, and an offering price on the conservation easement. The intended users of this appraisal are the Bureau of Appraisal of the Florida Department of Environmental Protection (DEP) and the Board of Trustees of the Internal Improvement Trust Fund of the State of Florida (TIITF). There are no other authorized users of the report. The intended use of the review is to evaluate compliance with the applicable standards and the client's instructions, and whether the appraisals under review are appropriate for their intended use. <u>MEMORANDUM</u> Frances Alford April 6, 2023 Page Three (3)

PURPOSE OF THE REVIEW

The purpose of the review is to form an opinion as to the completeness and appropriateness of the methodology and techniques utilized to form an opinion as to the value of the subject property and to assure that the appraisals conform to the Uniform Standards of Professional Appraisal Practice (USPAP) Supplemental Appraisal Standards for the Board of Trustees (SASBOT).

NEIGHBORHOOD DESCRIPTION

The subject neighborhood is located in North Florida and South Georgia, between Tallahassee and Thomasville and is known as the Red Hills Plantation Belt. This area includes approximately 436,000 acres of rolling hills and red clay soils, which are highly conducive towards quail plantation use. The immediate boundaries of the neighborhood are identified as northwestern Jefferson County and northeastern Leon County.

The subject is located in western Jefferson county and the neighborhood is considered western Jefferson County along US Highway 19 and US Highway 27. The subject is located at the northeast corner of the intersection of US Highway 19/27 and US Highway 19. US Highway 19/27 is the main East/West thoroughfare through the subject neighborhood. East Capps Highway runs through Jefferson County from Perry on the east to Tallahassee on the west.

Much of western Jefferson County consists of timber/agricultural land. Land uses in the neighborhood are primarily recreational, rural residential and agricultural in nature. The subject's immediate area includes a predominance of agricultural, recreational uses (hunting) and conservation.

Both appraisers have provided a good description of the neighborhood in their appraisals, with detailed analysis of property types in the area. Mr. Griffith stated that he anticipates little growth for the rest of the neighborhood and goes on to say that it is unlikely that the land use of the subject will change in the near future. No economic change is expected in the area which would change the highest and best use. The general character of the neighborhood should remain stable for several years to come. I agree with this conclusion based on my observations of the area over the last 35 years.

<u>MEMORANDUM</u>

Frances Alford April 6, 2023 Page Four (4)

SITE DESCRIPTION

The site consists of 3,662 acres based on information provided by the Department of Environmental Protection. The parcel consists of twelve contiguous tax parcels located at the northeast quadrant of US Highway 19/27 and US Highway 19. The site is pine plantation with a blend of longleaf and loblolly, as well as forested wetlands and various food plots. There are also two small ponds and creeks on the property.

The total site is irregular in shape with primary road frontages of approximately 2.51 miles on the north side of East Capps Highway and approximately 1.86 miles on the east side of South Jefferson Highway and 5.5 miles on WPA Road. There are numerous logging/timber trails throughout the tract.

Electricity in the area is provided by Central Florida Electric Cooperative. Water and sewer would be by private systems. Legal and physical access to the property is via East Capps Highway and South Jefferson Highway. Additionally, there are multiple roads that provide access to and throughout the site. The access is considered adequate.

The site is rolling and is similar to most other agricultural in the area. According to flood maps from the county Property Appraiser, the subject has approximately 10% within Flood Zone "A" and designated as flood prone areas. The remainder of the parcel is in Flood Zone X. Approximately 985 acres or 27% of the property is in jurisdictional wetlands.

The appraisers have provided good descriptions of the site in their appraisals.

ZONING/FUTURE LAND USE

The subject is positioned in and governed by jurisdiction and comprehensive plans of both Leon and Jefferson County.

The subject is zoned Agriculture-20 (AGRI-20). The Environmentally Sensitive Areas, including wetlands, shall be conserved by prohibiting, where other alternatives for development exist, and development or dredging and filling which would alter the natural function of a wetland. The maximum density under this designation is 1 dwelling unit per 20 acres.

Both appraisers have provided a detailed description of the uses allowed within the Zoning/Future Land Use. Please refer to each report for an in-depth discussion of what is allowed. The subject's current use of recreational and agricultural is consistent with these designations.

EASEMENTS, RESERVATIONS AND RESTRICTIONS

There are no known easements that would adversely affect the use of the property. The conservation easement will be in force in the after valuation and is restrictive on the subject property in that it limits development and subdivision and prohibits timber harvest within the natural areas.

The title insurance commitment dated March 20, 2023, makes several exceptions for Restrictive Covenants and Easements. These items are typical and do not adversely impact market value.

ASSESSMENT INFORMATION (2022)

The following table reflects the assessment information for the subject parcels:

Parcel ID	Size (AC)	Just/Market	Assessed	Taxable	Taxes
01-1S-4E-0000-0010-0000	640.00	\$640,000	\$172,149	\$172,149	\$2,361.16
02-1S-4E-0000-0010-0000	485.44	\$485,440	\$108,781	\$109,781	\$1,505.73
03-1S-4E-0000-0014-0000	68.00	\$136,000	\$16,740	\$16,740	\$229.60
10-1S-4E-0000-0014-0000	94.91	\$189,820	\$27,695	\$27,695	\$379.87
11-1S-4E-0000-0010-0000	631.00	\$631,000	\$156,581	\$156,581	\$2,147.63
12-1S-4E-0000-0011-0000	599.85	\$599,850	\$115,854	\$115,584	\$1,589.03
13-1S-4E-0000-0012-0000	145.45	\$261,810	\$41,979	\$41,979	\$575.78
18-1S-5E-0000-0022-0000	16.81	\$67,240	\$3,127	\$3,127	\$42.89
25-1N-4E-0000-0151-0000	40.00	\$212,537	\$119,315	\$119,315	\$1,942.14
26-1N-4E-0000-0011-0000	73.00	\$219,000	\$22,599	\$22,599	\$302.94
35-1N-4E-0000-0010-0000	355.95	\$747,495	\$95,245	\$95,245	\$1,276.77
36-1N-4E-0000-0030-0000	595.50	\$1,250,550	\$102,098	\$102,098	\$1,368.63
Totals:	3745.91	\$5,440,742	\$982,163	\$982,893	\$13,722.17

[2022 Assessment Information - Jefferson County, Florida]

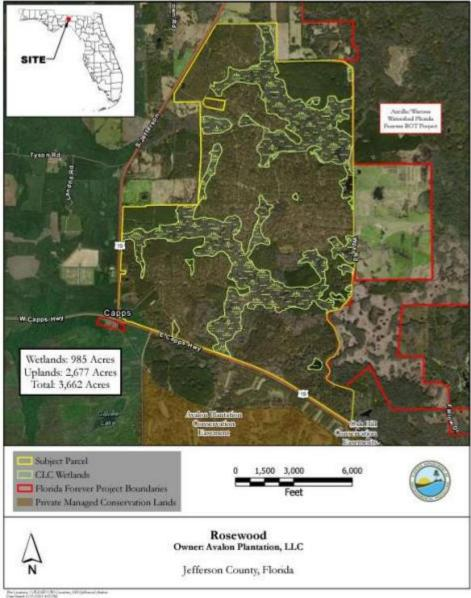
MEMORANDUM Frances Alford April 6, 2023 Page Six (6)

The following maps are from the appraisers' reports and depict the location of the subject tract:



Frances Alford April 6, 2023 Page Seven (7)

Aerial Map



Construction (1971) 141

Frances Alford April 6, 2023 Page Eight (8)

The photos on the next several pages were taken at the time of the inspection and are from the Albright report.



Photo 1: View of Hwy 19 as it extends S to E Capps Hwy; subject property at left in photo.




Photo 2: View, facing SE, of SLY entrance to subject on Hwy 19 (just N of E Capps Hwy).

Frances Alford April 6, 2023 Page Nine (9)



Photo 5: View of WPA Rd as it extends E from Hwy 19; subject's NW corner at this intersection (wooded area in distance).



Photo 6: Representative interior view of car trail system and pine plantation.

Frances Alford April 6, 2023 Page Ten (10)



Photo7: Representative view of wooded wetland area.



Photo 8: Alternative view of well managed pine plantation.

Frances Alford April 6, 2023 Page Eleven (11)



Photo 9: Representative view of small creek extending through the site.



Photo 10: Approximate location of 10 AC "in holding" parcel which is excluded from the subject of this analysis (toward the NW portion of the site).

Frances Alford April 6, 2023 Page Twelve (12)



Photo 9: View, facing E, of small residence located at the N extreme of the subject property.

MEMORANDUM Frances Alford April 6, 2023 Page Thirteen (13)

"AS IS"/ "BEFORE" VALUE VALUATION OF THE PROPERTY BEFORE THE RESTRICTIVE EASEMENT

Since the property is first being valued in "as is" condition, without consideration for the impact of the proposed restrictive easement, the property was appraised in a traditional manner. The highest and best use was determined and sales with a similar highest and best use were used by the appraiser.

HIGHEST AND BEST USE-BEFORE

The concept of highest and best use is based upon the premise that a property should be valued based on the use which will produce the highest market value and the greatest financial return. This use must be legally permissible, physically possible, financially feasible and maximally productive.

Mr. Griffith concluded that the highest and best use analysis was for continued use as agricultural/silvicultural/recreational use.

Mr. Albright also concluded that the highest and best use was for continued agricultural/recreational use (quail plantation) with potential for future residential division.

Both appraisers recognize the limited development potential of the tract. They agree that the tract is suitable only for continued use as a recreational tract (quail plantation) silvicultural and agricultural at the present time. Based on my familiarity with the area and current trends, I concur with this conclusion.

BEFORE VALUATION-GRIFFITH APPRAISAL

Since the property is vacant, the sales comparison approach was relied upon. Mr. Griffith analyzed four sales which ranged in size from 1,145.13 acres to 4,563.35 acres. The sales occurred between November 2020 and April 2022. Prior to adjustments, the sales ranged in price per acre from \$3,645 to \$6,288. Mr. Griffith considered adjustments for conditions of sale, financing, market conditions, location, frontage/water, size, wetlands, highest and best use, utility, road frontage/access, improvements, timber, utilities and use/zoning. He applied qualitative adjustments to the sales and concluded that one sale was inferior and three sales were superior. Mr. Griffith concluded a value of \$5,600 per acre. This reflected a value indication of \$20,507,000 (RD). Mr. Griffith's conclusion is reasonable and is well supported. His sales share the same highest and best use as the subject.

MEMORANDUM Frances Alford April 6, 2023 Page Fourteen (14)

BEFORE VALUATION-ALBRIGHT APPRAISAL

Mr. Albright analyzed four sales which ranged in size from 1,145 acres to 4,387 acres. The sales occurred between May 2021 and June 2022. Prior to adjustments, the sales ranged in price per acre from \$5,823 to \$6,288. Mr. Albright considered adjustments for property rights, financing, conditions of sale, time/market conditions, location, size, shape/configuration, landscape/aesthetics, upland percentage, improvements, and entitlements. Mr. Albright concluded to a value towards the lower tendency of the range at \$5,800 per acre. This reflected a value indication of \$21,240,000. Mr. Albright's conclusion is reasonable and is well supported. His sales share the same highest and best use as the subject.

Three of Mr. Albright's sales were used by Mr. Griffith.

The following table summarizes the "Before" value conclusions reached by the appraisers:

Appraiser	Before Value
Griffith	\$20,507,000
Albright	\$21,240,000

"SUBJECT TO"/ "AFTER" VALUE VALUATION OF THE PROPERTY AFTER THE RESTRICTIVE EASEMENT

The subject parcel is proposed to be encumbered with a restrictive easement. The value of the restrictive easement is based on a "before" and "after" analysis of the property. This process involved appraising the subject property in the "before" situation as not encumbered by the easement, and then appraising the tract as if the easement is in place. The difference between the two figures represents the value associated with the acquired easement rights.

In a typical valuation after a proposed conservation/restrictive easement is in place, appraisers consider sales of tracts which sold either

- with a restrictive easement in place similar to that of the proposed subject easement or
- with a similar highest and best use to that of the subject, in that there was no likelihood of development either due to environmental issues, topography or location.

Each appraiser has prepared a summary of the impact which the proposed project easement will have on the property. Their summaries follow:

SUMMARY OF RIGHTS AS PREPARED BY MR. GRIFFITH Page 1

	COMPARISON OF RIGHTS BEFORE AND AFTER CONSERVATON EASEMENT		
RIGHT	BEFORE	AFTER	IMPACT
Transferability Division of Property	Owner has the right to sell, rent or mortgage. Owner has the right to Subdivide into 183, 20 acre residential parcels	Owner must notify Grantee of intent to sell. Only 3 subdivisions are allowed of not less than 1,000 acres	Insignificant Minimal Impact since there is limited demand
Development Rights & Entitlements	Development potential is one dwelling unit per 20 acres.	Only six residential homes with a maximum of 15,000 SF of impervious areas.	Minimal Impact since there is limited development potential
Construction	Development as permitted by the current zoning ordinance	Only six permanent residential units permitted	Minimal Impact since there is limited development potential
Agricultural Uses	Silviculture and agricultural are allowed.	Current silviculture and agricultural activities are allowed in upland areas consisting of 2,677 acres.	Minor impact.
Expansion of Agricultural uses in Upland Areas	Permitted.	Cannot expand to a more significant agricultural use.	Minor impact to reflect best management practices.
Roads	Permitted in accordance with zoning.	Only existing roads	Insignificant
Hunting Rights	Permitted in accordance with state and local laws	Permitted.	None.
Commercial Mining	Not permitted	Not permitted	None
Public Access/Quiet Enjoyment	Public access permitted only with owner's approval.	Public access permitted only with owner's approval, except for on- going monitoring.	Minor impact

SUMMARY OF RIGHTS AS PREPARED BY MR. GRIFFITH Page 2

Timber/Land Clearing	Allowed	No harvesting in natural areas consisting of 985 acres	Minor impact since minor timber value in wetland areas
Control of Exotics	Property owner's discretion	Control to greatest degree possible	Slight impact since it is in the best interest to control exotics for silviculture
Carbon Credits	Allowed before the conservation easement	Same	No impact
Mitigation Bank	Allowed	Prohibited after the easement	Minor impact

SUMMARY OF RIGHTS AS PREPARED BY MR. ALBRIGHT

Rights	"Before"	"After"	Impact
Transferability	Owner has unlimited rights to sell, lease or mortgage.	Owner has right to sell, lease or mortgage. Grantee (State of Florida) has the right of first refusal.	Minimal as the owner retains rights to sell, lease or mortgage.
Subdivision	Owner has the right to subdivide the property as permitted by future land use and zoning regulations.	Owner retains the right to divide the property into a total of (3) parcels with each parcel no less than 1,000 AC.	Significant as the owner loses all rights to subdivide the property (particularly relevant due to the size of the subject tract).
Future Development Rights	Owner has the right to develop the maximum number of residences and related structures as permitted by current county regulations (maximum density of 1 unit per 20 AC).	Owner loses all future development rights with the exception of the right for (6) new residential areas. Residential areas include residence, driveway and outbuildings (15,000 cumulative SF each on 5 AC envelopes).	Significant as the owner loses a significant level of rights to develop the property for any use.
Site Development	Essentially unlimited ability to develop additional roads and other supporting site improvements (docks, fences, drainage, etc).	Continued use of existing site improvements with new development limited to the right to construct a new duck pond of no more than 50 AC.	Moderately significant.
Access to Property	Owner has exclusive rights to access the property and control other access.	Owner has the right to control and restrict public access; however, easement holder has right of access and periodic inspection given reasonable notice.	Moderate considering the owner currently can control public access and the easement holder's entry will only likely be occasional and not intrusive.
Agricultural Use	Owner has the right to maintain agricultural uses consistent with current zoning regulations.	Owner may continue existing silviculture operations within upland areas.	Low to moderate impact on value as timber production is the most appropriate agricultural use for the property.
Recreational Use (hunting)	Owner has rights to use property for recreation and hunting/fishing.	Owner has rights for continued recreational (hunting and fishing) use.	Minimal impact on value (owner retains recreational rights).
Mining or Excavation	Not permitted except by special use permit; no outstanding oil & gas reservations.	Exploration of oil, gas or other minerals is not permitted. Mining for materials is not permitted.	Relatively low level of impact acknowledging likely opposition to approval for mining or excavation. Also acknowledges very little foreseeable demand for oil, gas or mineral extraction.

The property is now being valued in "subject to" consideration for the impact of the proposed restrictive easement and the property was appraised in a traditional manner. The highest and best use was determined and sales with a similar highest and best use were used by the appraisers.

<u>MEMORANDUM</u> Frances Alford April 6, 2023 Page Nineteen (19)

HIGHEST AND BEST USE-AFTER

The proposed restriction requires that the appraisers re-visit their analysis of the highest and best use of the property, after the proposed easement is placed on the property. Both appraisers have again considered the four criteria of the highest and best use analysis (legally permissible, physically possible, financially feasible and maximally productive) and both are in agreement that the property with the proposed easement in place will continue to have a highest and best use of agricultural/silvicultural/recreational (quail hunting).

Both appraisers considered the rights that would be lost once the proposed easement is placed on the property. The conservation easement will cover the entire tract.

AFTER VALUATION-GRIFFITH APPRAISAL

Mr. Griffith analyzed four sales which ranged in size from 1,399.17 acres to 2,410 acres. The sales occurred between November 2018 and October 2021. Prior to adjustments, the sales ranged in price per acre from \$3,659 to \$5,643. Mr. Griffith considered adjustments for conditions of sale, financing, market conditions, location, frontage/water, size, wetlands, highest and best use, utility, conservation easement, road frontage/access, improvements, timber, utilities and use/zoning. He applied qualitative adjustments to the sales and concluded that two sales were inferior, and two sales were superior. Mr. Griffith concluded a value of \$4,500 per acre. This reflected a value indication of \$16,479,000. Mr. Griffith's conclusion is reasonable and is well supported. His sales share the same highest and best use as the subject.

AFTER VALUATION-ALBRIGHT APPRAISAL

Mr. Albright analyzed five sales which ranged in size from 1,270 acres to 9,500 acres (two transactions, 4,560 & 4,940). The sales occurred between March 2020 and November 2022. Prior to adjustments, the sales ranged in price per acre from \$3,659 to \$7,411. Mr. Albright considered adjustments for property rights, financing, condition of sale, time/market conditions, location, size, shape/configuration, landscape/aesthetics, upland percentage, improvements, and entitlements. Mr. Albright applied qualitative adjustments to the sales and concluded that one sale was inferior and four sales were superior. In the final analysis, he concluded towards the lower central tendency of the range of \$4,600 per acre. This reflected a value indication of \$16,845,000 (RD). Mr. Albright's conclusion is reasonable and is well supported. His sales share the same highest and best use as the subject.

The following table summarizes the value conclusions reached by the appraisers:

Appraisers	Before Value	After Value	Restrictive
			Easement Value
Griffith	\$20,507,000	\$16,479,000	\$4,028,000*
Albright	\$21,240,000	\$16,845,000	\$4,395,000*

*Both appraisals are subject to the hypothetical condition that the proposed easement exists in the after scenario.

MEMORANDUM Frances Alford April 6, 2023 Page Twenty (20)

HYPOTHEHETICAL CONDITIONS:

This appraisal and the review assume that a conservation easement, (as referenced in the appraisals), is placed on the subject property.

EXTRAORDINARY ASSUMPTIONS:

The proposed Conservation Easement provided to the appraisers reflects a draft copy only and has not been accepted by the parties involve. Therefore, it is an assumption of this valuation and this review that the finalized Conservation Easement will be significantly similar to the draft version. If the terms and conditions of the Conservation Easement are revised or amended, the appraisers and the reviewer reserve the right to revise the analysis and valuation based upon these changes. <u>MEMORANDUM</u> Frances Alford April 6, 2023 Page Twenty-one (21)

The scope of the review involves developing an opinion to address the five specific qualities in the work under review. These include completeness, accuracy, adequacy, relevance and reasonableness.

- Completeness: Both appraisal reports satisfy the requirements of the Supplemental Appraisal Standards for the Board of Trustees and the Uniform Standards of Professional Appraisal Practice.
- Accuracy: Overall, the reports meet the general requirements described in the appraisal instructions specific to the assignment and accurately reflect the assignment conditions. The math and analysis with the reports is accurate. The reports accurately discuss the approaches to value used, and those not used. The valuation methodologies used are appropriate and correctly applied.
- Adequacy: The work presented in each appraisal report meets the minimum requirements for its intended use. Following the stated scope of work in the appraisals, and in compliance with the Supplemental Appraisal Standards for the Board of Trustees (March 2016), the documentation, verification, information, data, support and analysis in each report is adequate and meets minimum requirements.
- Relevance: Overall, the appraisal reports contain significant data and reasonable analysis that is appropriate and relevant to the conclusions and opinions. The Sales Comparison Approach was relevant and applicable in both appraisal reports, as it mirrors the thinking of buyers and sellers in the marketplace. Qualitative analysis of the subject and sales was used in both appraisals, in which the appraisers relied upon logical reasoning to differentiate the magnitude of a positive or negative adjustment in certain areas of adjustment. Neither appraiser considered the Cost or Income approach to value, as they were not considered relevant to the valuation of vacant land.
- Reasonableness: The data, analyses, conclusions and opinions of value in both reports are considered reasonable and adequately supported overall.

Based on these conclusions, I final both appraisal reports for the subject property to be reasonably supported, appropriately analyzed and adequately performed in accordance with generally accepted appraisal practices. Further, I find the opinions of value to be credible and adequately supported given the scope of work, and the intended use of the appraisal.

Therefore, it is my opinion that the appraisals adequately meet the requirements of the Supplemental Appraisal Standards for Board of Trustees, revised March 2016, the Uniform Standards of Professional Appraisal Practice (2020-2021), effective until December 31, 2023.

THE REVIEWER APPROVES THE APPRAISAL REPORTS

Frances Alford April 6, 2023 Page Twenty-two (22)

CERTIFICATION

I certify that, to the best of my knowledge and belief:

- The statements of fact contained in this report are true and correct.
- The reported analyses, opinions, and conclusions are limited only by the reported assumptions and limiting conditions and are my personal, impartial, and unbiased professional analyses, opinions, and conclusions.
- I have no present or prospective interest in the property that is the subject of the work under review and no personal interest with respect to the parties involved.
- I have no bias with respect to the property that is the subject of the work under review or to the parties involved with this assignment.
- My engagement in this assignment was not contingent upon developing or reporting predetermined results.
- My compensation is not contingent on an action or event resulting from the analyses, opinions, or conclusions in this review or from its use.
- My compensation for completing this assignment is not contingent upon the development or reporting of predetermined assignment results or assignment results that favors the cause of the client, the attainment of a stipulated result, or the occurrence of a subsequent event directly related to the intended use of this appraisal review.
- My analyses, opinions, and conclusions were developed, and this report has been prepared, in conformity with the *Uniform Standards of Professional Appraisal Practice*.
- I have made a personal inspection of the subject of the work under review.
- No one provided significant appraisal or appraisal review assistance to the person signing this certification.
- The reported analyses, opinions, and conclusions were developed, and this report has been prepared, in conformity with the Code of Professional Ethics and Standards of Professional Appraisal Practice of the Appraisal Institute.
- The use of this report is subject to the requirements of the Appraisal Institute relating to review by its duly authorized representatives.
- As of the date of this report, I **have** completed the continuing education program for Designated Members of the Appraisal Institute.

The appraisals reviewed are in substantial compliance with the Uniform Standards of Professional Appraisal Practice, the Supplemental Appraisal Standards for the Board of Trustees, as well as Rule 18-1.006, Florida Administrative Code (FAC).

Rhondallenolt

Rhonda A. Carroll, MAI, AI-GRS, AI-RRS State Certified General Real Estate Appraiser RZ 459 April 6, 2023 Date

> ATTACHMENT 4 PAGE 53

Date OPTION AGREEMENT FOR SALE AND PURCHASE

WHEREAS, Avalon Plantation, LLC, a Georgia limited liability company, is/are the owner(s) in fee simple absolute of certain lands in Jefferson County, Florida more particularly described below; and

WHEREAS, the owner(s) intend(s) that the conservation values of the referenced property be preserved and maintained by the continuation of land use patterns existing at the time of this grant that do not significantly impair or interfere with the property's conservation values; and

WHEREAS, the owner(s) further intend(s), as owner(s) of the property described in this Option Agreement, to convey to the Board of Trustees of the Internal Improvement Trust Fund of the State of Florida the right to preserve and protect the conservation values of the referenced property in perpetuity; and

WHEREAS, the Board of Trustees of the Internal Improvement Trust Fund of the State of Florida is authorized to acquire conservation easements for the purpose of protecting natural, scenic or open space values of real property, assuring its availability for agricultural, forest, recreational or open space use, protecting natural resources, maintaining or enhancing air or water quality, or preserving sites or properties of historical, architectural, archaeological or cultural significance; and

WHEREAS, the Board of Trustees of the Internal Improvement Trust Fund of the State of Florida desires to honor the intentions of the owners to preserve and protect in perpetuity the conservation values of the property for the benefit of this generation, the generations to come and the people of the State of Florida, pursuant to section 704.06, Florida Statutes;

NOW, THEREFORE:

THIS AGREEMENT is made this ______ day of ______, 2023, between AVALON PLANTATION, LLC, a Georgia limited liability company, whose address is 133 Luckie Street, Atlanta, Georgia, 30303, as "Seller" and the BOARD OF TRUSTEES OF THE INTERNAL IMPROVEMENT TRUST FUND OF THE STATE OF FLORIDA ("Trustees"), whose address is Florida Department of Environmental Protection, Division of State Lands, 3900 Commonwealth Blvd., Mail Station 115, Tallahassee, Florida 32399-3000, as "Buyer". Buyer's agent in all matters shall be the Division of State Lands of the Florida Department of Environmental Protection ("DSL").

1. <u>GRANT OF OPTION</u>. Seller hereby grants to Buyer the exclusive option to purchase a perpetual conservation easement (the "Easement") in the real property located in Jefferson County, Florida, described in Exhibit "A", (the "Property"), in accordance with the provisions of this Agreement. This Option Agreement becomes legally binding on execution of this Agreement, but exercise of the option is subject to approval by Buyer and is effective only if DSL gives written notice of exercise to Seller.

2. <u>OPTION TERMS.</u> The consideration for the option granted by this Agreement is \$100.00 ("Option Payment"). Upon execution of this Option Agreement by DSL, DSL will apply to the Chief Financial Officer for a state warrant in the amount of the Option Payment, which, will be forwarded to the escrow agent to hold for the benefit of Seller. The Option Payment is non-refundable such that Seller shall be entitled to retain the Option Payment regardless of whether Buyer exercises the Option; Provided, however, the Option Payment shall be credited toward the purchase price at closing if Buyer timely exercises the option as discussed below. The option may be exercised during the period beginning with Buyer's approval of this Agreement at a regularly scheduled meeting of the Governor and Cabinet sitting as the Trustees and ending 120 days after Buyer's approval of this Agreement ("Option Expiration Date"), unless extended by other provisions of this Agreement. If Buyer's funds in the amount of the purchase price (as hereinafter defined in paragraph 3.A.) are not available by the Option Expiration Date the period of exercise of the option may be extended until such funds become available, not to exceed 60 days after the Option Expiration Date, by written notice to Seller. If Buyer's funds are not available at the end of the 60-day extension, then this Agreement shall terminate and neither party shall have further obligations under the provisions of this Agreement. If Buyer does not exercise its option by the Option Expiration Date, as extended if applicable, then the escrow agent is directed to

release and disburse the Option Payment to Seller the following day. If Buyer does timely exercise its option, then escrow agent shall credit the Option Payment toward the purchase price paid by Buyer at closing.

3.A. <u>PURCHASE PRICE</u>. The purchase price for the Easement is THREE MILLION EIGHT HUNDRED THIRTY EIGHT THOUSAND SEVEN HUNDRED TWENTY FIVE AND NO/100 DOLLARS (\$3,838,725.00) ("Initial Purchase Price") which, after credit for the Option Payment, will be paid at closing. Seller hereby authorizes Buyer to issue a state warrant for the Purchase Price directly to an escrow agent who is authorized by law to receive such payment, and who is acceptable to Buyer, and to require the escrow agent to pay Seller's expenses of sale. The Initial Purchase Price is subject to adjustment in accordance with paragraph 3.B. This Agreement is contingent upon approval of the Final Adjusted Purchase Price, hereinafter defined, by Buyer and upon confirmation that the Final Adjusted Purchase Price is not in excess of the maximum value of the Easement as determined in accordance with Section 253.025, Florida Statutes ("DSL Approved Value"). The determination of the DSL Approved Value and the Final Adjusted Purchase Price can only be made after the completion and DSL's approval of the survey required in paragraph 5.

3.B. <u>ADJUSTMENT OF PURCHASE PRICE</u>. If, prior to closing, DSL determines that the Initial Purchase Price exceeds the DSL Approved Value of the Easement, the Initial Purchase Price will be reduced to the DSL Approved Value of the Easement (herein the "Final Adjusted Purchase Price"). If the Final Adjusted Purchase Price is less than 98% of the Initial Purchase Price because of the adjustment provided for in this paragraph 3.B., Seller shall, in Seller's sole discretion, have the right to terminate this Agreement and neither party shall have any further obligations under this Agreement. If Seller elects to terminate this Agreement, Seller shall provide written notice to DSL of Seller's election to terminate this Agreement within 10 days after Seller's receipt of written notice from DSL of the Final Adjusted Purchase Price. If Seller fails to give Buyer a written notice of terminate this Agreement based upon a reduction in the Initial Purchase Price pursuant to the provisions of this paragraph 3.B. The Final Adjusted Purchase Price as calculated in this paragraph 3.B. is subject to further adjustment in accordance with the provisions of this Agreement. The Initial Purchase Price and the Final Adjusted Purchase Price, whichever is applicable depending on whether or not an adjustment has occurred under the provisions of this paragraph 3.B. are hereinafter referred to as the "Purchase Price".

4.A. <u>ENVIRONMENTAL SITE ASSESSMENT</u>. Buyer, prior to the exercise of the option and at its sole cost and expense, may conduct an environmental site assessment of the Property to determine the existence and extent, if any, of any Hazardous Materials on the Property. Subject to the terms of paragraph 4.B, if further investigations, testing, monitoring or environmental site assessments are required by DSL to determine the existence or extent of Hazardous Materials on the Property, Buyer, at its sole option may elect to extend the Option Expiration Date to conduct such procedures at the Buyer's sole cost and expense. Seller reserves the right to be present, itself or through its employees, agents or other representatives, at the Property for any and all such investigations, testing, monitoring, or assessments. For purposes of this Agreement "Hazardous Materials" shall mean any hazardous or toxic substance, material or waste of any kind or any other substance which is regulated by any Environmental Law (as hereinafter defined in paragraph 4.B.).

4.B. HAZARDOUS MATERIALS. If the environmental site assessment provided for in paragraph 4.A. confirms the presence of Hazardous Materials on the Property, either party, at its sole option, may elect to terminate this Agreement and neither party shall have any further obligations under this Agreement. Should neither party elect not to terminate this Agreement, Seller shall, at Seller's sole cost and expense and prior to the exercise of the option and closing, promptly commence and diligently pursue any assessment, clean up and monitoring of the Property necessary to bring the Property into full compliance with Environmental Law. "Environmental Law" shall mean all federal, state and local laws, including statutes, regulations, ordinances, codes, rules, judgments, orders, decrees, permits, concessions, grants, franchises, licenses, agreements and other governmental restrictions relating to the protection of the environment or human health, welfare or safety, or to the emission, discharge, seepage, release or threatened release of any contaminant, solid waste, hazardous waste, pollutant, irritant, petroleum product, waste product, radioactive material, flammable or corrosive substance, carcinogen, explosive, polychlorinated biphenyl, asbestos, hazardous or toxic substance, material or waste of any kind into the environment, including, without limitation, ambient air, surface water, ground water, or land including, but not limited to, the Federal Solid Waste Disposal Act, the Federal Clean Air Act, the Federal Clean Water Act, the Federal Resource and Conservation and Recovery Act of 1976, the Hazardous and Solid Waste Amendments of 1984, the Federal Comprehensive Environmental Response, Compensation and Liability Act of 1980, the Federal Superfund Amendments and Reauthorization Act of 1986, Chapters 161, 253, 373, 376 and 403, Florida Statutes, Rules of the U.S. Environmental Protection Agency, Rules of

Page 2 of 11

the Florida Department of Environmental Protection, and the rules of the Florida water management districts now or at any time hereafter in effect.

Further, if neither party elects to terminate this Agreement as provided above, Seller shall indemnify and save harmless and defend Buyer, its officers, servants, agents and employees from and against any and all claims, suits, actions, damages, liabilities, expenditures or causes of action of whatsoever kind arising from Hazardous Materials placed on the Property prior to closing whether the Hazardous Materials are discovered prior to or after closing. Seller shall defend, at Seller's sole cost and expense, any legal action, claim or proceeding instituted by any person against Buyer as a result of any claim, suit, or cause of action for injuries to body, life, limb or property for which Hazardous Materials placed on the Property prior to closing are alleged to be a contributing legal cause. Seller shall save Buyer harmless from and against all judgments, orders, decrees, attorney's fees, costs, expenses and liabilities in and about any such claim, suit, investigation or defense thereof, which may be entered, incurred or assessed as a result of the foregoing. If Hazardous Materials placed on the Property prior to closing are discovered after closing, Seller shall remain obligated hereunder, with such obligation to survive the closing and delivery and recording of the deed described in paragraph 8. of this Agreement, to diligently pursue and accomplish the clean-up of Hazardous Materials in a manner consistent with all applicable Environmental Laws and at Seller's sole cost and expense. However, should the estimated cost to Seller of clean-up of Hazardous Materials exceed a sum which is equal to 2% of the Initial Purchase Price as stated in paragraph 3.A. Seller may elect to terminate this Agreement and neither party shall have any further obligations under this Agreement.

Any limitation herein on Seller's contractual obligation to indemnify Buyer as specified in this paragraph 4.B. shall not be construed to limit Seller's legal liability under any Environmental Law for Hazardous Materials located on the Property or to limit Buyer's legal and equitable remedies against Seller under any Environmental Law for Hazardous Materials located on the Property.

5. <u>SURVEY</u>. Buyer may have the Property surveyed at its expense. If the survey ("Survey"), certified by professional surveyor and mapper licensed by the State of Florida, shows any reduction in acreage from the appraised acreage to the surveyed acreage, any encroachment on the Property or that improvements intended to be located on the Property encroach on the land of others, the same shall be treated as a title defect.

6. <u>TITLE INSURANCE</u>. Buyer may provide a marketable title insurance commitment, to be followed by an owner's marketable title insurance policy (ALTA Form "B" with Florida revisions) from a title insurance company approved by DSL, insuring marketable title to the Property in the amount of the Purchase Price at Buyer's expense.

7. <u>DEFECTS IN TITLE</u>. If the title insurance commitment or Survey furnished pursuant to this Agreement discloses any defects in title which are not acceptable to Buyer, Seller shall, within 90 days after notice from Buyer, remove said defects in title. Seller agrees to use diligent effort to correct the defects in title within the time provided therefor (except that Seller shall not be required to bring any lawsuits to eliminate defects in title). If Seller is unsuccessful in removing the title defects within said time, Buyer shall have the option to either: (a) accept the title as it then is with no reduction in the Purchase Price, (b) extend the amount of time Seller has to remove the defects in title, (c) cut out the affected portion of the Property and reduce the Purchase Price by an amount equal to the product of the Purchase Price per acre for the acres being cut out, multiplied by the acreage cut out, or (d) terminate this Agreement, thereupon releasing Buyer and Seller from all further obligations under this Agreement. If Seller fails to make a diligent effort to remove the title defects, Seller shall be in default and the provisions of paragraph 17 of this Agreement shall apply.

8. <u>INTEREST CONVEYED</u>. At closing, Seller shall execute and deliver to Buyer a perpetual, enforceable conservation easement in substantially the same form as attached hereto as Exhibit "B", free and clear of all liens, reservations, restrictions, easements, leases, tenancies and other encumbrances, except for those that are acceptable encumbrances in the sole discretion of Buyer and do not impair the marketability of the title to the Easement, and the lien of ad valorem taxes for the year of closing that are not yet due and payable.

8.1 <u>SUBORDINATION</u>. If at the time of conveyance of the Easement, the Property is subject to a mortgage or other liens and encumbrances not accepted by Buyer and Seller elects to subordinate the such encumbrances rather than satisfy them at closing, Seller shall obtain the agreement of the holder of such encumbrances, by separate instrument that will be recorded immediately after the Easement, to subordinate its rights in the Property to the Easement to the extent necessary to permit the Buyer to enforce the purpose of the Easement in perpetuity and to prevent any modification or extinguishment of the Easement by the exercise of any superior rights of the holder. The priority of any existing mortgage with respect to any valid claim on the part of the mortgage holder to the proceeds of Page 3 of 11

BLA# 328720 – Avalon Plantation, LLC (St. Joe) Project Name: Avalon any sale, condemnation proceedings, or insurance or to the leases, rents, and profits of the Property shall not be affected by the Easement, and any lien that may be created by Buyer's exercise of any of its rights under this Option Agreement or by Buyer's rights under the provisions of the Easement shall be junior to any such existing mortgage. Upon request, Buyer agrees to subordinate its rights under this Option Agreement and the Easement to the rights of any future mortgage holders or beneficiaries of deeds of trust to the proceeds, leases, rents, and profits described above and likewise to subordinate its rights under any lien and to execute any documents required with respect to such subordination, except that the priority of any lien created by Buyer's exercise of any of its rights under this Option Agreement or Buyer's rights under the provisions of the Easement prior to the creation of a mortgage or deed of trust shall not be affected thereby, nor shall this Option Agreement or the Easement be subordinated in any other respect.

9. **PREPARATION OF CLOSING DOCUMENTS.** Upon execution of this Agreement, Seller shall submit to Buyer a properly completed and executed beneficial interest affidavit and disclosure statement as required by Sections 286.23, 375.031(1) and 380.08(2), Florida Statutes. Buyer shall prepare the easement described in paragraph 8 of this Agreement, Buyer's and Seller's closing statements and the title, possession and lien affidavit certified to Buyer and title insurer and an environmental affidavit on DSL forms provided by DSL.

9.1 <u>BASELINE DOCUMENTATION.</u> Buyer shall prepare baseline documentation adequately documenting the condition of the Property at the date of closing. Seller shall have an opportunity to review and comment on the baseline documentation. The cost of the baseline documentation shall be borne by Buyer. If the form of conservation easement provides for use of a management plan, the management plan shall be prepared as a part of the baseline documentation and the cost therefor absorbed in the same manner the cost of the baseline documentation is absorbed.

10. <u>DSL REVIEW FOR CLOSING</u>. DSL will approve or reject each item required for closing under this Agreement. If DSL rejects an item for closing which was submitted by the Seller, Seller will have 30 days thereafter to remove and resubmit any rejected item. If Seller fails to timely deliver any items required of Seller, or DSL rejects any item after delivery, the Option Expiration Date shall be extended until DSL approves Seller's documents or until Buyer elects to terminate the Agreement.

11. <u>EXPENSES</u>. Seller will pay the documentary revenue stamp tax and all other taxes or costs associated with the conveyance, including the cost of recording the Easement described in paragraph 8. of this Agreement and any other recordable instruments that DSL deems necessary to assure good and marketable title to the Easement.

12. <u>TAXES AND ASSESSMENTS</u>. At closing, Seller shall satisfy all real estate taxes and assessments that are a lien against the Property. Ad valorem taxes on the Property and any assessments on the Property for the year of closing and for all subsequent years shall be and remain the expense of Seller.

13. <u>CLOSING PLACE AND DATE</u>. The closing shall be on or before 15 days after Buyer exercises the option; provided, however, that if a defect exists in the title to the Property, title commitment, Survey, environmental site assessment, or any documents required to be provided or completed and executed, the closing shall occur either on the original closing date or within 60 days after receipt of documentation removing the defects, whichever is later. Buyer shall set the date, time and place of closing.

14. <u>RISK OF LOSS AND CONDITION OF PROPERTY</u>. Seller assumes all risk of loss or damage to the Property and warrants that the conservation easement shall be transferred and conveyed to Buyer in the same or essentially the same condition as of the date of Seller's execution of this Agreement, ordinary wear and tear excepted. If the condition of the Property is altered, by an act of God or other natural force beyond the control of Seller, however, Buyer may elect, at its sole option, to terminate this Agreement and neither party shall have any further obligations under this Agreement. Seller represents and warrants that there are no parties other than Seller in occupancy or possession of any part of the Property. Seller warrants that there are no facts known to Seller materially affecting the value of the conservation easement or the Property that are not readily observable by Buyer or which have not been disclosed to Buyer. Seller warrants that any billboards on the property shall be removed prior to closing.

Seller agrees to clean up and remove all abandoned personal property, refuse, garbage, junk, rubbish, trash and debris (hereafter, "trash and debris") from the Property to the satisfaction of DSL prior to the exercise of the option by Buyer. If the Seller does not remove all trash and debris from the Property prior to closing, Buyer at its sole option, may elect to: (a) deduct the expense necessary to remove trash and debris from the Seller's proceeds of sale up to but not to exceed 5% of the Initial Purchase Price and proceed to close, with the Buyer incurring any additional expenses necessary to remove all trash and debris and clean up the Property subsequent to closing, (b) extend the amount of

Page 4 of 11

time the Seller has to remove all trash and debris from the Property, (c) terminate this Agreement, and neither party shall have any further obligations under the Agreement.

15. <u>RIGHT TO ENTER PROPERTY AND POSSESSION</u>. Seller agrees that from the date this Agreement is executed by Seller, Buyer and its agents, upon reasonable notice, shall have the right to enter the Property for all lawful purposes in connection with this Agreement.

16. <u>ACCESS</u>. Seller warrants that there is legal and practical ingress and egress for the Property over public roads or valid, recorded easements for the use and benefit of and as an appurtenance to the Property.

17. <u>DEFAULT</u>. If Seller defaults under this Agreement, Buyer may waive the default and proceed to closing, seek specific performance, or refuse to close and elect to receive the return of any money paid, each without waiving any action for damages, or any other remedy permitted by law or in equity resulting from Seller's default.

18. <u>BROKERS</u>. Seller warrants that no persons, firms, corporations or other entities are entitled to a real estate commission or other fees as a result of this Agreement or subsequent closing, except as accurately disclosed on the disclosure statement required in paragraph 9. Seller shall indemnify and hold Buyer harmless from any and all such claims, whether disclosed or undisclosed.

19. <u>RECORDING</u>. Buyer may record this Agreement, or notice of it, in the appropriate county or counties.

20. <u>ASSIGNMENT</u>. This Agreement may be assigned by Buyer, in which event Buyer will provide written notice of assignment to Seller. Seller may not assign this Agreement without the prior written consent of Buyer.

21. <u>TIME</u>. Time is of essence with regard to all dates or times set forth in this Agreement.

22. <u>SEVERABILITY</u>. If any of the provisions of this Agreement are deemed to be unenforceable and the unenforceability of said provisions does not adversely affect the purpose and intent of this Agreement, in Buyer's sole discretion, the enforceability of the remaining provisions of this Agreement shall not be affected.

23. <u>SUCCESSORS IN INTEREST</u>. This Agreement shall bind and inure to the benefit of Seller and Buyer and their respective heirs, legal representatives and successors. Whenever used, the singular shall include the plural and one gender shall include all genders.

ENTIRE AGREEMENT. This Agreement contains the entire agreement between the parties pertaining to 24. the subject matter contained in it and supersedes all prior and contemporaneous agreements, representations and understandings of the parties. No supplement, modification or amendment to this Agreement shall be binding unless executed in writing by the parties. Notwithstanding the foregoing, the parties acknowledge that the legal description contained in Exhibit "A" was prepared based upon historic chain of title information, without the benefit of a current survey of the Property. The parties agree that if, in the opinion of DSL, it becomes necessary to amend the legal description of the Property to correct errors, to more properly describe the Property, to cut out portions of the Property affected by title defects unacceptable to Buyer or which cannot be timely cured by the Seller, or to otherwise revise the legal description of the Property, the legal description to be used in the Survey (if any) and in the closing instruments required by this Agreement shall be revised by or at the direction of DSL, and shall be subject to the final approval of DSL. Anything to the contrary hereinabove notwithstanding, such a revision of the legal description of the Property shall not require a written amendment to this Agreement. In such event, the Seller's execution and delivery of the closing instruments containing the revised legal description and the Buyer's acceptance of said instruments and of the final Survey (if any) containing the revised legal description shall constitute a full and complete ratification and acceptance of the revised legal description of the Property by the parties.

Seller acknowledges that the Trustees have made various delegations of power for the purpose of land acquisition, and not all representatives of the Trustees or the DSL have authority to act in all situations. Consequently, this Agreement may be terminated by the Trustees pursuant to any provision therefor contained in this Agreement only in writing signed by the person or persons who signed this Agreement on behalf of the Trustees or that person's successor.

25. <u>WAIVER</u>. Failure of Buyer to insist upon strict performance of any covenant or condition of this Agreement, or to exercise any right herein contained, shall not be construed as a waiver or relinquishment for the future of any such covenant, condition or right; but the same shall remain in full force and effect.

Page 5 of 11

26. <u>AGREEMENT EFFECTIVE</u>. This Agreement or any modification, amendment or alteration thereto, shall not be effective or binding upon any of the parties hereto until it has been executed by all of the parties hereto and approved by or on behalf of the Board of Trustees of the Internal Improvement Trust Fund of the State of Florida.

27. <u>COUNTERPARTS</u>. This Agreement may be executed in one or more counterparts, but all such counterparts, when duly executed, shall constitute one and the same Agreement.

28. <u>ADDENDUM</u>. Any addendum attached hereto that is signed by the parties shall be deemed a part of this Agreement.

29. <u>NOTICE</u>. Whenever either party desires or is required to give notice unto the other, it must be given by written notice, and either delivered personally, transmitted via facsimile transmission, mailed postage prepaid, or sent by overnight courier to the appropriate address indicated on the first page of this Agreement, or such other address as is designated in writing by a party to this Agreement.

30. <u>CERTIFICATION REGARDING TERRORISM</u>. Seller hereby certifies that to the best of Seller's knowledge, after making all appropriate inquiries, Seller is in compliance with, and shall use all funds derived from the sale of the Property in compliance with all applicable anti-terrorism laws, regulations, rules and executive orders, including but not limited to, the USA Patriot Act of 2001, 18 U.S.C. sections 2339A-C, and U.S. Presidential Executive Orders 12947 and 13224.

31. <u>SURVIVAL</u>. The covenants, warranties, representations, indemnities and undertakings of Seller set forth in this Agreement shall survive the closing and the delivery and recording of the easement described in paragraph 8. of this Agreement.

IF THIS INSTRUMENT IS NOT EXECUTED BY THE SELLER, ON OR BEFORE **APRIL 24, 2023**, BUYER SHALL BE UNDER NO OBLIGATION TO ACCEPT THIS INSTRUMENT. BUYER'S EXECUTION OF THIS INSTRUMENT IS SUBJECT TO APPROVAL BY THE BOARD OF TRUSTEES OF THE INTERNAL IMPROVEMENT TRUST FUND OF THE STATE OF FLORIDA. THE EXERCISE OF THE OPTION PROVIDED FOR HEREIN IS SUBJECT TO: (1) CONFIRMATION THAT THE PURCHASE PRICE IS NOT IN EXCESS OF THE DSL APPROVED VALUE OF THE PROPERTY, AND (2) DSL APPROVAL OF ALL DOCUMENTS TO BE FURNISHED HEREUNDER. THE STATE OF FLORIDA'S PERFORMANCE AND OBLIGATION TO PAY UNDER THIS AGREEMENT IS CONTINGENT UPON AN ANNUAL APPROPRIATION BY THE LEGISLATURE AND UPON THE FUNDING OF THE APPROPRIATION THROUGH THE ISSUANCE OF FLORIDA FOREVER REVENUE BONDS BY THE STATE OF FLORIDA OR OTHER FUNDING AS PROVIDED BY THE LEGISLATURE.

THIS IS INTENDED TO BE A LEGALLY BINDING AGREEMENT WHEN DULY EXECUTED. IF NOT FULLY UNDERSTOOD, SEEK THE ADVICE OF AN ATTORNEY PRIOR TO SIGNING.

[SIGNATURE PAGE TO FOLLOW]

Page 6 of 11

SELLER

AVALON PLANTATION, LLC, A Georgia limited liability company

Pavid K. Withers/CFO Printed Name / Title

4/21/2023 Date signed by Seller

Phone No.

Margaret Bear Printed Name of Witness

Williams m nh Witness as to Seller

Anovec

Printed Name of Witness


STATE OF

COUNTY OF_____

The foregoing instrument was acknowledged before me by means of $[\Delta]$ physical presence or [] online notarization this 21^{2} day of Apn1, 20_{2} by 1000 by 1000 by 1000. Such person(s) (Notary Public must check applicable box):

is/are personally known to me. produced a current driver license(s). produced

(NOTARY PUBLIC SEAL)



as identification.
Onthill
Notary Public
Murette Lynn Vaughan

(Printed, Typed or Stamped Name of Notary Public)

Commission No.:

My Commission Expires:

1127 2026

J

BLA# 328720 - Avalon Plantation, LLC (St. Joe) Project Name: Avalon

BUYER

BOARD OF TRUSTEES OF THE INTERNAL IMPROVEMENT TRUST FUND OF THE STATE OF FLORIDA

BY DIVISION OF STATE LANDS OF THE STATE OF FLORIDA DEPARTMENT OF ENVIRONMENTAL PROTECTION

BY: _______ NAME: Callie DeHaven AS ITS: Director, Division of State Lands

Witness as to Buyer

Printed Name of Witness

Witness as to Buyer

Date signed by Buyer

Printed Name of Witness

Approved as to Form and Legality

By: _____

Date:

STATE OF FLORIDA

COUNTY OF LEON

The foregoing instrument was acknowledged before me by means of [] physical presence or [] online notarization this _____ day of _____, 20___ by Callie DeHaven, Director, Division of State Lands, the State of Florida Department of Environmental Protection, as agent for and on behalf of the Board of Trustees of the Internal Improvement Trust Fund of the State of Florida. She is personally known to me.

(NOTARY PUBLIC SEAL)

Notary Public

(Printed, Typed or Stamped Name of Notary Public)

Commission No.:

My Commission Expires:

Page 8 of 11

EXHIBIT "A" LEGAL DESCRIPTION OF PROPERTY

EXHIBIT A

The Land referred to herein below is situated in the County of Jefferson, State of Flonda, and is described as follows:

LOCATED IN TOWNSHIP 1 SOUTH, RANGE 4 EAST:

SECTION 9:

All of that portion of the Southeast 1/4 of said Section lying East of the following described line: Commence at the Northeast corner of said Southeast 1/4 thence run in a Southerly direction along the East line of said Southeast 1/4, 524.84 feet to the Point of Beginning; thence N 87°45'08" W 484.08 feet; thence S 26°14'59" W 324.15 feet; thence S 51°34'12" W 319.01 feet; thence S 74°27'46" W 173.13'; thence N 88°51'58" W 559.31 feet; thence S 54°03'44" W 85.12 feet; thence S 31°09'25" W 629.36 feet; thence S 58°52'54" W 89.77 feet; thence N 87°38'20" W 126.82 feet; thence S 13°09'25" W 629.36 feet; thence S 61°56'07" W 48.74 feet; thence S 27°43'28" W 45.03 feet; thence S 13°56'45" E 66.18 feet; thence S 43°00'09" E 127.24 feet; thence S 64°23'56" E 112.34 feet; thence S 77°05'12" E 160.03 feet; thence S 86°22'03" E 189.79 feet; S 77°35'46" E 69.10 feet; thence S 56°29'23" E 111.92 feet; thence S 41°41'56" E 54.90 feet; thence S 24°23'19" E 488.78 feet; thence S 16°05'33" E 194.62 feet to a point of intersection with the South line of said Southeast 1/4.

SECTION 10;

All of said Section lying South of US. Highway #27 (Also known as State Highway #20), except the following parcels:

Excepting therefrom: Begin at a point on the South boundary line of U.S. Road #27, where the said South boundary line of U.S. Road #27 intersects the Eastern boundary line of a dirt road running in a Southerly direction from the intersection of U.S. Road #27 with U.S. Road #19, and running thence in an Easterly direction along the South boundary of said U.S. Road #27 a distance of 312 feet; thence running in a Southerly direction and parallel with said dirt road a distance of 100 feet; thence running in a Westerly direction and parallel with U.S. Road #27 a distance of 312.00 feet, more or less, to the Eastern border of said dirt road; thence running in a Northerly direction along the Eastern border of said dirt road a distance of 100 feet, more or less, to the; point of beginning; said lands herein excepted being in the East Half of Section 10, Township 1 South of Range 4 East, and bounded on the North by U.S. Road #27 (also known as State Road #20), on the East and South by the lands of Pines of Avalon, LLC, and on the West by said dirt road running South from the intersection of U.S. Roads Number 19 and Number 27.

Excepting therefrom a 11.65 acre parcel being more particularly described as follows: Commencing at the Southeast corner of Section 10, Township 1 South, Range 4 East, Jefferson County, Florida and run West 3966.47 feet to a point, thence North 2164.83 feet to a point on the South right of way line of U.S. Highway 27 (Also known as State Highway Number 20), thence run along said South right of way line as follows: North 78 degrees 10 minutes 21 seconds East 486.87 feet to a point, said point being on a curve concave to the South, thence run in an Easterly direction along said curve, having a radius of 3702.86 feet, through a central angle of 17 degrees 39 minutes 29 seconds, for an arc length of 1141.19 feet, chord of said arc being North 87 degrees 00 minutes 06 seconds East 1136.68 feet to the Point Of Beginning, thence from said Point Of Beginning and leaving said South right of way line run South 389.76 feet to a point, thence East 365.38 feet to a point, thence South 70 degrees 25 minutes 52 East 1087.29 feet to a point, thence North 19 degrees 34 minutes 08 seconds East 350.81 feet to a point on the South

right of way line of said U.S. Highway 27 (Also known as State Highway Number 20), thence North 70° 25'52" West, along said right of way, 111.30 feet to the Northeast corner of that certain of land as described in said Public Records in Official Records Book 127, pages 403 and 407, 75.82 feet to a point, thence North 70°13'43" West, along the South boundary of said Official Records Book 127, pages 403 and 407, 317.53 feet to a point, thence North 09 degrees 41 minutes 53 seconds East, along the West boundary of said Official Records Book 127, pages 403 and 407, 100.00 feet to a point on the South right of way line of said U.S. Highway 27 (Also known as State Highway Number 20), thence leaving the West boundary of said Official Records Book 127, pages 403 and 407, 100.00 feet to a point on the South right of way line of said U.S. Highway 27 (Also known as State Highway Number 20), thence leaving the West boundary of said Official Records Book 127, pages 403 and 407 run along said nght of way line as follows: North 70 degrees 25 minutes 52 seconds West 34.99 feet to a point, thence South 05 degrees 12 minutes 51 seconds West 25.81 feet to a point, thence North 70 degrees 25 minutes 52 seconds West 21.37 feet to a point, said point being on a curve concave to the South, thence run in a Westerly direction along said curve having a radius of 3702.86 feet, through a certral angle of 13 degrees 44 minutes 06 seconds, for an arc length of 887.65 feet to the Point Of Beginning.

SECTION 11:

All of said Section lying South of U.S. Highway 27 (Also known a State Highway 20).

SECTION 13:

All of the North Half, and that portion of the South half, respectively, of said Section 13 lying North of the Old St. Augustine Road, and South of U.S. Highway 27.

SECTION 14:

All of that portion of the East Half of said Section 14 lying North of the Old St. Augustine Road, and South of U.S. Highway 27; and all of that portion of the East Half of the West Half of said Section 14 lying North of the Old St. Augustine Road; and all of that potion of the West 1/3 of the North Half of the Northwest Quarter of said Section 14 lying North of the Old St. Augustine Road.

SECTION 15:

All of said Section 15 Less and except the following described parcel of land: Commence at the Southeast corner of the Northeast 1/4, thence S 89°06'30" W 966.55 feet; thence S 00°53'30" W 35.81 feet to the Point of Beginning; thence S 84°36'04" W 264.89 feet; thence S 12°30'01" W 305.45 feet; thence S 50°36'39" W 368.28 feet; thence S 09°13'34" W 468.47 feet; thence N 71°54'32" E 605.71 feet; thence N 02°30'36" W 831.94 feet to the Point of Beginning.

SECTION 16:

That portion of said Section 16 lying Easterly and Southerly of the following described line: Commence at the Northeast corner of said Section 16, thence N 88°20'35" W along the North line of said Section 1,343.12 feet to the Point of Beginning; thence leaving said North line S 10°54'08" E 3,205.87 feet; thence S 02°20'16" E 895.78 feet; thence S 12°37'40" W 517.35 feet; thence N 85°58'45" W 527.56 feet; thence N 55'22'23" W 303.65 feet; thence S 83'39'21" W 307.00 feet; thence N 62°47'16" W 1,298.48 feet; thence N 40'30'39" W 751.55 feet; thence S 89'48'08" W 529.62 feet; thence

Page 10 of 11

South 00°11'52" E 1,903.03 feet to a point of intersection with the South line of said Section 16.

SECTION 19:

All of the North Half of said Section 19 lying East of State Road 259 (formerly State Road 96).

SECTION 20:

All of the North Half (1/2); the North Half (1/2) of the Northeast Quarter (1/4) of the Southeast Quarter (1/4); the Northwest Quarter (1/4) of the Southeast Quarter (1/4); the East Half (1/2) of the Southwest Quarter (1/4), respectively, of said Section 20 lying North and East of the centerline of County Paved Peter Brown Lane.

SECTION 21:

All of said Section 21.

SECTION 28:

All of the East Half of said Section 28; also all of the East Half of the West Half of said Section 28 lying East of Peter Brown Lane centerline; also the Northwest Quarter of the Northwest Quarter of said Section 28; also all of that portion of the Southwest Quarter of the Northwest Quarter of said Section 28 lying North and East of the Peter Brown Lane LESS a Florida Gas Transmission Co. Easement.

ALSO:

That portion of the West Half of the Southwest Quarter of Section 28, Township 1 South, Range 4 East, which is enclosed within the following boundary lines, to wit: Beginning at the Northeast corner of said West Half of the Southwest Quarter of Section 28, Township and Range aforesaid, and run thence West 801 feet to a point in the centerline of the Peter Brown Lane Public Road, thence run Southeastwardly down the centerline of said Peter Brown Lane for a distance of 1409 feet to a point in the East line of the West Half of the Southwest Quarter which is 1157 feet South of the Northeast corner of said West Half of Southwest Quarter, Section, Township and Range aforesaid; thence run North 1157 feet to the Point Of Beginning, LESS a Rorida Gas Transmission Co. Easement.

SECTION 33:

The North Half of the Northeast Quarter, also all of the Northeast Quarter of the Northwest Quarter lying East of the centerline of Peter Brown Lane LESS a Florida Gas Transmission Co. Easement

NOTE: This legal description is for appraisal purposes, there may be revisions based on a boundary survey and title insurance commitment of the property. BSM_XPPROVED

By: O.A. Date ____

04/18/2023

Avalon

Page 11 of 11

EXHIBIT B

Project Name: St. Joe

This instrument prepared by and returned to: Angel O'Connor Division of State Lands 3900 Commonwealth Blvd. Mail Station 115 Tallahassee, FL 32399-3000

DEED OF CONSERVATION EASEMENT

THIS GRANT OF CONSERVATION EASEMENT is made this ______ day of ______, by AVALON PLANTATION, LLC, a Georgia limited liability company, whose address is 133 Luckie Street, Atlanta, Georgia 30303 ("Grantor"), in favor of the BOARD OF TRUSTEES OF THE INTERNAL IMPROVEMENT TRUST FUND OF THE STATE OF FLORIDA ("Trustees"), whose address is Florida Department of Environmental Protection ("DEP"), Division of State Lands, 3900 Commonwealth Blvd., Mail Station 115, Tallahassee, Florida 32399-3000, ("Grantee").

The terms "Grantor" and "Grantee" shall include the singular and the plural, and the heirs, successors and assigns of Grantor and Grantee, and the provisions of this easement shall be binding upon and inure to the benefit of Grantor, Grantee and their heirs, successors and assigns.

RECITALS

A. Grantor is the sole owner in fee simple of certain real property in Jefferson County, Florida, more particularly described in Exhibit A attached hereto and incorporated by reference (hereinafter, the "Property").

B. Grantor and the Grantee mutually recognize the special character of the Property and have the common purpose of conserving certain values and character of the Property by conveyance to the Grantee of a perpetual conservation easement on, under, over, and across the Property, to conserve the character of the Property, continue certain land use patterns that do not significantly impair the character of the Property, and prohibit certain further development activity on the Property.

C. The specific conservation values of the Property are documented in the "Baseline Inventory Report for the St. Joe Conservation Easement Tract in Jefferson County, Florida", dated XXXX ("Baseline Documentation"), which consists of reports, maps, photographs, and other documentation that the parties agree provide, collectively, an accurate representation of the Property at the time of this grant, and which is intended to serve as an objective information baseline for monitoring compliance with the terms of this grant. The Baseline Documentation is maintained in the offices of DEP and is incorporated by this reference. A copy of the Baseline Documentation is available from the DEP on request.

D. Grantee is an agency authorized under the provisions of §704.06, Florida Statutes, to hold conservation easements for the preservation and protection of land in its natural, scenic, historical, agricultural, forested, or open space condition.

E. Grantee agrees by accepting this grant to honor the intentions of Grantor stated herein and to preserve and protect in perpetuity the conservation values of the Property for the benefit of this generation and the generations to come.

F. The fact that any use of the Property that is expressly prohibited by the terms of this Easement may become greatly more economically valuable than uses allowed by the terms of this Easement, or that neighboring properties may, in the future, be put entirely to uses that are not allowed by this Easement has been considered by Grantor in granting this Easement and by Grantee in accepting it.

To achieve these purposes, and in consideration of \$10.00 and other good and valuable consideration, including but not limited to the above and the mutual covenants, terms, conditions, and restrictions contained herein, the receipt and sufficiency of which is acknowledged, and pursuant to the laws of Florida, and in particular \$704.06, Florida Statutes, but without intending the validity of this Easement to be dependent on the continuing existence of such laws, Grantor hereby voluntarily grants and conveys to Grantee a conservation easement in perpetuity over the Property of the nature and character and to the extent hereinafter set forth ("Easement").

ARTICLE I. DURATION OF EASEMENT

This Conservation Easement shall be perpetual. It is an easement in gross, runs with the land, and is enforceable by Grantee against Grantor, Grantor's personal representatives, heirs, successors and assigns, lessees, agents, and licensees.

ARTICLE II. PURPOSE OF EASEMENT

It is the purpose of this Easement to assure that the Property will be retained forever in its natural, scenic, wooded condition to provide a relatively natural habitat for fish, wildlife, plants or similar ecosystems, and to preserve portions of the Property as productive farmland and forest land that sustains for the long term both the economic and conservation values of the Property and its environs, through management guided by the following principles:

- Protection of scenic and other distinctive rural character of the landscape;
- Maintenance of soil productivity and control of soil erosion;
- Maintenance and enhancement of wildlife and game habitat;
- Protection of unique and fragile natural areas and rare species habitats;
- Maintenance or creation of a healthy balance of uneven aged timber classes;
- Maintenance or improvement of the overall quality of the timber resource;
- Maintenance of the value of the resource in avoiding land fragmentation;
- Protection of surface water quality, the Floridan Aquifer, wetlands, and riparian areas;
- Maintenance of economically viable agricultural practices that protect the landscape as a working enterprise in harmony with the open space and scenic qualities of the Property;
- Maintenance of existing upland/wetland natural communities;
- Restoration of disturbed upland/wetland natural communities.

The above purposes are hereinafter sometimes referred to as "the Conservation Purposes". Grantor intends that this Easement will confine the use of the Property to such activities as are consistent with the Conservation Purposes of this Easement.

ARTICLE III. RIGHTS GRANTED TO THE GRANTEE

To accomplish the Conservation Purposes of this Easement the following rights are conveyed to Grantee by this Easement:

A. The right to enforce protection of the conservation values of the Property;

B. All future residential, commercial, industrial and incidental development rights that are now or hereafter allocated to, implied, reserved, or inherent in the Property except as may be specifically reserved to Grantor in this Easement. The parties agree that such rights are hereby terminated and extinguished and may not be used on or transferred to other property. Neither the Property nor any portion thereof may be included as part of the gross area of other property not subject to this Easement for the purposes of determining density, lot coverage, or open space requirements, under otherwise applicable laws, regulations or ordinances controlling land use and building density. No development rights that have been encumbered or extinguished by this Easement shall be transferred to any other lands pursuant to a transferable development rights scheme or cluster development arrangement or otherwise. Nor shall any development rights or density credits be transferred onto the Property from other property. C. The right to enter upon the Property at reasonable times in order to monitor compliance with and otherwise enforce the terms of this Easement; provided that such entry shall be upon prior reasonable notice to Grantor, and Grantee shall not unreasonably interfere with Grantor's use and quiet enjoyment of the Property.

D. The right to prevent any activity on or use of the Property that is inconsistent with the Conservation Purposes or provisions of this Easement and to require the restoration of or to restore such areas or features of the Property that may be damaged by any inconsistent activity or use, at Grantor's cost.

E. The right of ingress and egress to the Property.

F. The right to have the ad valorem taxes, assessments and any other charges on the Property paid by Grantor.

G. A right to notice of intent to sell. The terms of this right are such that if Grantor intends to sell the Property, or any interest therein or portion thereof, Grantor shall deliver to Grantee notice of such intent, and shall, in good faith, afford Grantee an opportunity to negotiate the acquisition of the Property, or such portion thereof or interest therein that Grantor intends to sell. If Grantee desires to negotiate the acquisition of the Property, or such portion thereof or interest therein, Grantee shall so notify Grantor within 30 days after receipt of Grantor's notice of intent. If Grantor and Grantee are unable, in good faith to agree to terms of an acquisition of the Property, or such interest therein or portion thereof as applicable, within 120 days from said notice to Grantee, Grantor may sell the Property free of the right granted herein. If the Property, or such portion thereof or interest therein as is applicable, has not sold within one year after Grantee's notice to Grantee. This right of notice shall not be triggered by sales or transfers between Grantor and lineal descendants of R.E. Turner, III ("Turner"), any trust or entity established for the benefit of such lineal descendants, or entities which, directly or indirectly, control, are controlled by are under common control with, Grantor, Turner or any of his lineal descendants. The right or notice granted herein applies to the original Grantor and to said original Grantor's, heirs, successors and assigns.

H. The right to be indemnified by Grantor for any and all liability, loss, damage, expense, judgment or claim (including a legally recognizable claim for attorney fees) arising out of any negligent or willful action or activity resulting from the Grantor's use and ownership of or activities on the Property or the use of or activities of Grantor's agents, guests, lessees or invitees on the Property.

I. The right to be indemnified by Grantor for any liability for injury or property damage to persons on the Property arising out of any condition of the Property known to the Grantor to the best of Grantor's knowledge.

J. The right to have the Property maintained as reflected on the Baseline Documentation, as the Property may develop through the forces of nature hereafter, subject only to the exercise of Grantor's Reserved Rights, and the Rights Granted to the Grantee, as described in this Easement.

K. If Grantor fails to cut and remove timber damaged by natural disaster, fire, infestation or the like, then the right, but not the duty, of Grantee, in its sole discretion to cut and remove said timber. Any such cutting and removal by Grantee shall be at the expense of Grantee and all proceeds from the sale of any such timber shall inure to the benefit of Grantee.

ARTICLE IV. PROHIBITED USES

The Property shall be maintained to preserve the Conservation Purposes of this Easement. Without limiting the generality of the foregoing Grantor agrees that the following uses and practices, though not an exhaustive recital of inconsistent uses and practices, are expressly prohibited or restricted:

A. No soil, trash, liquid or solid waste (including sludge), or unsightly, offensive, or hazardous materials, wastes or substances, toxic wastes or substances, pollutants or contaminants, including, but not limited to, those as now or hereafter defined by federal or Florida law defining hazardous materials, wastes or substances, toxic wastes

or substances, pollutants or contaminants shall be dumped or placed on the Property. This prohibition shall not be construed to include reasonable amounts of waste generated as a result of allowed activities.

B. The exploration for and extraction of oil, gas, minerals, dolostone, peat, muck, marl, limestone, limerock, kaolin, fuller's earth, phosphate, common clays, gravel, shell, sand and similar substances either directly or indirectly by Grantor or on Grantor's behalf or with the joinder or consent of Grantor in any application for a permit so to do, under and by virtue of the authority of a grant or reservation or other form of ownership of or interest in or control over or right to such substances, except as reasonably necessary to combat erosion or flooding, or except as necessary and lawfully allowed for the conduct of allowed activities.

C. Activities that will be detrimental to drainage, flood control, water conservation, erosion control, soil conservation, or fish and wildlife habitat preservation unless otherwise provided in this Easement. There shall be no dredging of new canals, construction of new dikes, manipulation of natural water courses, or disruption, alteration, pollution, depletion, or extraction on the Property of existing surface or subsurface water flow or natural water sources, fresh water lakes, ponds and pond shores, marshes, creeks or any other water bodies, nor any activities or uses conducted on the Property that would be detrimental to water purity or that could alter natural water level or flow in or over the Property, unless approved by DEP or the water management district for the purposes of environmental benefits through altered hydrology and/or improved water quality. Provided, however, Grantor may continue to operate, maintain, or replace existing ground water wells incident to allowed uses on the Property, subject to legally required permits and regulations. Notwithstanding this restriction, Grantor shall be allowed to dig one well for each residence allowed under the provisions of Article V.

D. Acts or uses detrimental to the preservation of the structural integrity or physical appearance of any portions of the Property having historical or archaeological significance. Grantor shall notify the Florida Department of Historical Resources or its successor ("FDHR") if historical, archaeological or cultural sites are discovered on the Property, and any sited deemed to be of historical or archaeological significance shall be afforded the same protections as significant sites known to exist at the time of entering into this easement. Grantor will follow the Best Management Practices of the Division of Historic Resources, as amended from time to time.

E. The removal, destruction, cutting, trimming, mowing, alteration or spraying with biocides of trees, shrubs or other natural vegetation, including but not limited to cypress trees, except as otherwise specifically provided in this Easement.

F. There shall be no planting of invasive or non-native plants as listed by the Florida Invasive Species Council (FISC) or its successor. The Grantor shall, to the extent practical, control and prevent the spread of invasive or non-native plants on the Property. Grantor hereby grants to Grantee the right, in Grantee's sole discretion and at Grantee's expense, to develop and implement an invasive plant removal plan for the eradication of invasive or non-native plants on the Property. Under no circumstances shall this right conveyed to Grantee be construed to diminish Grantor's responsibilities under this paragraph or as an obligation of the Grantee.

G. Commercial or industrial activity, or ingress, egress or other passage across or upon the Property in conjunction with any commercial or industrial activity including but not limited to swine, dairy and poultry operations and confined animal feed lot operations. Notwithstanding this provision, Grantor may conduct the activities reserved in Article V.A. and conduct guest lodging/hospitality services on the property.

H. New construction or placing of temporary or permanent buildings, mobile homes or other structures in, on or above the ground of the Property except as may be necessary by Grantor for maintenance or normal operations of the Property or during emergency situations or as may otherwise be specifically provided for hereinafter. For purposes of this paragraph the term "emergency" shall mean those situations that will have an immediate and irreparable adverse impact on the Conservation Purposes.

I. The construction or creation of new roads or jeep trails.

J. There shall be no operation of motorized vehicles except on established trails and roads unless necessary: (i) to protect or enhance the Conservation Purposes of this Easement, (ii) for emergency purposes, (iii) for silviculture or agriculture purposes, and (iv) to retrieve game that has been hunted legally.

K. Areas currently improved for agricultural activities as established by the Baseline Documentation may continue to be used for those activities. Lands that are depicted in the Baseline Documentation as being natural areas shall remain natural areas.

L. If the Property is in a spring recharge area, fertilizer use for agriculture activities shall be in accordance with agricultural best management practices recommended therefor by the Natural Resources Conservation Service or the Florida Department of Agriculture and Consumer Services, whichever is more stringent, as those best management practices may be amended from time to time. No agricultural activities shall occur within a 100-foot buffer around sinkholes and other karst features that are connected to spring conduits.

M. Actions or activities that may reasonably be expected to adversely affect threatened or endangered species.

N. Any subdivision of the land except as may otherwise be provided in this Easement.

O. There shall be no signs, billboards, or outdoor advertising of any kind erected or displayed on the Property. Grantors, however, may erect and maintain reasonable: (a) signs indicating the name of the Property, (b) boundary markers, (c) directional signs, (d) signs regarding hunting, fishing, trapping, trespassing on the Property or signs otherwise regarding public access to the Property, (e) signs informing the public of a use approved pursuant to Section V., below. Grantee may erect and maintain signs designating the Property as land under the protection of Grantee.

P. There shall be no commercial water wells on the Property.

Q. There shall be no mitigation bank established pursuant to sections 373.4135 et seq. Florida Statutes, on the Property.

ARTICLE V. GRANTOR'S RESERVED RIGHTS

Grantor reserves to Grantor, and to Grantor's personal representatives, heirs, successors, and assigns, the following specified rights, which are deemed to be consistent with the Conservation Purposes of the Easement. The exercise of the Reserved Rights shall be in full accordance with all applicable local, state and federal law, as amended from time to time, as well as in accordance with the Conservation Purposes of this Easement.

A. The right to observe, maintain, photograph, introduce and stock fish or wildlife, native to the state of Florida, on the Property; the right for Grantor, its guests and invitees to use the property for passive resource based recreational activities including, but not limited to, hunting, fishing, camping, horseback riding, and hiking, so long as the same do not constitute a danger to Grantee's employees, agents, officers, directors and invitees, and so long as such activities do not violate any of the prohibitions applicable to the Property or Grantee's rights, as stated above. Grantor reserves, and shall continue to own, the hunting and fishing rights on, or related to, the Property, including the right to construct, locate and maintain temporary structures typically used for hunting and camping that result in no surface alteration, so long as said structures do not cause impact adverse to the conservation values of the property and Grantor may lease and sell privileges of such rights.

B. The right to conduct controlled or prescribed burning on the Property; provided, however, that Grantor shall obtain and comply with a prescribed fire authorization from the local and state regulatory agencies having jurisdiction over controlled or prescribed burning.

C. The right to mortgage the Property; provided, however, that the Mortgagee's lien shall be inferior to and lower in priority than this Easement.

D. The right to contest tax appraisals, assessments, taxes, and other charges on the Property.

E. The right to continue to use, maintain, repair, and reconstruct, but not to relocate or enlarge, all existing buildings, barns, dog pens, outbuildings, fences, roads, ponds, drainage ditches and such other facilities on

the Property as depicted in the Baseline Documentation. If any of the now existing facilities on the Property requires reconstruction or replacement due to depreciation, obsolescence, destruction or severe damage, the replacement structures may be increased in size no larger than one hundred twenty- five (125%) percent of the size of the original structure it replaces as such size is documented in the Baseline Documentation and shall be situated at the same site.

F. The right to exclusive use of the improvements depicted in the Baseline Documentation and as otherwise allowed in this Easement.

G. The right to continue existing agricultural practices as depicted in the Baseline Documentation. Grantor may use commonly accepted fertilizers, pesticides and herbicides, so long as Grantor uses agricultural best management practices as may be adopted from time to time by the Florida Department of Agriculture and Consumer Services or its successor.

H. The right to host on the Property relocated endangered or threatened species or species of special concern that are native to the State of Florida.

I. The right to maintain or restore the existing natural upland and wetland communities on the Property, as depicted in the Baseline Documentation; or the right to restore the disturbed upland and wetland to its native condition by engaging in activities that may include, but are not limited to, removal of invasive non-native plant and animal species, implementation of prescribed fire, and the reintroduction of native plant and animal species in consultation with qualified public or private land management agencies.

J. The right to construct four (4) new residential structures on the Property, along with access driveways and appropriate-sized outbuildings, as more particularly described hereinafter. Each of the four (4) residential structures and outbuildings shall be limited to 15,000 cumulative square feet. The new residential and outbuilding impacts shall be limited to 5 contiguous acres, including new access driveways, all of which shall be located at least 150 feet from any wetland area as identified in the Baseline Documentation. In establishing access to the new residential structures allowed herein, the Grantor shall avoid creating new internal roadways within the Property unless no reasonable alternative access is available, and in such event new roads can be established in a manner to produce minimum environmental impact to the conservation values. Grantor shall submit final design and construction plans to the Grantees for review to determine compliance with the terms of this Easement prior to submittal of any local application for construction or building permits. Grantees shall have thirty (30) business days within which to provide Grantor with any comments.

K. The right to construct, use, maintain, repair, and reconstruct, one (1) dock on the shoreline of Lake Galloway. Grantor shall comply with all applicable federal, state, and local laws and regulations governing the installation and maintenance of the dock.

L. The right to divide the Property for sale or other disposition by Grantor into a total of two (2) parcels, so long as the subdivisions meet the following criteria:

1. The parcels shall be no less than 1000 acres each.

2. In advance of recording a deed relating to any subdivision authorized herein, Grantor shall provide legal descriptions and surveys for each parcel at the time of the subdivision.

3. For any subdivided parcels, the allocation of reserved rights for agricultural uses and development of residential structures shall be addressed in a restrictive covenant that shall run with the land and authorize the State to enforce the terms.

4. The provisions of this paragraph shall not be construed as releasing the subdivided lots from the terms of this Easement. The terms of this Easement shall remain in full force and effect over the allowed subdivided lots as well as the remaining area of the Property.

M. The right to operate and maintain existing impoundments (duck ponds) for waterfowl habitat management including planting, draining, and refilling subject to legally required permits and regulations. The right to construct, use, maintain, repair, and reconstruct, one (1) impoundment (duck pond), not to exceed 50 acres, in the areas depicted in the Baseline Documentation. Waterfowl habitat management or recreational fishing shall be permitted and uses shall comply with all applicable federal, state, and local laws and regulations

N. Grantor reserves the right in the silvicultural or agricultural areas as depicted in the Baseline Documentation, to construct such additional agricultural structures as may be required for its silvicultural and agricultural operations including equipment barns, and tool sheds so long as such structures do not significantly impair the conservation values of the Property and do not exceed 10,000 cumulative square feet.

O. The right to maintain existing firebreaks as depicted on the Baseline Documentation through disking or mowing, but by no other means.

P. The right to construct new firebreaks only after consultation with and approval of the Florida Forest Service or successor agency in order to minimize surface or wetland disturbances.

Q. The right to engage in silviculture in those areas depicted on the Baseline Documentation as silvicultural or agriculture areas or as planted pine plantation, in accordance with the best management practices of the Florida Forest Service of the Florida Department of Agriculture and Consumer Services or its successor. There shall be no harvesting in wetlands. Notwithstanding the terms of this paragraph, the Grantor shall continue to have the right to prune and thin trees according to accepted forestry practices and to remove trees that are damaged, diseased, or dangerous.

R. The right to continue existing vegetation management practices for wildlife habitat within those areas depicted in the Baseline Documentation as silvicultural or agricultural areas, including mowing, or chopping temporary hunting trails, discing, or mowing firelanes, and distributing supplemental feed, in accordance with applicable best management practices as may be adopted from time to time by FDACS or its successor.

S. The right to continue existing vegetation management practices for wildlife food plots within those areas depicted in the Baseline Documentation as agricultural areas in accordance with applicable best management practices as may be adopted from time to time by FDACS or its successor.

T. The right to maintain and construct perimeter fencing of the property to protect the property from trespassing and Grantor may add new fencing so long as such fencing does not significantly impair the conservation values of the Property.

U. The right to participate in programs or projects that benefit from, enhance and/or manage the environmental attributes or permissible agricultural uses of the Property and which may also be of economic benefit to the Grantor, so long as participation in such programs is consistent or complimentary with the Conservation Purposes. The parties stipulate that participation in such projects or programs would not constitute commercial activities within the Property when the activity is consistent with existing or permitted uses under this easement.

ARTICLE VI. GRANTEE'S REMEDIES

A. **Remedies**. If Grantee determines that Grantor is in violation of the terms of this Easement or that a violation is threatened, Grantee shall give written notice to Grantor of such violation and demand corrective action sufficient to cure the violation and, where the violation involves injury to the Property resulting from any use or activity inconsistent with the Conservation Purposes of this Easement, to restore the portion of the Property so injured. If Grantor fails to cure the violation cannot reasonably be cured within a 30-day period, fails to begin curing such violation within the 30-day period, or fails to continue diligently to cure such violation until finally cured, Grantee may bring an action at law or in equity in a court of competent jurisdiction to enforce the terms of this Easement, to restore the violation, *ex parte* as necessary, by temporary or permanent injunction, to recover any damages to which it may be entitled for violation of the terms of this Easement or injury to any conservation values protected by this Easement, including damages for the loss of scenic, aesthetic, or environmental values, and to require the restoration of the Property to the condition that existed prior to any such injury. Without limiting Grantor's liability therefore, Grantee, in its sole discretion, may apply any damages recovered to the cost of undertaking any corrective action on the Property. If Grantee, in its sole discretion, determines that circumstances

require immediate action to prevent or mitigate significant damage to the conservation values of the Property, Grantee may pursue its remedies under this paragraph without prior notice to Grantor or without waiting for the period provided for cure to expire. Grantee's rights under this paragraph apply equally in the event of either actual or threatened violations of the terms of this Easement, and Grantor agrees that Grantee's remedies at law for any violation of the terms of this Easement are inadequate and that Grantee shall be entitled to the injunctive relief described in this paragraph, both prohibitive and mandatory, in addition to such other relief to which Grantee may be entitled, including specific performance of the terms of this Easement, without the necessity of proving either actual damages or the inadequacy of otherwise available legal remedies. Grantee's remedies described in this paragraph shall be cumulative and shall be in addition to all remedies now or hereafter existing at law or in equity.

B. **Grantee's Discretion**. Enforcement of the terms of this Easement shall be at the discretion of Grantee, and any forbearance by Grantee to exercise its rights under this Easement in the event of any breach of any term of this Easement by Grantor shall not be deemed or construed to be a waiver by Grantee of such term or of any subsequent breach of the same or any other term of this Easement or of any of Grantee's rights under this Easement. No delay or omission by Grantee in the exercise of any right or remedy upon any breach by Grantor shall impair such right or remedy or be construed as a waiver.

C. Waiver of Certain Defenses. Grantor hereby waives any defense of estoppel, adverse possession, or prescription.

D. Acts Beyond Grantor's Control. Nothing contained in this Easement shall be construed to entitle Grantee to bring any action against Grantor for any injury to or change in the Property resulting from causes beyond Grantor's control, including, without limitation, fire, flood, storm, and earth movement, or from any prudent action taken by Grantor under emergency conditions to prevent, abate, or mitigate significant injury to the Property resulting from such causes.

E. Hold Harmless. Grantor shall hold harmless, indemnify, and defend Grantee and its members, directors, officers, employees, agents, and contractors and the heirs, personal representatives, successors, and assigns of each of them (collectively "Indemnified Parties") from and against all liabilities, penalties, costs, losses, damages, expenses, causes of action, claims, demands, or judgments, including, without limitation, reasonable attorney fees, arising from or in any way connected with: (1) injury to or the death of any person, or physical damage to any property, resulting from any act_{25} omission, condition, or other matter related to or occurring on or about the Property, regardless of cause, unless due solely to the negligence of any of the Indemnified Parties; (2) the obligations specified in paragraph VIII.A. and VIII.B.; and (3) the existence or administration of this Easement.

ARTICLE VII. NO PUBLIC ACCESS

The granting of this Easement does not convey to the public the right to enter the Property for any purpose whatsoever, and Grantee will cooperate with Grantor in the enforcement of this prohibition.

ARTICLE VIII. MISCELLANEOUS

A. **Costs and Liabilities**. Grantor retains all responsibilities and shall bear all costs and liabilities of any kind related to the ownership, operation, upkeep, and maintenance of the Property, including the maintenance of adequate comprehensive general liability coverage. Grantor shall keep the Property free of any liens arising out of any work performed for, materials furnished to, or obligations incurred by Grantor.

B. **Taxes.** Grantor shall pay before delinquency all taxes, assessments, fees, and charges of whatever description levied on or assessed against the Property by competent authority (collectively "taxes"), including any taxes imposed upon, or incurred as a result of, this Easement, and shall furnish Grantee with satisfactory evidence of payment upon request. Grantee is authorized but in no event obligated to make or advance any payment of taxes, upon three (3) days prior written notice to Grantor, in accordance with any bill, statement, or estimate procured from the appropriate authority, without inquiry into the validity of the taxes or the accuracy of the bill, statement, or estimate, and the obligation created by such payment shall bear interest until paid by Grantor at the maximum rate allowed by law.

C. **Extinguishment.** If circumstances arise in the future such as render the Conservation Purposes of this Easement impossible to accomplish, this Easement can only be terminated or extinguished, whether in whole or in part, by judicial proceedings in a court of competent jurisdiction, and the amount of the proceeds to which Grantee shall be entitled, after the satisfaction of prior claims, from any sale, exchange, or involuntary conversion of all or any portion of the Property subsequent to such termination or extinguishment, shall be determined, unless otherwise provided by Florida law at the time, in accordance with paragraph VIII.D. Grantee shall use all such proceeds in a manner consistent with the Conservation Purposes of this grant or the purposes of the bond or statutory program under which Grantee obtained the purchase money for this Easement. Grantor believes that any changes in the use of neighboring properties will increase the benefit to the public of the continuation of this Easement, and Granter and Grantee intend that any such changes shall not be deemed to be circumstances justifying the termination or extinguishment of this Easement. In addition, the inability of Grantor to conduct or implement any or all of the uses allowed under the terms of this Easement, or the unprofitability of doing so, shall not impair the validity of this Easement or be considered grounds for its termination or extinguishment.

D. **Proceeds**. This Easement constitutes a real property interest immediately vested in Grantee, which, for the purposes of paragraph VIII.C., the parties stipulate to have a fair market value determined by multiplying the fair market value of the Property unencumbered by the Easement (minus any increase in value after the date of this grant attributable to improvements) by the ratio of the value of the Easement at the time of this grant to the value of the Property, without deduction for the value of the Easement, at the time of this grant. For the purposes of this paragraph, the ratio of the value of the Easement to the value of the Property unencumbered by the Easement to the value of the Property unencumbered by the Easement to the value of the Property unencumbered by the Easement shall remain constant.

E. **Condemnation**. If the Easement is taken, in whole or in part, by exercise of the power of eminent domain, Grantee shall be entitled to compensation in accordance with applicable law.

F. Assignment. This Easement is transferable, but Grantee may assign its rights and obligations under this Easement only to allowed entities under §193.501, Florida Statutes, and §704.06, Florida Statutes, whose purposes include the conservation of land or water areas or the preservation of sites or properties. As a condition of such transfer, Grantee shall require that the Conservation Purposes that this grant is intended to advance continue to be carried out. Additionally, Grantee acknowledges that releases or conveyance of certain rights under this Easement is subject to §193.501, Florida Statutes, and Grantee shall comply with the provision of §193.501, Florida Statutes, to the extent it is applicable to this Easement.

G. **Subsequent Transfers**. Grantor agrees to incorporate the terms of this Easement in any deed or other legal instrument by which Grantor divests any interest in all or a portion of the Property, including, without limitation, a leasehold interest. Grantor further agrees to give written notice to Grantee of the transfer of any interest at least twenty (20) days prior to the date of such transfer. The failure of Grantor to perform any act required by this paragraph shall not impair the validity or priority of this Easement or limit its enforceability in any way.

H. **Notices**. Any notice, demand, request, consent, approval, or communication that either party desires or is required to give to the other shall be in writing and either served personally or sent by first class mail, postage prepaid, addressed to the parties as set forth above, or to such other addresses such party may establish in writing to the other.

I. **Recordation**. Grantee shall record this instrument and any amendments in timely fashion in the official records of Jefferson County, Florida, and may re-record it at any time as may be required to preserve its rights in this Easement.

J. **Non-Homestead Certification**. Grantor hereby certifies that if a Grantor who is married signs this Easement without the joinder of his or her spouse, the Property is neither the homestead of Grantor nor the primary physical residence of Grantor, nor is the Property contiguous to the homestead or primary physical residence of Grantor.

K. Amendments. The terms and provisions of this Easement may be amended by the mutual consent of the parties hereto. No amendment shall be effective until executed with the formality of a deed and recorded in the public records. The Grantor acknowledges that amendments that release or convey certain rights under this

Easement may be subject to §193,501, Florida Statutes, and any such amendments shall comply with the provisions of §193.501, Florida Statutes, to the extent it is applicable to such amendment.

L. Controlling Law. The laws of the State of Florida shall govern the interpretation and performance of this Easement.

M. Liberal Construction. Any general rule of construction to the contrary notwithstanding, this Easement shall be liberally construed in favor of the grant to effect the Conservation Purposes of this Easement and the policy and purpose of §704.06, Florida Statutes. If any provision in this instrument is found to be ambiguous, an interpretation consistent with the Conservation Purposes of this Easement that would render the provision valid shall be favored over any interpretation that would render it invalid.

N. **Severability**. If any provision of this Easement, or the application thereof to any person or circumstance, is found to be invalid, the remainder of the provisions of this Easement, or the application of such provision to persons or circumstances other than those as to which it is found to be invalid, as the case may be, shall not be affected thereby.

O. No Forfeiture. Nothing contained herein will result in a forfeiture or reversion of Grantor's title in any respect.

P. Joint Obligation. The obligations imposed by this Easement upon Grantor shall be joint and several.

Q. Successors. The covenants, terms, conditions, and restrictions of this Easement shall be binding upon, and inure to the benefit of, the parties hereto and their respective personal representatives, heirs, successors, and assigns and shall continue as a servitude running in perpetuity with the Property.

R. Termination of Rights and Obligations. A party's rights and obligations under this Easement terminate upon transfer of the party's interest in the Easement or Property, except that liability for acts or omissions occurring prior to transfer shall survive transfer.

S. **Captions**. The captions in this instrument have been inserted solely for convenience of reference and are not a part of this instrument and shall have no effect upon construction or interpretation.

TO HAVE AND TO HOLD unto Grantee, its successors, and assigns forever.

IN WITNESS WHEREOF Grantor and Grantee have set their hands on the day and year first above written.

[REMAINDER OF PAGE INTENTIONALLY LEFT BLANK – SIGNATURE PAGE TO FOLLOW]

GRANTOR

AVALON PLANTATION, LLC

		. <u></u>	
Witness as to Grantor			
Printed Name of Witness		Date signed by	y Grantor
		Phone No.	
Witness as to Grantor			8 a.m. – 5 p.m.
Printed Name of Witness			
STATE OF			
COUNTY OF)		
notarization; this of and on b box):	acknowledged before mo lay of, 20 behalf of, 20 is/are personally known to a produced a current driver li produced) by Such person me. cense(s)	physical presence or online as n(s) (Notary Public must check applicable as identification.
(NOTARY PUBLIC SEAL)		Notary Public	
		(Printed, Type Notary Public	ed or Stamped Name of)
		Commission 1	No.:
		My Commissi	ion Expires:

	GRANTEE
	BOARD OF TRUSTEES OF THE INTERNAL IMPROVEMENT TRUST FUND OF THE STATE OF FLORIDA
	BY DIVISION OF STATE LANDS OF THE STATE OF FLORIDA DEPARTMENT OF ENVIRONMENTAL PROTECTION
	BY:
Witness as to Grantee	NAME: Callie DeHaven AS ITS: Director, Division of State Lands
Printed Name of Witness	
Witness as to Grantee	Date signed by Grantee
Printed Name of Witness	
Approved as to Form and Legality	
By:	
Date:	

STATE OF FLORIDA

COUNTY OF LEON

The foregoing instrument was acknowledged before me by means of _____ physical presence or _____ online notarization; this ______ day of ______, 20____ by Callie DeHaven, Director, Division of State Lands, Department of Environmental Protection, as agent for and on behalf of the Board of Trustees of the Internal Improvement Trust Fund of the State of Florida. She is personally known to me.

(NOTARY PUBLIC SEAL)

Notary Public

(Printed, Typed or Stamped Name of Notary Public)

Commission No.:

My Commission Expires:

EXHIBIT "A" LEGAL DESCRIPTION OF PROPERTY

ADDENDUM BENEFICIAL INTEREST AND DISCLOSURE AFFIDAVIT (CORPORATION/PARTNERSHIP)

Before me, the undersigned authority, personally appeared David K. Withers ("affiant"), this 21st day of April, 2023, who, first being duly sworn, deposes and says:

1) That āffiant is the Chief Financial Officer of AVALON PLANTATION, LLC, a Georgia limited liability company, as "Seller", whose address is 133 Luckie Street, Atlanta, Georgia, 30303, and in such capacity has personal-knowledge of the matters set forth herein and has been duly authorized by Seller-to make this affidavit on Seller's behalf. That Seller is the record owner of the Property. As required by Section 286.23, Florida Statutes, and subject to the penalties prescribed for perjury, the following is a list of every "person" (as defined in Section 1.01(3), Florida Statutes) holding 5% or more of the beneficial interest in the disclosing entity: (if more space is needed, attach separate sheet)

Name	Address	Interest
R.E. Turner, III	133 Luckie Street Atlanta, Georgia 30323	100%

2) That-to-the best of the affiant's knowledge, all persons who have a financial interest in this real-estate transaction or who have received or will receive real estate commissions, attorney's or consultant's fees or any other fees, costs, or other benefits incident to the sale of the Property are: (if non-applicable, please indicate "None" or "Non-Applicable")

Name Address Reason for Payment Amount

None

BRES - 141.1, Revised 01/22/15

3) That, to the best of the affiant's knowledge, the following is a true history of all financial transactions (including any existing option or purchase agreement in favor of affiant) concerning the Property which have taken place or will take place during the last five years prior to the conveyance of title to the State of Florida: (if non-applicable, please indicate "None"

or "Non-Applicable")

Name and Address Of Parties Involved

Type of <u>Transaction</u>

Date

Amount of <u>Transaction</u>

None

This affidavit is given in compliance with the provisions of Sections 286.23, 375.031(1), and 380.08(2), Florida Statutes.

AND FURTHER AFFIANT SAYETH NOT.

AFFIANT

David K. Withers Dul Y. Mul

STATE OF GEORGIA

COUNTY OF FULTON

SWORN TO AND SUBSCRIBED before me this 215^{+} day of April, 2023, by David K. Withers. Such person(s) (Notary Public must check applicable box):

[X] [] [] is/are personally known to me. produced a current driver license(s). produced _______as identification.

(NOTARY PUBLIC SEAL)

DANETTE LYNN VAUGHAN Notary Public - State of Georgia Forsyth County My Commission Expires Jan 27, 2026

Inn

(Printed, Typed or Stamped Name of Notary Public) Commission No.: My Commission Expires: 127 2026

BRES - 141.1, Revised 01/22/15

ADDENDUM (LIMITED LIABILITY COMPANY/NON -FLORIDA)

A. At the same time that Seller submits the closing documents required by paragraph 9. of this Agreement, Seller shall also submit the following to DSL:

1. Copies of the articles of organization and operating agreement and all amendments thereto,

2. Certificate of Good Standing from the Secretary of State of the State of Georgia,

3. All certificates, affidavits, resolutions or other documents as may be required by DSL or the title insurer, which authorize the sale of the Property to Purchaser in accordance with the terms of this Agreement and evidence the authority of one or more of the members of Seller to execute this Agreement and all other documents required by this Agreement, and

4. Copy of proposed opinion of counsel as required by paragraph B. below.

B. As a material inducement to Buyer entering into this Agreement and to consummate the transaction contemplated herein, Seller covenants, represents and warrants to Buyer as follows:

1. The execution of this Agreement and the performance by it of the various terms and conditions hereof, including, without limitation, the execution of all agreements, notices and other documents hereunder, have been duly authorized by the requisite authority of Seller.

2. Seller is a limited liability company duly organized, validly existing and in good standing under the laws of the State of Georgia and is duly qualified to own real property in the State of Florida.

3. This Agreement, when executed and delivered, will be valid and legally binding upon Seller and enforceable in accordance with its terms and neither the execution of this Agreement and the other instruments to be executed hereunder by Seller, nor the performance by it of the various terms and conditions hereto will violate the Articles of Organization or Operating Agreement of Seller, any provisions of applicable law or any applicable order or regulation of any court or governmental agency, nor will they constitute a breach or default by Seller under any agreement, indenture or other instrument to which Seller is a party or by which Seller is bound.

At the closing, Seller shall deliver to Buyer an opinion of counsel from an attorney licensed to practice law in the State of Florida and an active member in good standing with the Florida Bar, to the effect that the covenants, representations and warranties contained above in this paragraph B. are true and correct as of the closing date. In rendering the foregoing opinion, such counsel may rely as to factual matters upon such other documents and data as counsel may deem necessary or advisable to render the opinions set forth above.

SELLER

AVALON PLANTATION, LLC, A Georgia limited liability company

BY: NAME: David K. Withe

AS ITS: Chief Financial Officer

CORPORATE SEAL

Date Signed by Seller

Phone No. ______ 8 a.m. - 5 p.m.

PURCHASER

BOARD OF TRUSTEES OF THE INTERNAL IMPROVEMENT TRUST FUND OF THE STATE OF FLORIDA

BY DIVISION OF STATE LANDS OF THE FLORIDA DEPARTMENT OF ENVIRONMENTAL PROTECTION

BY:_____ NAME: Callie DeHaven AS ITS: Director

Date signed by Purchaser



FLORIDA DEPARTMENT OF Environmental Protection

Ron DeSantis Governor

Jeanette Nuñez Lt. Governor

Shawn Hamilton Secretary

April 14, 2023

Marjory Stoneman Douglas Building 3900 Commonwealth Boulevard Tallahassee, FL 32399

MEMORANDUM

To: Angel O'Connor, GOC II, Bureau of Real Estate Services FROM: FRANCES ALFORD, SENIOR APPRAISER, Bureau of Appraisal APPROVED BY: Jay Scott, Chief, Bureau of Appraisal SUBJECT: Appraisal Approval Memorandum DATE: April 14, 2023

Project: Avalon Plantation B/A File No.: 23-8522 Avalon Properties - St. Joe - Turner County: Jefferson

Fee Appraisers:	(1)	Stephen J. Albright, Jr. MAI	Date of Value:	March 9, 2023
	(2)	Stephen A. Griffith, MAI, SRA	Date of Value:	March 9, 2023

Review Appraiser: Rhonda A. Carroll, MAI

Owner	Land Size (Acres)	Appraised Values		Maximum Value	Divergence
Avalar Plantation IIC	2 267	(1)	\$3,920,000	\$2,020,000	9.07%
Avalon Plantation, LLC	3,267	(2)	\$3,594,000	\$3,920,000	9.07%

COMMENTS ON DIVERGENCE:

The divergence in value falls within the acceptable range as indicated in 18-1.006, Florida Administrative Code.

SUMMARY OF COMMENTS:

An administrative review of the appraisals and the attached appraisal review memorandum performed for the above referenced property has been conducted.

The contract review appraiser conducted a "technical review" which is a detailed review of the appraisals of the above referenced property. In the technical review, the review appraiser provides a certification indicating that the appraisal reports and the appraisal review were performed in accordance with the Uniform Standards of Professional Appraisal Practice as well as with the current edition of the Supplemental Appraisal Standards for the Board of Trustees.

The review appraiser's memorandum and comments as to the content and appropriateness of the methods, techniques and data are accepted. The review appraiser states that the appraisal reports comply with the required standards and are approved as reviewed.

Frances Alford

Staff Appraiser

Jay Scott

Date of Review:

Chief Appraiser

ATTACHMENT 4 PAGE 81 Rhonda A. Carroll, MAI St. Cert. Gen. REA RZ459



P.O. Box 2501 Tallahassee, FL 32316

Office (850) 575-1999 / Fax (850) 575-1911 www.CarrollAppraisal.com

DATE:	April 14, 2023
TO:	Frances Alford, Senior Appraiser Bureau of Appraisal
FROM:	Rhonda A. Carroll, MAI, AI-GRS Fee Review Appraiser Carroll Appraisal Company, Inc.
SUBJECT:	Avalon Plantation, LLC St. Joe Parcel Proposed Conservation Easement B/A File #23-8522 Jefferson County, Florida

As requested, I have made a field review and technical review of the appraisal reports for the parcel referenced above. The appraisals were prepared by Steve Griffith, MAI, SRA and Steve Albright, Jr., MAI. Mr. Griffith's appraisal is dated April 14, 2023, and reflects a date of value of March 9, 2023. Mr. Albright's report is dated April 13, 2023, and also reflects a date of value of March 9, 2023.

GENERAL INFORMATION AND SCOPE OF REVIEW

The fee simple interest was appraised, and a value was obtained; this value is referred to as the "before" value. Then the value as though encumbered was estimated, known as the "after" value. The difference between the figures reflects the value of the easement. The purpose of the appraisals is to provide an opinion of the impact of a proposed restrictive easement on the property. The scope of this review included inspecting the subject parcel and all comparable sales which were relied upon in forming the opinions of the value of the parcel. The appraisal reports were reviewed to determine their completeness, accuracy, adequacy, relevance and reasonableness. Where necessary, revisions were requested for clarification/corrections in the appraisals, and this review report reflects my opinions after corrections have been received. In conducting my review analysis, I reviewed sales records to determine if there were any additional sales which the appraisers should have considered in their reports. I possess geographic competence, as I have been appraising real estate in this area for over 35 years. Additionally, I personally own a 600-acre tract encumbered with a restrictive easement and have bought and sold property encumbered with restrictive easements, as well as negotiated one.

MEMORANDUM

Frances Alford April 6, 2023 Page Two (2)

The appraisals were reviewed to determine their compliance with the Supplemental Appraisal Standards for Board of Trustees, revised March 2016, the Uniform Standards of Professional Appraisal Practice (2020-2021), with an effective date of December 31, 2023. After revisions, both appraisals comply with minimum appraisal standards as stated in both publications. By way of signing this review memorandum, the appraisals are complete and I have formed the opinion that the appraisals are well supported. The divergence of the restrictive easement value is 9.07%.

The following table summarizes the value conclusions reached by the appraisers:

Appraisers	Before Value	After Value	Restrictive Easement Value
Griffith	\$18,622,000	\$15,028,000	\$3,594,000*
Albright	\$19,602,000	\$15,682,000	\$3,920,000*

*Both appraisals are subject to the hypothetical condition that the proposed easement exists in the after scenario.

OWNER OF RECORD

Avalon Plantation, LLC 2133 Luckie Street, 8th Floor Atlanta, Georgia, 30303

PRIOR SALES PAST FIVE YEARS/CURRENT LISTING HISTORY

There have been no recorded sales of the subject property within the past five years. As of the date of valuation was not formally offered for sale, nor were there any known offers to purchase.

CLIENT

The client of the appraisals and of the review is The Bureau of Appraisal of the Department of Environmental Protection.

INTENDED USE/INTENDED USERS

The intended use of these appraisals is to assist the State of Florida with purchase decisions, and an offering price on the conservation easement. The intended users of this appraisal are the Bureau of Appraisal of the Florida Department of Environmental Protection (DEP) and the Board of Trustees of the Internal Improvement Trust Fund of the State of Florida (TIITF). There are no other authorized users of the report. The intended use of the review is to evaluate compliance with the applicable standards and the client's instructions, and whether the appraisals under review are appropriate for their intended use. <u>MEMORANDUM</u> Frances Alford April 14, 2023 Page Three (3)

PURPOSE OF THE REVIEW

The purpose of the review is to form an opinion as to the completeness and appropriateness of the methodology and techniques utilized to form an opinion as to the value of the subject property and to assure that the appraisals conform to the Uniform Standards of Professional Appraisal Practice (USPAP) Supplemental Appraisal Standards for the Board of Trustees (SASBOT).

NEIGHBORHOOD DESCRIPTION

The subject neighborhood is located in North Florida and South Georgia, between Tallahassee and Thomasville and is known as the Red Hills Plantation Belt. This area includes approximately 436,000 acres of rolling hills and red clay soils, which are highly conducive towards quail plantation use. The immediate boundaries of the neighborhood are identified as northwestern Jefferson County and northeastern Leon County.

The subject is located in western Jefferson county and the neighborhood is considered western Jefferson County along US Highway 19 and US Highway 27. The subject is located at the northeast corner of the intersection of US Highway 19/27 and US Highway 19. US Highway 19/27 is the main East/West thoroughfare through the subject neighborhood. East Capps Highway runs through Jefferson County from Perry on the east to Tallahassee on the west.

Much of western Jefferson County consists of timber/agricultural land. Land uses in the neighborhood are primarily recreational, rural residential and agricultural in nature. The subject's immediate area includes a predominance of agricultural, recreational uses (hunting) and conservation.

Both appraisers have provided a good description of the neighborhood in their appraisals, with detailed analysis of property types in the area. Mr. Griffith stated that he anticipates little growth for the rest of the neighborhood and goes on to say that it is unlikely that the land use of the subject will change in the near future. No economic change is expected in the area which would change the highest and best use. The general character of the neighborhood should remain stable for several years to come. I agree with this conclusion based on my observations of the area over the last 35 years.

MEMORANDUM Frances Alford April 14, 2023 Page Four (4)

SITE DESCRIPTION

The site consists of 3,267 acres based on information provided by the Department of Environmental Protection. The parcel consists of fourteen contiguous tax parcels. It includes extensive frontage along multiple rights of way including E/W Capps Hwy (about 3 mi of total, non-contiguous frontage), Waukeenauh Hwy (about .50 mi on E side), Peter Brown Ln (about 1.18 mi on N side) Avalon Rd (about 1.30 mi on W side and about .32 mi on E side) and Avalon Side Rd (about 2.28 mi on N r/w).

The site is pine plantation with a blend of longleaf and loblolly, as well as forested wetlands and various food plots. There is a lake on the tract known as Galilee Lake, as well as ponds and creeks.

Electricity in the area is provided by Central Florida Electric Cooperative. Water and sewer would be by private systems. Legal and physical access to the property is via East Capps Highway and South Jefferson Highway. Additionally, there are multiple roads that provide access to and throughout the site. The access is considered adequate.

The site is rolling and is similar to most other agricultural in the area. According to flood maps from the county Property Appraiser, the subject has approximately 15-20% within Flood Zone "A" and designated as flood prone areas. The remainder of the parcel is in Flood Zone X. Approximately 568 acres or 17% of the property is in jurisdictional wetlands.

The appraisers have provided good descriptions of the site in their appraisals.

ZONING/FUTURE LAND USE

The subject is governed by the jurisdiction and comprehensive plan of Jefferson County.

The subject is zoned Agriculture-20 (AGRI-20). The Environmentally Sensitive Areas, including wetlands, shall be conserved by prohibiting, where other alternatives for development exist, and development or dredging and filling which would alter the natural function of a wetland. The maximum density under this designation is 1 dwelling unit per 20 acres.

Both appraisers have provided a detailed description of the uses allowed within the Zoning/Future Land Use. Please refer to each report for an in-depth discussion of what is allowed. The subject's current use of recreational and agricultural is consistent with these designations.

EASEMENTS, RESERVATIONS AND RESTRICTIONS

There are no known easements that would adversely affect the use of the property. The conservation easement will be in force in the after valuation and is restrictive on the subject property in that it limits development and subdivision and prohibits timber harvest within the natural areas.

The title insurance commitment dated March 21, 2023, makes several exceptions for Restrictive Covenants and Easements. These items are typical and do not adversely impact market value.

ASSESSMENT INFORMATION (2022)

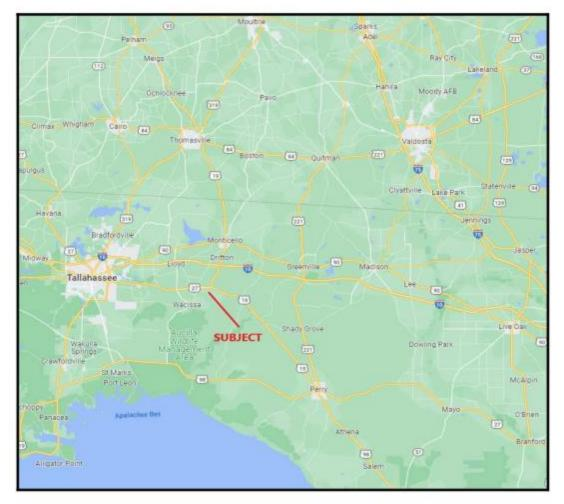
The following table reflects the assessment information for the subject parcels:

Parcel ID	Size (AC)	Just/Market	Assessed	Taxable	Taxes
09-1S-4E-0000-0011-0000	212.61	\$382,698	\$48,134	\$48,134	\$660.20
10-1S-4E-0000-0013-0000	210.40	\$378,720	\$50,088	\$50,088	\$687.00
11-1S-4E-0000-0010-0000	631.00	\$631,000	\$156,581	\$156,581	\$2,147.63
13-1S-4E-0000-0011-0000	165.92	\$298,656	\$52,671	\$52,671	\$722.42
14-1S-4E-0000-0010-0000	25.39	\$124,271	\$60,653	\$60,653	\$40.38
14-1S-4E-0000-0011-0000	196.61	\$456,875	\$163,703	\$163,703	\$2,587.62
15-1S-4E-0000-0010-0000	640.00	\$640,000	\$199,051	\$199,051	\$2,730.15
16-1S-4E-0000-0010-0000	480.00	\$480,000	\$99,219	\$99,219	\$1,360.87
19-1S-4E-0000-0070-0000	78.50	\$157,000	\$23,943	\$23,943	\$328.39
20-1S-4E-0000-0011-0000	349.25	\$349,250	\$98,920	\$98,920	\$1,356.76
21-1S-4E-0000-0010-0000	640.00	\$416,000	\$141,000	\$141,000	\$1,933.93
28-1S-4E-0000-0010-0000	547.39	\$547,390	\$143,907	\$143,907	\$1,973.80
28-1S-4E-0000-0050-0000	5.75	\$11,500	\$11,500	\$11,500	\$157.73
33-1S-4E-0000-0011-0000	114.06	\$205,308	\$34,644	\$34,644	\$475.17
Totals:	4296.88	\$5,078,668	\$1,284,014	\$1,284,014	\$17,162.05

[2022 Assessment Information - Jefferson County, Florida]

MEMORANDUM Frances Alford April 14, 2023 Page Six (6)

The following maps are from the appraisers' reports and depict the location of the subject tract:

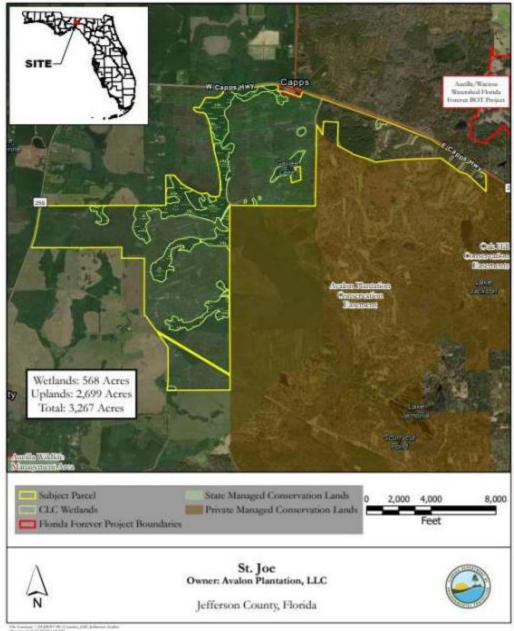


Subject Location Map

MEMORANDUM Frances Alford

April 14, 2023 Page Seven (7)

Aerial Map



Reg result (110, 2011 and 10) Reg limited (1, 11, 2011 and 10)

<u>MEMORANDUM</u>

Frances Alford April 14, 2023 Page Eight (8)

The photos on the next several pages were taken at the time of the inspection and are from the Albright report.



Photo 1: View of E Capps Hwy as it extends W; subject property at left in photo.



Photo 2: View of Avalon Rd as it extends S from E. Capps Hwy (subject right and left).

MEMORANDUM Frances Alford

Frances Alford April 14, 2023 Page Nine (9)



Photo 3: Alternative view of Avalon Rd as it extends N; subject property at left in photo.



Photo 4: View, facing W, of gated entrance on Avalon Rd.

MEMORANDUM Frances Alford

Frances Alford April 14, 2023 Page Ten (10)



Photo 5: Representative interior view of pine plantation and fire break.



Photo 6: View of 10 AC "out-parcel" along Galilee Lake at interior of subject property.

MEMORANDUM

Frances Alford April 14, 2023 Page Eleven (11)



Photo7: Representative interior view of subject property.



Photo 8: Representative interior view of wooded wetlands.

MEMORANDUM

Frances Alford April 14, 2023 Page Twelve (12)



Photo 9: Representative view of small creek extending through the site.



Photo 10: Representative interior view of interior car trail.

MEMORANDUM Frances Alford April 14, 2023 Page Thirteen (13)

"AS IS"/ "BEFORE" VALUE VALUATION OF THE PROPERTY BEFORE THE RESTRICTIVE EASEMENT

Since the property is first being valued in "as is" condition, without consideration for the impact of the proposed restrictive easement, the property was appraised in a traditional manner. The highest and best use was determined and sales with a similar highest and best use were used by the appraiser.

HIGHEST AND BEST USE-BEFORE

The concept of highest and best use is based upon the premise that a property should be valued based on the use which will produce the highest market value and the greatest financial return. This use must be legally permissible, physically possible, financially feasible and maximally productive.

Mr. Griffith concluded that the highest and best use analysis was for continued use as agricultural/silvicultural/recreational use.

Mr. Albright also concluded that the highest and best use was for continued agricultural/recreational use (quail plantation) with potential for future residential division.

Both appraisers recognize the limited development potential of the tract. They agree that the tract is suitable only for continued use as a recreational tract (quail plantation) silvicultural and agricultural at the present time. Based on my familiarity with the area and current trends, I concur with this conclusion.

BEFORE VALUATION-GRIFFITH APPRAISAL

Since the property is vacant, the sales comparison approach was relied upon. Mr. Griffith analyzed four sales which ranged in size from 1,145.13 acres to 4,389.03 acres. The sales occurred between November 2020 and April 2022. Prior to adjustments, the sales ranged in price per acre from \$3,645 to \$6,288. Mr. Griffith considered adjustments for conditions of sale, financing, market conditions, location, frontage/water, size, wetlands, highest and best use, utility, road frontage/access, improvements, timber, utilities and use/zoning. He applied qualitative adjustments to the sales and concluded that one sale was inferior and three sales were superior. Mr. Griffith concluded a value of \$5,700 per acre. This reflected a value indication of \$18,622,000 (RD). Mr. Griffith's conclusion is reasonable and is well supported. His sales share the same highest and best use as the subject.

MEMORANDUM Frances Alford April 14, 2023 Page Fourteen (14)

BEFORE VALUATION-ALBRIGHT APPRAISAL

Mr. Albright analyzed four sales which ranged in size from 1,145 acres to 4,389 acres. The sales occurred between May 2021 and June 2022. Prior to adjustments, the sales ranged in price per acre from \$5,823 to \$6,288. Mr. Albright considered adjustments for property rights, financing, conditions of sale, time/market conditions, location, size, shape/configuration, landscape/aesthetics, upland percentage, improvements, and entitlements. Mr. Albright concluded to a value towards the lower tendency of the range at \$6,000 per acre. This reflected a value indication of \$19,602,000. Mr. Albright's conclusion is reasonable and is well supported. His sales share the same highest and best use as the subject.

Three of Mr. Albright's sales were used by Mr. Griffith.

The following table summarizes the "Before" value conclusions reached by the appraisers:

Appraiser	Before Value
Griffith	\$18,622,000
Albright	\$19,602,000

"SUBJECT TO"/ "AFTER" VALUE VALUATION OF THE PROPERTY AFTER THE RESTRICTIVE EASEMENT

The subject parcel is proposed to be encumbered with a restrictive easement. The value of the restrictive easement is based on a "before" and "after" analysis of the property. This process involved appraising the subject property in the "before" situation as not encumbered by the easement, and then appraising the tract as if the easement is in place. The difference between the two figures represents the value associated with the acquired easement rights.

In a typical valuation after a proposed conservation/restrictive easement is in place, appraisers consider sales of tracts which sold either

- with a restrictive easement in place similar to that of the proposed subject easement or
- with a similar highest and best use to that of the subject, in that there was no likelihood of development either due to environmental issues, topography or location.

Each appraiser has prepared a summary of the impact which the proposed project easement will have on the property. Their summaries follow:

SUMMARY OF RIGHTS AS PREPARED BY MR. GRIFFITH Page 1

COMPARISON OF RIGHTS BEFORE AND AFTER CONSERVATON EASEMENT			
RIGHT	BEFORE	AFTER	IMPACT
Transferability	Owner has the right to sell, rent or mortgage.	Owner must notify Grantee of intent to sell.	Insignificant
Division of Property	Owner has the right to Subdivide into 183, 20 acre residential parcels	Only 2 subdivisions are allowed of not less than 1,000 acres	Minimal Impact since there is limited demand
Development Rights & Entitlements	Development potential is one dwelling unit per 20 acres.	Only four residential homes with a maximum of 15,000 SF of impervious areas.	Minimal Impact since there is limited development potential
Construction	Development as permitted by the current zoning ordinance	Only four permanent residential units permitted and agricultural buildings not to exceed 10,000 SF	Minimal Impact since there is limited development potential
Agricultural Uses	Silviculture and agricultural are allowed.	Current silviculture and agricultural activities are allowed in upland areas consisting of 2,699 acres.	Minor impact.
Expansion of Agricultural uses in Upland Areas	Permitted.	Cannot expand to a more significant agricultural use.	Minor impact to reflect best management practices.
Roads	Permitted in accordance with zoning.	Only existing roads	Insignificant
Hunting Rights	Permitted in accordance with state and local laws	Permitted.	None.
Commercial Mining	Not permitted	Not permitted	None
Public Access/Quiet Enjoyment	Public access permitted only with owner's approval.	Public access permitted only with owner's approval, except for on- going monitoring.	Minor impact

SUMMARY OF RIGHTS AS PREPARED BY MR. GRIFFITH Page 2

Timber/Land Clearing	Allowed	No harvesting in natural areas consisting of 985 acres	Minor impact since minor timber value in wetland areas
Control of Exotics	Property owner's discretion	Control to greatest degree possible	Slight impact since it is in the best interest to control exotics for silviculture
Carbon Credits	Allowed before the conservation easement	Same	No impact
Mitigation Bank	Allowed	Prohibited after the easement	Minor impact

SUMMARY OF RIGHTS AS PREPARED BY MR. ALBRIGHT

Rights	"Before"	"After"	Impact
Transferability	Owner has unlimited rights to sell, lease or mortgage.	Owner has right to sell, lease or mortgage. Grantee (State of Florida) has the right of first refusal.	Minimal as the owner retains rights to sell, lease or mortgage.
Subdivision	Owner has the right to subdivide the property as permitted by future land use and zoning regulations.	Owner retains the right to divide the property into a total of (2) parcels with each parcel no less than 1,000 AC.	Significant as the owner loses all rights to subdivide the property (particularly relevant due to the size of the subject tract).
Future Development Rights	Owner has the right to develop the maximum number of residences and related structures as permitted by current county regulations (maximum density of 1 unit per 20 AC).	Owner loses all future development rights with the exception of the right for (4) new residential areas. Residential areas include residence, driveway and outbuildings (15,000 cumulative SF each on 5 AC envelopes).	Significant as the owner loses a significant level of rights to develop the property for any use.
Site Development	Essentially unlimited ability to develop additional roads and other supporting site improvements (docks, fences, drainage, etc).	Continued use of existing site improvements with new development limited to the right to construct a new duck pond of no more than 50 AC and (1) dock on Galilee Lake.	Moderately significant.
Access to Property	Owner has exclusive rights to access the property and control other access.	Owner has the right to control and restrict public access; however, easement holder has right of access and periodic inspection given reasonable notice.	Moderate considering the owner currently can control public access and the easement holder's entry will only likely be occasional and not intrusive.
Agricultural Use	Owner has the right to maintain agricultural uses consistent with current zoning regulations.	Owner may continue existing silviculture operations within upland areas.	Low to moderate impact on value as timber production is the most appropriate agricultural use for the property.
Recreational Use (hunting)	Owner has rights to use property for recreation and hunting/fishing.	Owner has rights for continued recreational (hunting and fishing) use.	Minimal impact on value (owner retains recreational rights).
Mining or Excavation	Not permitted except by special use permit; no outstanding oil & gas reservations.	Exploration of oil, gas or other minerals is not permitted. Mining for materials is not permitted.	Relatively low level of impact acknowledging likely opposition to approval for mining or excavation. Also acknowledges very little foreseeable demand for oil, gas or mineral extraction.

The property is now being valued in "subject to" consideration for the impact of the proposed restrictive easement and the property was appraised in a traditional manner. The highest and best use was determined and sales with a similar highest and best use were used by the appraisers.

MEMORANDUM Frances Alford April 14, 2023 Page Nineteen (19)

HIGHEST AND BEST USE-AFTER

The proposed restriction requires that the appraisers re-visit their analysis of the highest and best use of the property, after the proposed easement is placed on the property. Both appraisers have again considered the four criteria of the highest and best use analysis (legally permissible, physically possible, financially feasible and maximally productive) and both are in agreement that the property with the proposed easement in place will continue to have a highest and best use of agricultural/silvicultural/recreational (quail hunting).

Both appraisers considered the rights that would be lost once the proposed easement is placed on the property. The conservation easement will cover the entire tract.

AFTER VALUATION-GRIFFITH APPRAISAL

Mr. Griffith analyzed four sales which ranged in size from 1,399.17 acres to 2,410 acres. The sales occurred between November 2018 and October 2021. Prior to adjustments, the sales ranged in price per acre from \$3,659 to \$5,643. Mr. Griffith considered adjustments for conditions of sale, financing, market conditions, location, frontage/water, size, wetlands, highest and best use, utility, conservation easement, road frontage/access, improvements, timber, utilities and use/zoning. He applied qualitative adjustments to the sales and concluded that two sales were inferior, and two sales were superior. Mr. Griffith concluded a value of \$4,600 per acre. This reflected a value indication of \$15,028,000 (RD). Mr. Griffith's conclusion is reasonable and is well supported. His sales share the same highest and best use as the subject.

AFTER VALUATION-ALBRIGHT APPRAISAL

Mr. Albright analyzed five sales which ranged in size from 1,270 acres to 9,500 acres (two transactions, 4,560 & 4,940). The sales occurred between March 2020 and November 2022. Prior to adjustments, the sales ranged in price per acre from \$3,659 to \$7,411. Mr. Albright considered adjustments for property rights, financing, condition of sale, time/market conditions, location, size, shape/configuration, landscape/aesthetics, upland percentage, improvements, and entitlements. Mr. Albright applied qualitative adjustments to the sales and concluded that one sale was inferior and four sales were superior. In the final analysis, he concluded towards the lower central tendency of the range of \$4,800 per acre. This reflected a value indication of \$15,682,000 (RD). Mr. Albright's conclusion is reasonable and is well supported. His sales share the same highest and best use as the subject.

The following table summarizes the value conclusions reached by the appraisers:

Appraisers	Before Value	After Value	Restrictive
			Easement Value
Griffith	\$18,622,000	\$15,028,000	\$3,594,000*
Albright	\$19,602,000	\$15,682,000	\$3,920,000*

*Both appraisals are subject to the hypothetical condition that the proposed easement exists in the after scenario.

MEMORANDUM Frances Alford April 14, 2023 Page Twenty (20)

HYPOTHEHETICAL CONDITIONS:

This appraisal and the review assume that a conservation easement, (as referenced in the appraisals), is placed on the subject property.

EXTRAORDINARY ASSUMPTIONS:

The proposed Conservation Easement provided to the appraisers reflects a draft copy only and has not been accepted by the parties involved. Therefore, it is an assumption of this valuation and this review that the finalized Conservation Easement will be significantly similar to the draft version. If the terms and conditions of the Conservation Easement are revised or amended, the appraisers and the reviewer reserve the right to revise the analysis and valuation based upon these changes. <u>MEMORANDUM</u> Frances Alford April 14, 2023 Page Twenty-one (21)

The scope of the review involves developing an opinion to address the five specific qualities in the work under review. These include completeness, accuracy, adequacy, relevance and reasonableness.

- Completeness: Both appraisal reports satisfy the requirements of the Supplemental Appraisal Standards for the Board of Trustees and the Uniform Standards of Professional Appraisal Practice.
- Accuracy: Overall, the reports meet the general requirements described in the appraisal instructions specific to the assignment and accurately reflect the assignment conditions. The math and analysis with the reports is accurate. The reports accurately discuss the approaches to value used, and those not used. The valuation methodologies used are appropriate and correctly applied.
- Adequacy: The work presented in each appraisal report meets the minimum requirements for its intended use. Following the stated scope of work in the appraisals, and in compliance with the Supplemental Appraisal Standards for the Board of Trustees (March 2016), the documentation, verification, information, data, support and analysis in each report is adequate and meets minimum requirements.
- Relevance: Overall, the appraisal reports contain significant data and reasonable analysis that is appropriate and relevant to the conclusions and opinions. The Sales Comparison Approach was relevant and applicable in both appraisal reports, as it mirrors the thinking of buyers and sellers in the marketplace. Qualitative analysis of the subject and sales was used in both appraisals, in which the appraisers relied upon logical reasoning to differentiate the magnitude of a positive or negative adjustment in certain areas of adjustment. Neither appraiser considered the Cost or Income approach to value, as they were not considered relevant to the valuation of vacant land.
- Reasonableness: The data, analyses, conclusions and opinions of value in both reports are considered reasonable and adequately supported overall.

Based on these conclusions, I find both appraisal reports for the subject property to be reasonably supported, appropriately analyzed and adequately performed in accordance with generally accepted appraisal practices. Further, I find the opinions of value to be credible and adequately supported given the scope of work, and the intended use of the appraisal.

Therefore, it is my opinion that the appraisals adequately meet the requirements of the Supplemental Appraisal Standards for Board of Trustees, revised March 2016, the Uniform Standards of Professional Appraisal Practice (2020-2021), effective until December 31, 2023.

THE REVIEWER APPROVES THE APPRAISAL REPORTS

MEMORANDUM

Frances Alford April 14, 2023 Page Twenty-two (22)

CERTIFICATION

I certify that, to the best of my knowledge and belief:

- The statements of fact contained in this report are true and correct.
- The reported analyses, opinions, and conclusions are limited only by the reported assumptions and limiting conditions and are my personal, impartial, and unbiased professional analyses, opinions, and conclusions.
- I have no present or prospective interest in the property that is the subject of the work under review and no personal interest with respect to the parties involved.
- I have no bias with respect to the property that is the subject of the work under review or to the parties involved with this assignment.
- My engagement in this assignment was not contingent upon developing or reporting predetermined results.
- My compensation is not contingent on an action or event resulting from the analyses, opinions, or conclusions in this review or from its use.
- My compensation for completing this assignment is not contingent upon the development or reporting of predetermined assignment results or assignment results that favors the cause of the client, the attainment of a stipulated result, or the occurrence of a subsequent event directly related to the intended use of this appraisal review.
- My analyses, opinions, and conclusions were developed, and this report has been prepared, in conformity with the *Uniform Standards of Professional Appraisal Practice*.
- I have made a personal inspection of the subject of the work under review.
- No one provided significant appraisal or appraisal review assistance to the person signing this certification.
- The reported analyses, opinions, and conclusions were developed, and this report has been prepared, in conformity with the Code of Professional Ethics and Standards of Professional Appraisal Practice of the Appraisal Institute.
- The use of this report is subject to the requirements of the Appraisal Institute relating to review by its duly authorized representatives.
- As of the date of this report, I **have** completed the continuing education program for Designated Members of the Appraisal Institute.

The appraisals reviewed are in substantial compliance with the Uniform Standards of Professional Appraisal Practice, the Supplemental Appraisal Standards for the Board of Trustees, as well as Rule 18-1.006, Florida Administrative Code (FAC).

Rhondallenolt

Rhonda A. Carroll, MAI, AI-GRS, AI-RRS State Certified General Real Estate Appraiser RZ 459 April 14, 2023 Date

> ATTACHMENT 4 PAGE 103