

READINESS AND RECREATION INITIATIVE FY2024-2025 APPLICATION WORKSHOP

Linda Reeves and Lauren Cruz

Division of State Lands / Land and Recreation Grants Section Florida Department of Environmental Protection

Tallahassee | March 4, 2024



LAND AND RECREATION GRANTS SECTION AGENDA

Presentation Agenda

- Land and Recreation Grants Section Introduction
- Program Overviews
- LWCF + REPI Program Intent
- FY2024-2025 LWCF + REPI Application Cycle
- Eligibility Requirements
- LWCF + REPI Application
- Supporting Documentation
- Questions





LAND AND RECREATION GRANTS SECTION INTRODUCTION

Land and Recreation Grants Section

The Land and Recreation Grants Section (LRGS) promotes and fosters partnerships to enhance and sustain Florida's natural and cultural resources and provide increased outdoor recreational opportunities for Florida residents and visitors. Housed within the Division of State Lands, LRGS administers state and federally funded grants, including:

- Florida Communities Trust (FCT)
 - Parks and Open Space
 - Stan Mayfield Working Waterfronts
- Florida Recreation Development Assistance Program (FRDAP)
- Land and Water Conservation Fund (LWCF)
 - Outdoor Recreation Legacy Partnership (ORLP) Program
 - Readiness and Recreation Initiative Grant Program (LWCF + REPI)
- Recreational Trails Program (RTP)

These competitive grant programs provide funding assistance for the acquisition of recreation, conservation, and working waterfront properties, and the development of public recreational facilities. The <u>LRGS website</u> provides information regarding program guidance, application cycles, reporting requirements, and webinar announcements.

LAND AND WATER CONSERVATION FUND (LWCF)

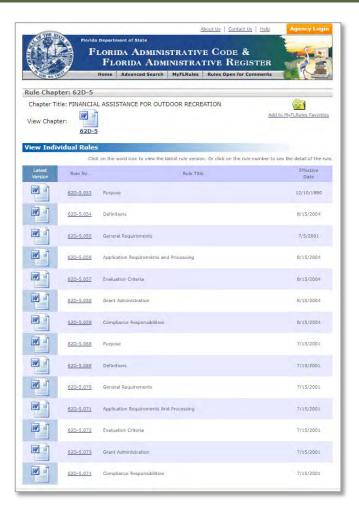


LAND AND RECREATION GRANTS SECTION LAND AND WATER CONSERVATION FUND

Land and Water Conservation Fund

The Land and Water Conservation Fund (LWCF) Program is a competitive, federal program authorized by Congress that provides for the acquisition or development of land for public outdoor recreation. LWCF funds are appropriated by Congress to the U. S. Department of the Interior, National Parks Service (NPS), and NPS allocates the funds through state agencies as a grant program to state and local governments. It is administered at the state level by the Florida Department of Environmental Protection.

<u>Rule Chapter 62D-5, F.A.C.</u> outlines all of the rules that govern the LWCF. It is a great resource of programmatic information, including general requirements, application requirements and processing, application evaluation criteria, grant administration, and compliance responsibilities.



Land and Water Conservation Fund (LWCF) Manual



LAND AND RECREATION GRANTS SECTION LAND AND WATER CONSERVATION FUND

LWCF Application Information

Eligible applicants include county governments and incorporated municipalities of the state of Florida and other legally constituted local governmental entities with the legal responsibility for the provision of outdoor recreational sites and facilities for the use and benefit of the general public.

Grant thresholds are established annually, and dependent upon funding allocation by the NPS. Project sponsors are required to meet a 1:1 match ratio.

Applicants must have and demonstrate adequate site control of project sites and are able to construct, operate, and maintain the area for the period of time sufficient to satisfy the dedication period as required <u>62D-5, F.A.C.</u> and the <u>LWCF Program Manual</u>.

Permissible uses of funds include the acquisition of land and waters, or public access to them, for recreational purposes, the development of outdoor recreation and supporting facilities, or a combination of both categories.

READINESS AND ENVIRONMENTAL PROTECTION INITIATIVE (REPI)



LAND AND RECREATION GRANTS SECTION READINESS AND ENVIRONMENTAL PROTECTION INTEGRATION

Readiness and Environmental Protection Integration

The Department of Defense's (DOD) Readiness and Environmental Protection Integration (REPI) Program preserves military missions by supporting cost-sharing agreements between the Military Services, other federal agencies, state and local governments, and private conservation organizations to avoid land use conflicts near military installations, address environmental restrictions that limit military activities, and increase resilience to climate change.

The REPI Program is administered by the Office of the Secretary of Defense (OSD).

Since FY 2003, DOD has secured \$1.24 billion with over \$1.13 billion in non-Department partner contributions to protect over 1.18 million acres of land at 120 locations across 35 states and territories to preserve key operational assets, infrastructure, and capabilities.





LAND AND RECREATION GRANTS SECTION READINESS AND ENVIRONMENTAL PROTECTION INTEGRATION

Authorities

The REPI Program supports partnerships per 10 U.S.C. §2684a, which authorizes agreements between the Military Services, private conservation groups, and state and local governments to acquire real property interests –as well as per authorities of the Sikes Act (16 U.S.C. §670 c-1) and IGSA (10 U.S.C. §2679)

REPI Projects

Office of Secretary Defense (OSD) manages REPI encroachment management partnerships as an internal-DOD Program, issuing guidance and providing funding to the Services for REPI projects

Services implement projects, including projects that are funded only with Service O&M funds (not REPI Program funds)

Source of Funding

National Defense Authorization Act (NDAA) line item to fund implementation of the partnerships authorized by 10 U.S.C. §2684a, as well as projects and activities executed under Sikes Act (16 U.S.C. §670 c-1) and IGSA (10 U.S.C. §2679) Authorities



LAND AND RECREATION GRANTS SECTION READINESS AND ENVIRONMENTAL PROTECTION INTEGRATION

Readiness and Environmental Protection Integration

Florida is home to 20 major military installations, 3 of 10 unified combatant commands, and the military's only east coast space launch facility. In addition, it hosts 2 of only 4 Navy deep water ports in the country with adjacent airfields, 1 of only 3 Navy Fleet Readiness Centers, and the Marine Corps' only maritime prepositioning force facility.

Through FY 2022, DOD and its partners have spent nearly \$228 million on REPI projects at 11 installations in Florida.

For all REPI Project Profiles visit: http://www.repi.mil/BufferProjects/ProjectList.aspx.



SENTINEL LANDSCAPES



LAND AND RECREATION GRANTS SECTION READINESS AND RECREATION INITIATIVE GRANT PROGRAM

Sentinel Landscapes

The U.S. Department of Agriculture, U.S. Department of Defense, and U.S. Department of the Interior established the Sentinel Landscapes Partnership in 2013 through a Memorandum of Understanding (updated in 2022).

Sentinel landscapes are areas where conservation, working lands, and national defense interests converge. They are anchored by at least one high-value military installation or range and contain high priority lands for USDA, DOD, and DOI.





LAND AND RECREATION GRANTS SECTION READINESS AND RECREATION INITIATIVE GRANT PROGRAM

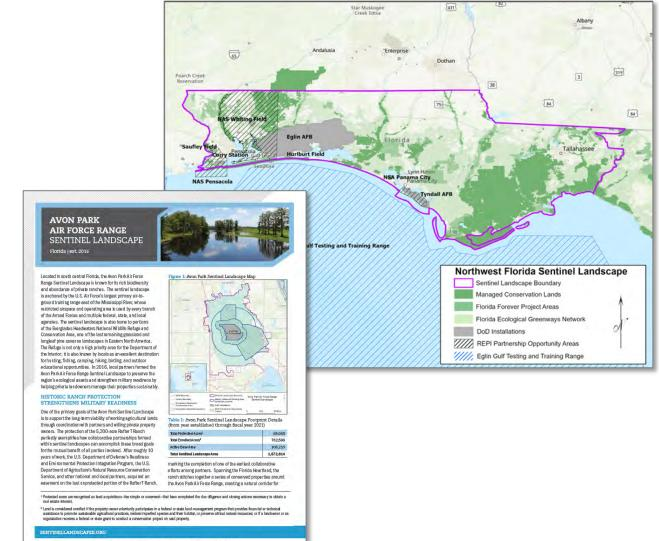
Sentinel Landscapes

The Sentinel Landscapes Partnership's goals are to:

- Strengthen military readiness
- Bolster agricultural and forestry productivity
- Conserve natural resources
- Improve outdoor recreation access
- Enhance climate change resilience

Florida has two sentinel landscapes:

- <u>Avon Park Air Force Range</u>
- Northwest Florida



READINESS AND RECREATION INITIATIVE GRANT PROGRAM (LWCF + REPI)



Readiness and Recreation Initiative Grant Program

The Department of Defense and the Department of the Interior have joined forces to preserve land around military installations and improve access to outdoor recreation for millions of Americans and defense communities.

Through the new Land and Water Conservation Fund (LWCF) State Assistance + Readiness and Environmental Protection Integration (REPI) Partnership Challenge Program, known as the **Readiness and Recreation Initiative Grant Program**, DOI's National Park Service will provide \$40 million in funding from unobligated LWCF Program balances to safeguard natural areas, protect water resources, preserve cultural heritage sites, and provide recreation opportunities for the public. The REPI Program will provide a matching \$40 million in funds to support projects within an existing REPI agreement area.

Authorized by Congress, the program provides for the acquisition or acquisition and development of compatible recreation facilities on public lands within a REPI Partnership Agreement area.

LWCF + REPI FY2024-2025 APPLICATION CYCLE



Readiness and Recreation Initiative Grant Program

FY2024-2025 LWCF + REPI Grant Application Cycle

Applicants must submit one (1 original) of the completed application and all supporting documents during the announced submission. **Use a soft covered binder, not a HARD 3-ring binder.** All supporting documents or attachments must be clearly tabbed according to the application instruction checklist provided for both the State and Federal portions of the grant application.

The Readiness and Recreation Initiative Grant Program Application Cycle does not provide for a deficiency period.

Each eligible application shall be evaluated on the basis of the information provided in accordance with the original application, LWCF program rule and the National Park Service's <u>Notice of Funding</u> <u>Opportunity (NOFO) P24AS00526</u>. Applications submitted without all required State and Federal documentation will be marked as incomplete and will not be eligible to compete for funding.



LWCF + REPI FY2024-2025 APPLICATION CYCLE

Eligibility Requirements



LAND AND RECREATION GRANTS SECTION FY2024-2025 LWCF + REPI GRANT APPLICATION CYCLE: ELIGIBILITY

Eligible Applicants

Eligible applicants include state agencies and local units of government (e.g., state political subdivisions such as cities, counties, and special purpose districts such as park districts).

Applicants must demonstrate that they are party to an active REPI Partnership Agreement or partnered with a nonprofit organization included in the <u>REPI Program Partners</u> that is party to an active REPI Partnership Agreement.

Project sponsors are limited to **one (1) application** per eligible applicant for the FY2024-2025 LWCF + REPI Application Cycle.





LAND AND RECREATION GRANTS SECTION FY2024-2025 LWCF + REPI GRANT APPLICATION CYCLE: ELIGIBILITY

Eligible Projects

Land acquisition only or acquisition with compatible recreation development (aka, "combination") projects that meet a priority outdoor recreation need or goal as identified in the Florida's SCORP as well as that of the project sponsor, and that will provide compatible land use within the REPI Program Area.

Projects must create or expand public outdoor recreational opportunities for the general public, including for nearby residents and military families associated with the military installation within the REPI Program Area. They should promote compatible land uses for military installations within REPI Program Areas, particularly land uses related to compatible recreation development, advancing conservation or climate resilience (only if offering compatible public access), and related uses. Proposed projects must advance the goals of an active REPI Partnership.





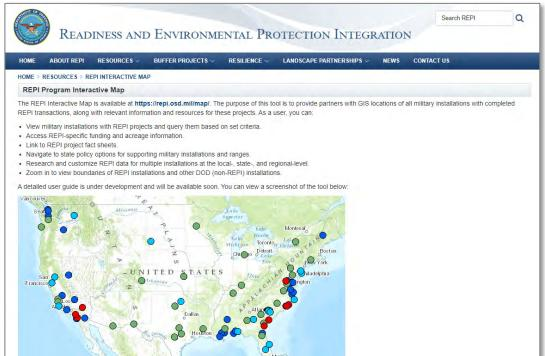
LAND AND RECREATION GRANTS SECTION FY2024-2025 LWCF + REPI GRANT APPLICATION CYCLE: ELIGIBILITY

Eligible Project Site(s)

Successful proposals will be located within an active REPI Program Area or in an area where there is active interest in establishing a new REPI Program Area (areas within the vicinity of, or ecologically related to, a military installation or military airspace).

The REPI Program Interactive Map is available at <u>https://repi.osd.mil/map/</u>.

Eligible project sites must promote compatible land uses for military installations within REPI Program Areas, particularly land uses related to compatible recreation development, advancing conservation or climate resilience (only if offering compatible public access), and related uses.



LWCF + REPI FY2024-2025 APPLICATION CYCLE

Application




Readiness and Recreation Initiative Grant Program

FY2024-2025 LWCF + REPI Grant Application

The State of Florida's Land and Water Conservation Fund (LWCF) grant application, DRP-121, became effective on August 7, 2023. For the purpose of the Readiness and Recreation Initiative Grant Program, this form has been modified to meet LWCF + REPI funding specific criteria.

The application is twenty-eight (28) pages, of which the initial nineteen (19) are fillable.

The FY2024-2025 Readiness and Recreation Initiative Grant Program Application Cycle does not provide for a deficiency period. Incomplete applications submitted with missing information will not be eligible to compete for funding.





Part I – General Information A. Applicant Information, page 1

The initial page of the application requests information on the project sponsor, including:

- Applicant Name: The applicant's name must match that registered in <u>MyFloridaMarketPlace</u> (MFMP).
- Unique Entity Identifier (UEI)
- Federal Employer Identification Number (FEIN)
- Population: The population must be gathered from the <u>2020</u> <u>Census</u>.
- Contact Person: The contact information provided must be for a staff member of the project sponsor and cannot be listed as a consultant of nonprofit organization member.

To finalize this page, have an authorized representative sign at the bottom with their title and signature date.

equired Signatures: Adobe Signature		
	(DEP USE ONLY) Received:	
	Postmarked:	
	Application Number:	
ART I - GENERAL INFORMATION . APPLICANT INFORMATION		
1. Name of Applicant:		
2. A. Unique Entity Identifier (UE	El):	-
(Must be 12 characters, not includin) Numbering System (DUNS#)	g dashes, can be siphs, numeric, or both. Replaced Data Univer	rsal
	tion (FEIN), as known the Federal Tax Identification n	umba
Carling and Service and and	and a fundamental second se	1.1.1.1.1
"(This number must be registered a	at My Florida Market Place with the address the warrant will be forward	ded)
3. Population		
4. Current Operating Budget:	application sponsor(s), not just the project budget.)	
 Current Operating Budget: (This is the operating budget for the 5, Contact Person; 	application sponsor(s), not just the project budget.) Title:	
 Current Operating Budget: (This is the operating budget for the 5, Contact Person; 	application sponsor(s), not just the project budget.) Title: omeone who will be in direct contact with DEP and is responsibl	le for
 Current Operating Budget: (This is the operating budget for the 5, Contact Person; (The contact person should be s sdministering the grant if swarde Address; Street/PO Box; 	application sponsor(s), not just the project budget,) Title: omegne who will be in direct contact with DEP and is responsibi ed.)	
 Current Operating Budget: (This is the operating budget for the 5, Contact Person; (The contact person should be s sdministering the grant if swarde Address; Street/PO Box; 	application sponsor(s), not just the project budget.) Title: omeone who will be in direct contact with DEP and is responsibl	
 Current Operating Budget: (This is the operating budget for the Contact Person; (The contact person should be s schninistening the grant if awaros Address: Street/PO Box (Needs to be address registered different, please specify.) 	application sponsor(s), not just the project budget.) Title: omegne who will be in direct contact with DEP and is responsibi ed.)	
 Current Operating Budget: (This is the operating budget for the Contact Person: (The contact person should be s sdministering the grant if awards Address: Street/PO Box (Needs to be address registered different, please specify.) City/State: 	application sponsor(s), not just the project budget.) Title: comeone who will be in direct contact with DEP and is responsibled.) in My Florida Market Place where warrent will be sent. #conts Zip Code:	
 Current Operating Budget: (This is the operating budget for the 5, Contact Person; (The contact person should be s sdministering the grant if awards Address: Street/PO Box (Needs to be address registered different, please specify.) City/State: Telephone: () 	spplication sponsor(s), not just the project budget.) Title: Omegine who will be in direct contact with DEP and is responsible in My Florida Market Place where warrant will be sent. if conta Zip Code:	
 Current Operating Budget: (This is the operating budget for the Contact Person: (The contact person should be s sdministering the grant if awards Address: Street/PO Box (Needs to be address registered different, please specify.) City/State: 	spplication sponsor(s), not just the project budget.) Title: Omegine who will be in direct contact with DEP and is responsible in My Florida Market Place where warrant will be sent. if conta Zip Code:	
 Current Operating Budget: (This is the operating budget for the Contact Person: (The contact person should be s schministering the grant if swarde Address: Street/PO Box: (Needs to be address registered different, please specify.) City/State: Telephone: () E-mail: 	application sponsor(s). not just the project budget.)	act is
 Current Operating Budget: (This is the operating budget for the Contact Person: (The contact person should be s schministering the grant if swarde Address: Street/PO Box: (Needs to be address registered different, please specify.) City/State: Telephone: () E-mail: 	application sponsor(s), not just the project budget.)Title:	act is



Part I – General Information B. Project Information, page 2

The second page of the application includes project specific information, such as the name, acreage, location, and project type (acquisition or acquisition and development combination).

In addition, you should provide all information for any grant funds that have been used within the project boundary to develop existing facilities. An example of this may include an existing trail developed with funding assistance from the Recreational Trails Program.

The bottom portion of this page describes several of the attachments that must be tabbed and included in your submission.

- 4	6	Florida Department of Environmental Protection
(6	READINESS AND RECREATION WITHATIVE GRANT PROGRAM.
1	Ċ,	GRANT APPLICATION PACKAGE
в.		OJECT INFORMATION
	1.	Name of Project:
		1)
		2)
		3)
		4)
	2.	Acreage of Project:
	3.	Project Type (Check One): Acquisition or acquisition and development combination. Acquisition:
	4.	Project Location: Street Address:
		City Zip Code: (If the project is not located in a city, list the city nearest to the project site.) (zip code + 4)
	5.	GIS Coordinates: Latitude: Longitude:
		a) Submit a boundary map of the project area providing a description and sketch of the project area boundaries, display known easements and be legally sufficient to identify the project area. Also, depict where and how the public will access the site, parking, etc. Plat maps may be accepted if the above criteria are identified. Use either an 8 ½ x 11 or 11x17 map. Aerial photographs are accepted as boundary maps, as long as the boundaries are identified.
		(Tab as Exhibit "I")
		 b) Submit color, on-site photographs for your application, sufficient to depict the physical characteristics of the project area
		 b) Submit color, on-site photographs for your application, sufficient to depict the physical characteristics of the project area. (Tab as Exhibit "J")
		characteristics of the project area.




Part I – General Information B. Project Information (cont'd), page 3

Page three (3) of the application is a continuation of the project specific information. This section requires information regarding your project's Legislative Districts. If you are unsure of your district(s), use the links below:

- Legislative District: <u>Find Your Legislators</u>
- Congressional District: <u>Find Your Representative</u>

Additionally, this section continues with several of the attachments that must be tabbed and included in your submission. We will further review the required attachments later in our presentation.





Part I – General Information C. Financial Information, pages 4 & 5

Continuing with the general information segment, pages four (4) and five (5) request information regarding the project proposal's budget. Applicants should provide the land purchase prices and the development costs to determine the total project cost.

The LWCF Act specifically excludes acquisition support costs from eligibility (see 54 U.S.C. 200305(e)(2)(A)) so such costs should not be proposed to be part of the grant share or to meet the match share.

LWCF funds requested cannot exceed \$5,000,000. A matching share meeting the 1:1 minimum requirement must be secured or firmly committed at the time of application. It must be supported by a signed letter from the funding partner, confirming the type (cash or in-kind) and amount or value of the contribution.

Letter(s) of Support Documenting Secured Contributions of Matching Share must be included as Attachment N15.

	PROTECTION INTEGRATION	ent of Environmental Protectury ENTXON INTUSTIVE GRAVIT INCODINAN UNE ASSOCIAVES (LINET) I TRADUCSS AND EXPLOSION INTERNO PRIVINGINA CALLENCE PROCESSI PELICA TION PROVINGING
Pior MID. Department vol Eller SEAMINE SEAMINE SEAMINE SEAMINE SEAMINE SEAMINE JAHIE AND IMPERSIONAL THE SEAMINE SEAMINE SEAMINE PROTECTICAL INFERENCES (SEAMINE SEAMINE) DESAMINE SEAMINE SEAMINE SEAMINE SEAMINE SEAMINE SEAMINE SEAMINE SEAMINE SEAMINE SEAMINE SEAMINE SEAMINE SEAMINE SEA	Nominental Procession Inflative convert Procession Gravice LINCT / REAL MOSE AND ENVIRONMENT INFORMED FOR LINCE PROCESSOR INFORMATION PROPOSE	ure development. If project is an site plan the proposed elements to be ation.
		ES: Primary facilities include all recreation
C. FINANCIAL INFORMATION <u>ACQUISITION AND ACQUISITION/DEVELOPMENT COM</u> Enter an amount on each line and round to the nearest hun Enter an amount on each line and round to the nearest hun	ABINATION PROJECTS Indred dollars.	ach access picnic facilities, fishing piers, uctures for recreational facilities, etc. planning and site preparation should be to be included in the development, list the
Enter an amount on each line and rotated or actual) a. Land purchase price (estimated or actual)		in any dan or bike trail)
a. Land purchase provident of actual)	\$	port facilities are facilities which cannot
a. Land period b. Development costs (estimated oractual) c. Total Project Costs [Add a. and b.] This figure (Line C) should not total more than \$10,00	\$	ept restrooms, bathhouses or
c. Total Project Costs [Add a and 0.5] This figure (Line C) should not total more than \$10,00 Refer to Chapter 62D-5.070(6), F.A.C. for complete infor types: LWCF assistance is provided on a 50% matching Total Project Cost (Line F) must equal the grant requ available (Line E). This figure (Line F) should not too of this application.	basis, with a 1:1 match of 1 local funds lest (Line A) plus the total local funds tal more than \$10,000,000 for the purpose tal more than \$10,000,000 for the purpose	ceive no points when being scored, and must be completed with one (Tab as Exhibit "H")
of this approach	Line A 5	
1. LWCF Funds Requested:	Line B\$Contributions of	1 1
 REPI Funds Requested: (Must be supported by REPI Partnership Agreement Letters of Matching Share clearly stating the amount and type of contri- 		1 1
a Local Funds Available:	Line CS	
a. Cash: b. In-Kind: c. Total Match Funds Available:	Line D\$ Line E\$ Sum of Lines A, B, and C	1
4. Total Cost of Proposed Project:	Line F \$Sum of Lines A, B and E (Should not total more than \$10,000,000	n
Project Elements (COMPLETE FOR ALL PF Acquisition/Development Combination Projec On page 7 & 8, list the Project Elements for t with the related tasks and deliverables. Prim separately. Use as many project elements a	his application. The Project Elements ary facilities and support facilities should be liste ary facilities and support facilities should be liste	ad
separately. Use so the element in VO	ur conceptual site plan. Subline on page 7 8	8 Prost & ed to a
of this application. The site plan must CL project elements. The site plan must CL	EARLY DELINEATE using cold g, facilities proposed for funding (page 7 & 8 g, facilities proposed for funding (page 7 & 8	een) in 29
facilities/opportunities currently representation (Effective 05-07-07) (Moorning for k = 05 + 05)	- religions	
And Annual Contraction		




Part I – General Information C. Financial Information: Project Tasks, Deliverables, and Required Documentation, pages 6, 7 and 8

The following segment of the application covers the project tasks, deliverables and required documentation for reimbursement.

List all elements for development on the site, as well as the project's acquisition costs. The LWCF Act requires that any park or other outdoor recreation area benefiting from assistance from the LWCF through the LWCF + REPI funding opportunity, whether for acquisition or acquisition and development purposes, provide a plan for site development.

Remember to include each element identified in this segment on your conceptual site plan. Submit a conceptual site plan displaying the site boundary and facilities existing or to be developed. The site plan must correlate with the project boundary map and project elements.

The site plan must **CLEARLY DELINEATE** using color codes between facilities/opportunities currently existing, facilities proposed for funding in this application and facilities planned for future development. If project is an acquisition project, be sure to submit on the site plan the proposed elements to be developed as listed on page 18 of this application. Also identify different LWCF phases on the site plan and any other grant funds that have been applied on site.





PA

Part II – Evaluation Criteria A. General Criteria, 1. Capital Improvement Plan, page 9

The next section of the application, Part II – Evaluation Criteria, begins on page 9.

Documentation must be submitted to demonstrate that the proposed project has been identified, in whole or in part, within the sponsor's Capital Improvement Plan (CIP). For this segment, an attachment a copy of the discussed materials must be included as "Attachment A". *Responses must pertain to the development portion of the project.*

If the project has been identified in the CIP, sponsors must provide:

- 1. A letter from the agency's city or county manager certifying the five-year capital improvement schedule is officially adopted and date adopted.
- 2. A copy of the five-year Capital Improvement Schedule included in the applicant's adopted Local Comprehensive Plan, stating project by name, amount and year.

If the project identified as part of the plan through an adopted resolution committing the applicant to amend their CIP, sponsors must provide:

1. A copy of a fully executed resolution amending the existing schedule to include the development of the proposed project. The resolution must clearly indicate the development of the proposed project by name, year and amount, and cannot be older than 3 years.

C 2	20		Florida Departmen	n of Enviro	annental Protection
2))	VERWITT HITTER CET	SERVATION FUND STA	TE ASSISTIN	TATIVE GRAWT PROGRAM MCE(LMOF) « REALINESS AND ENVRIMMENTI L JERRINP DUALLEL SE PROST
-	2		GRÁWT AL	PPLICATIO	W PACKAGE
11-1	EVALUATI	ON CRITERIA	5		
GE	NERAL CRI	TERIA			
1.	CAPITAL I	WPROVEMEN	PLAN (CIP FOR	RACQUI	STION)
F					in the applicant's Capital Improvement ae (3) fiscal years?
i	 A letter mprovement 	nt schedule is o	officially adopted	and dat	mager certifying the five-year capita te adopted. Project will not receive a the date CIP was adopted.
19	AND-				
ł	ocal Comp	prehensive Pla not the same	n, stating project	t by nam	dule included in the applicant's adopted le, <u>amount</u> and year (County or City Schedules) Highlight project name,
					(Tab as Exhibit "A") (20 points)
		Yes	No		
1	OR-				
t	he applican		r Capital Improve		rough an adopted resolution committing n or Schedule and complete the project
0	1) A copy of development	it of the prop nt of the propo	posed project.	The re	the existing schedule to include the solution must clearly indicate the ag and amount, and <u>cannot be older</u>
					(Tab as Exhibit "A") (10 points)
	_	Yes	No		
		1			

DEP Charles the control of the standard of the second states of the second




Part II – Evaluation Criteria

A. General Criteria, 2. State Comprehensive Outdoor Recreation Plan – pages 10 & 11

Part II – Evaluation Criteria, continues page 10, beginning with the State Comprehensive Outdoor Recreation Plan (SCORP).

Section 2A: Applicants must explain how the proposed project would address one or more of the issues, recommendations or goals identified in the State Comprehensive Outdoor Recreation Plan. Use the <u>OUTDOOR RECREATION IN FLORIDA – Current</u> <u>SCORP (Chapter 5)</u>. Provide quotations or other appropriate references with explanations to justify the correlation.

Section 2B: Project applicants must locate their region and circle each priority resource/facility need as proposed in the project. These elements must match those listed within the budget information on pages 7 & 8 of this application.





Part II – Evaluation Criteria A. General Criteria, 3. Public Participation, page 12

Page 21 of the application requests information regarding public participation for the proposed project. To receive points for this section, any meetings, presentations, or surveys *must be held in the current year or within the previous 3 years of application.* Each of the three meetings must be held separately to receive each set of points. Meetings also must be held prior to the application submittal.

3A. Sole-purpose Meeting: Demonstrate that a pre-advertised public meeting was held <u>solely</u> for the purpose of discussing the proposed project.

• Attach a copy of the ad and proof of publication for the advertisement. Advertisement needs to state where and when advertised.

3B. Regularly Scheduled Meeting: Demonstrate that the project was discussed at a regularly scheduled meeting of the applicant's advisory board responsible for park, recreation and leisure service activities. City or County Commissions are not considered advisory boards. The board must be an appointed group of citizens, such as a parks and recreation advisory board, who would normally review projects similar to the proposed grant application. Planning and Zoning or similar boards may be used if a parks and recreation advisory board does not exist.

• Provide a copy of the minutes of the advisory board meeting(s) where this project was discussed.

3C. Public Input: Demonstrate that public input on the proposed project was obtained through presentations to community organizations, neighborhood associations and/or a written opinion survey.

• Provide documentation (dated minutes from the meeting where the project was discussed, or a thank-you letter from an organization, association, etc.) showing that presentations regarding this project were made to community organizations or groups OR provide a copy of the survey, who was surveyed, AND a summary of the results.



Fronds Department of Environmental Prohibition

FEALINESS AND RECREATION INITIATIVE BRANT PROBRAM ANTA VERTLE SERVATION FUNDS TATE ASSISTINCE (LINCH + READINESS AND ENVIRONMEL) (LI FRITE TA MINTERSHIPS) FOR THERE NO CALLENCE PROTEINING STANT APPLICATION FOR DAUGH

3. PUBLIC PARTICIPATION

Indicate which of the following apply (Check ALL that apply): (To receive points for this section any meetings, presentations, or surveys must be held in the current year or within the <u>previous 3 years</u> of application and each of <u>the three meetings must</u> <u>be held separately to receive each set of points</u>. (Meetings also must be held prior to the <u>application submittal</u>.)

____A. A pre-advertised public meeting was held <u>solely</u> for the purpose of discussing the proposed project. Attach a copy of the ad <u>and</u> proof of publication for the advertisement. Advertisement needs to state where and when advertised. If not advertised in a newspaper, a written explanation as to how, when and where advertised, along with a copy of notice/advertisement.

(Tab as Exhibit "C-1") (10 points)

_B The project was discussed at a <u>regularly</u> scheduled meeting of the applicant's advisory board responsible for park, <u>recreation</u> and leisure service activities. Provide <u>a copy of the minutes</u> of the advisory board meeting(s) where this project was discussed. The board must be an appointed group of citizens, such as a parks and recreation advisory board, who would normally review projects <u>similar to</u> the proposed grant application. Planning and Zoning or similar boards may be used if a parks and recreation advisory board does not exist. CITY OR COUNTY COMMISSIONS ARE NOT CONSIDERED ADVISORY BOARDS.

(Tab as Exhibit "C-2") (7 points)

C. Public input on the proposed project was obtained through presentations to community organizations, neighborhood associations and/or a written opinion survey. Provide documentation (<u>dated minutes from the meeting</u> where the project was discussed, or a thank-<u>you letter</u> from an organization, association, etc.) showing that presentations regarding this project were made to community organizations or groups OR provide a <u>copy of the survey</u>, who surveyed, AND a <u>summary of the results</u>. Letters of support are not acceptable to receive points.

(Tab as Exhibit "C-3") (4 points)

4. LINEAR PARK

The proposed project is for linear park purposes. A linear park is defined as an active or passive outdoor recreation area of linear design that provides or connects recreation, park land, or openspace areas.

Yes ____ No

TRP 121 (Emolive Co-ID-CHD) MIL and TACHARCE-TIER COVER CO

(13 points) Page 12 of 29




Part II – Evaluation Criteria A. General Criteria, 4. Linear Park, page 12

Continuing on page 12, the Linear Park portion of the application requests information regarding the proposed project's purpose and design.

A linear park is defined in the <u>LWCF Administrative Rule, 62D-5</u>, <u>F.A.C.</u>, as an active or passive outdoor recreation area of linear design that provides or connects recreation, park land, or open-space areas.

If this applies to your project, and the proposed site is for linear park purposes, select "yes". This selection should be supported through the project's conceptual site plan.





Part II – Evaluation Criteria

A. General Criteria, 5. Preservation Purposed, page 13

This section addresses preservation of historic, archaeological and/or cultural sites. If the proposed project is also for preservation purposes (historical, archaeological, cultural etc.), applications should select "yes" response under this prompt. A letter from the State Historic Preservation Office (SHPO) should be included supporting this selection.

A. General Criteria, 5. Operation and Maintenance, page 13 Applicants should review their capability to develop, operate and maintain the proposed project site. Sponsors should provide a brief description of how development, programming and maintenance will be provided <u>AND</u> an agency organizational chart.

B. Development Criteria, 1. New Development, page 13 List the existing facilities and improvements on the project site. Include improvements such as baseball fields, basketball courts, trails, boat ramps, etc. If the site is currently undeveloped, state "none".

15 All	Fronta Employeen of Environmental P	
(())	READINE to AND RECREATION INITIATIVE GRA LAND AND YM FER LONGETWATION FUND STATE ASSISTANCE (LINCE) PROPECTION INTEGRATION (REPIT PARTNERSHIP CAU	READINESS AND PUTTIENTIC
No.	GRANT APPLICATION PACING	
5. PRESERVATIO	ON PURPOSES	
etc.) This Contact the	ed project is also for preservation purposes (<u>e.g.</u> histo question addresses preservation of historic, archaec Department of State at (850) 245-6333 if this applies he Department of State is required to verify a "yes" re-	logical and/or cultural sites to the proposed project. A
	(Tab as Ex	nibit "D") (7 points)
Yes	No	
6. OPERATION	AND MAINTENANCE	
developme	o develop, operate and maintain the project site. Prov nt, programming and maintenance will be provided <u>Al</u> provide both to receive points):	
		(Check ONLY one)
	The applicant has a full-time recreation or park depa facility development, grogramming and maintenance	
	(Tab as Ex	nibit "E") (8 points)
_	The applicant has demonstrated the existence of a fu facility development, programming and maintenance	ull-time ability to provide
	(Tab as Ex	hibit "E") (4 points)
B. DEVELOPME	NT CRITERIA (COMPLETE FOR ALL PROJECT API	LICATIONS)
1. NEW	DEVELOPMENT	
as b	he existing facilities/improvements on the project site aseball fields, basketball courts, trails, boat ramps, etc. developed, state none).	
	(5 pc	ints, if undeveloped)
		inta, il undeveloped/



Part II – Evaluation Criteria B. Development Criteria, page 14

The remaining portion of the Development Criteria section focuses on facilities and access to be provided through the project. All questions should receive *only one selection*. Each selection for the prompts below must mirror the information provided in the scope of work, budget information and conceptual site plan.

B2. New Facilities or Opportunities: The project provides for new or additional development of recreational facilities and opportunities.

B3. Renovation of Existing Facilities: The project provides renovation of existing recreational facilities.

B4. Support Facilities: The project provides new or renovated support facilities (i.e., parking, restrooms, utilities).

B5. Access to Water Resources: The project provides developed pedestrian access to or along water resources (i.e., trails, boardwalks, dune walkovers, etc.).

-	ERANT APPLICATION PACKAGE				
2.	NEW FACILITIES OR OPPORTUNITIES (Check only one)				
	The project provides for new or additional development of rec opportunities:	creational facilities and			
	3 or more facilities or opportunities	(15 points)			
	2 facilities or opportunities	(10 points)			
	1 facility or opportunity	(5 points)			
3.	RENOVATION OF EXISTING FACILITIES (Check only one)				
	The project provides renovation of existing recreational facilities for:				
	3 or more facilities	(13 points)			
	2 facilities	(9 points)			
	1 facility	(4 points)			
4.	SUPPORT FACILITIES				
	The project provides new or renovated support facilities (i.e. p	parking, restrooms,			
	utilities).	(15 points)			
	YesNo				
5.	ACCESS TO WATER RESOURCES				
	The project provides developed pedestrian access to or along water resources (i.e., trails, boardwalks, dune walkovers, etc.)				
	nans, boardwarks, dune warkovers, etc.)	(7 points)			
	Yes No				




Part II – Evaluation Criteria B. Development Criteria, page 15

The final segment of the Development Criteria section continues on page 15. Similar to previous prompts, *all selections must mirror the information provided in the scope of work, budget information and conceptual site plan.*

B6. Use of Water Resources: The project provides facilities for recreational use of water resources (boat ramps, swimming docks, fishing piers, etc.).

B7A. Infrastructure Assessment of Local Government Recreation and Park Department Facility Needs: List the facilities provided by the project which are identified in the priority ranked index clusters of outdoor facilities needs for renovation and/or new construction identified within the applicant's population density as set forth in the Department's study (See attached pages 20-24 for Priority Ranked Index Clusters).






Part II – Evaluation Criteria B. Development Criteria, page 16

B7B. Infrastructure Assessment of Local Government Recreation and Park Department Facility Needs

Reviewing the "Infrastructure Assessment of Local Government Recreation and Park Department Facility Needs in the State of Florida" study, similar to the previous question, B7B, determine if the proposed project, in whole or in part, addresses the highest priority of infrastructure funding needs for the applicant's population density.

This prompt should receive only one selection. An applicant's selection must mirror the information provided in the scope of work, budget information and conceptual site plan.





Part II – Evaluation Criteria C. Acquisition Criteria, page 17

The next portion of the application requests information regarding acquisition criteria. All applicants must complete this segment.

C1. Florida Natural Areas Inventory: Applicants selecting "yes" must provide a letter from the Florida Natural Areas Inventory and an official Standard Data Report supporting their selection.

C2. Water Frontage: If the project provides frontage on wetlands or water bodies such as rivers, lakes or oceans, select "yes". This selection must be supported by the conceptual site plan.

- For all projects providing water frontage, submit a <u>Federal Emergency Management</u> Agency (FEMA) Flood Map or Flood Insurance Rate Map (FIRM).
- If project frontage includes wetlands, provide a project site map using the <u>Wetlands</u> <u>Mapper</u> from the National Wetlands Inventory.
- Submit a map from the <u>Nationwide Rivers Inventory (NRI) interactive map</u> if the project affronts a cataloged river.

C3. Infrastructure Assessment of Local Government Recreation and Park Department Facility Needs: List the facilities provided by the project which are identified in the priority ranked index clusters of outdoor facilities needs for renovation and/or new construction identified within the applicant's population density as set forth in the Department's study (See attached pages 20-24 for Priority Ranked Index Clusters).



Florida Department of Environmental Protection

PEADINESS AND RECREATION INITIATIVE GRANT PROGRAM LAND AND WATER DOMERIVATION FUND STATE ASSISTINCE (LWCF) - READINESS AND ENVIRONMENTAL PROTECTION INTEGRATION (RERI) PARTINESSING CHALLENGE PROGRAM GRANT APPLICATION PACKAGE

C. ACQUISITION CRITERIA (COMPLETE FOR ALL PROJECTS)

1. FLORIDA NATURAL AREAS INVENTORY

The project provides protection of any resources in the Florida Natural Areas Inventory. List the protected resources below and provide a letter from the Florida Natural Areas Inventory (FNAI). (850) 224-8207

Yes No

If yes, attach a letter from the Florida Natural Areas Inventory (FNAI) and supporting documentation, including an official Standard Data Report.

(Tab as Exhibit "F") (13 points)

2. WATER FRONTAGE

The project provides frontage on wetlands or water bodies such as rivers, lakes or oceans.

Yes ____ No

For all projects providing water frontage, submit a <u>Federal Emergency Management Agency</u> (<u>FEMA</u>) Flood Map or Flood Insurance Rate Map (FIRM). If project frontage includes wetlands, provide a project site map using the <u>Wetlands Mapper</u> from the <u>National Wetlands Inventory</u>. Submit a map from the <u>Nationwide Rivers Inventory (NRI)</u> interactive map if the project affronts a <u>cataloged river</u>.

(Tab as Exhibit "R") (6 points)

3. INFRASTRUCTURE ASSESSMENT OF LOCAL GOVERNMENT RECREATION AND PARK DEPARTMENT FACILITY NEEDS IN THE STATE OF FLORIDA

List all the facilities which will be developed for this project. Only facilities identified in the top three priority ranked index clusters of outdoor facilities needs for new construction identified within the applicant's population density as set forth in the Department's study entitled "Infrastructure Assessment of Local Government Recreation and Park Department Facility Needs in the State of Florida", effective December 1995, will receive these points. (Priority ranked index clusters are attached as pages 19-23).

Pape 17 of Th

DRP 121 (Environ up-07-2018) (All West AT LWICE + REPT (29/52/ACT)




Part II – Evaluation Criteria C. Acquisition Criteria, 4. Needed Recreational Acreage, page 18

Continuing with the acquisition criteria segment, page 18 reviews the needed recreational acreage.

C4A. Additional Park Acreage: Describe how the project provides for identified need(s) for additional park acreage pursuant to the applicant's adopted local comprehensive plan. Provide the needed amount of acreage as listed in the local comprehensive plan and the total acreage the local government already has under its control. When providing a response to this prompt, applicants should provide excerpts from the local comprehensive plan with project relevant information highlighted. Responses should include data on current park acreage, standards and identified needs.

C4B. Distribution of Park Acreage: Describe how the project provides for needed distribution of park acreage pursuant to the applicant's adopted local comprehensive plan.



DRP-121 (Effective 08-07 -= 15) (vicemed in) by CP - REF CONSTITUTE



Part II – Evaluation Criteria C. Acquisition Criteria, 5. Capital Improvement Plan, page 19

The final segment of the fillable LWCF + REPI application requests additional information on the local Capital Improvement Plan (CIP). Documentation must be submitted to demonstrate that the proposed project has been identified, in whole or in part, within the sponsor's CIP. For this segment, an attachment a copy of the discussed materials must be included as "Attachment A". *Responses must pertain to the acquisition portion of the project.*

If the project has been identified in the CIP, sponsors must provide:

- 1. A letter from the agency's city or county manager certifying the five-year capital improvement schedule is officially adopted and date adopted.
- 2. A copy of the five-year Capital Improvement Schedule included in the applicant's adopted Local Comprehensive Plan, stating project by name, amount and year.

If the project identified as part of the plan through an adopted resolution committing the applicant to amend their CIP, sponsors must provide:

1. A copy of a fully executed resolution amending the existing schedule to include the development of the proposed project. The resolution must clearly indicate the development of the proposed project by name, year and amount, and cannot be older than 3 years.



Florida Department of Environmential Protection Seconess and RECREATION INITIATIVE CRANT PROGRAM DATE CONSERVATION RIND STATE ASSISTINCE (UMCF) INCAMESS AND ENVIRONMENTAL PROTECTION INTERNATION (ROB) PROTIECTION FACALAGE GRANT APPLICATION FACALAGE

5. CAPITAL IMPROVEMENT PLAN - (CIP FOR DEVELOPMENT)

- A. Is the proposed <u>development</u> of the property identified in the applicant's Capital Improvement Plan (CIP) or Schedule during the current or next three (3) fiscal years? Provide:
- A letter from the agency's city or county manager certifying the five-year Capital Improvement Schedule is officially adopted and date adopted. Project will not receive points if letter is not submitted and does not state the date CIP was adopted.

-AND

2) A copy of the five-year Capital Improvement Schedule included in the applicant's adopted Local Comprehensive Plan, stating project by name, <u>amount</u> and year (County or City budgets are not the same as Capital Improvement Schedules) Highlight project name, amount and year.

(Tab as Exhibit "A") (6 points)

Paue IV/II

Yes No

-OR-

B. Is the proposed <u>development</u> of the property included as part of the plan through an adopted resolution committing the applicant to amend their CIP and develop the property should it receive program funds?

Provide: A copy of a fully executed resolution amending the existing schedule to include the development of the proposed project. The resolution must clearly indicate the development of the proposed project by name, year, and amount and <u>cannot be older than 3 years</u>.

Yes	-	No		
		2	(Tab as I	Exhibit."A") (3 points)

395-721 (Effective 08-07-2015) (1 1) 11/03+ REPLOS (60022)




Outdoor Facility Needs Ranked by Priority Index: Population Density

Pages 19-24 include the Outdoor Facility Needs Ranked by Priority Index, as established through the 1995 study entitled "Infrastructure Assessment of Local Government Recreation and Park Department Facility Needs in the State of Florida".

To find the appropriate population density for your project, applicants must use the population information contained in the <u>2020 Census</u>.

This information will be used to assist with responding to questions posed on pages 15, 16 and 18.





At page 25, you have reached the end of the fillable portion of the FY2024-2025 LWCF + REPI State Application.

Next applicants will fill out the federal forms then save, print, and attach them to the application. *Attachments must be tabbed in the order outlined in the 2024-2025 LWCF* + *REPI State Application Instructions and Federal Form Requirements.*

If all required forms and attachments are not included within the application submission, the proposal will be deemed ineligible to compete for funding. These items are required by the National Park Service and the Department of Defense to proceed with federal funding consideration.

The FY2024-2025 LWCF + REPI State Application Instructions and Federal Form Requirements can be located on the Readiness and Recreation Initiative website at: <u>https://floridadep.gov/lands/land-and-recreation-grants/content/readiness-and-recreation-initiative</u>.






Contacts for Additional Information, pages 26-27

The remaining pages of the application provide useful information regarding helpful contacts, guidelines and state standards.



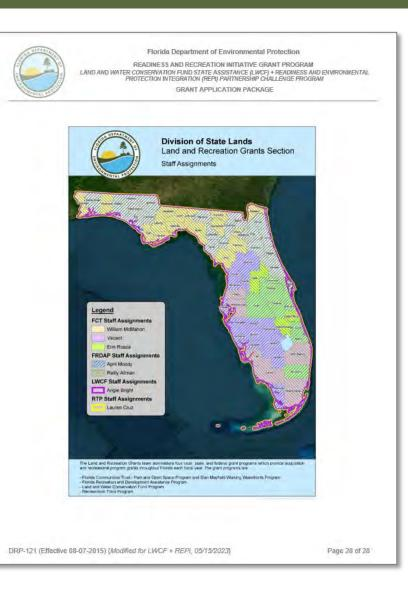




Land and Recreation Grants Section Staff Assignments, page 29

The final page of the application includes a map of all Land and Recreation Grants Section staff assignments.

For the most up-to-date contact information, visit the Land and Recreation Grants Section website at: <u>https://floridadep.gov/Grants</u>.



LWCF + REPI FY2024-2025 APPLICATION CYCLE

Supporting Documentation



FY2024-2025 LWCF + REPI GRANT APPLICATION: SUPPORTING DOCUMENTATION


FY2024-2025 LWCF + REPI State Application Instructions and Federal Form Requirements

There are forty (40)exhibits outlined in the FY2024-2025 LWCF + REPI Grant Application.

The Readiness and Recreation Initiative Application Cycle does not provide for a deficiency period.

Each eligible application shall be evaluated on the basis of the information provided in accordance with the original application, LWCF program rule and the National Park Service's <u>Notice of Funding Opportunity</u> (NOFO) P24AS00526. Applications submitted without all required State and Federal

documentation will be marked as incomplete and will not be eligible to compete for funding.





FY2024-2025 LWCF + REPI GRANT APPLICATION: SUPPORTING DOCUMENTATION

Exhibit A: Capital Improvement Schedule


Sponsors for both an acquisition or acquisition and development combination project should submit supporting documentation from their Capital Improvement Schedule (CIP) to demonstrate that the proposed project has been identified, in whole or in part. For this segment, attach a copy of the discussed materials must be included as "Attachment A".

If the project has been identified in the CIP, sponsors must provide:

- 1. A letter from the agency's city or county manager certifying the fiveyear capital improvement schedule is officially adopted and date adopted.
- 2. A copy of the five-year Capital Improvement Schedule included in the applicant's adopted Local Comprehensive Plan, stating project by name, amount and year.

If the project identified as part of the plan through an adopted resolution committing the applicant to amend their CIP, sponsors must provide:

1. A copy of a fully executed resolution amending the existing schedule to include the development of the proposed project. The resolution must clearly indicate the development of the proposed project by name, year and amount, and cannot be older than 3 years.






FY2024-2025 LWCF + REPI GRANT APPLICATION: SUPPORTING DOCUMENTATION

Exhibit B: Statewide Comprehensive Outdoor Recreation Plan (SCORP)

Applicants must explain how the proposed project would address one or more of the issues, recommendations or goals identified in the State Comprehensive Outdoor Recreation Plan. Use the OUTDOOR RECREATION IN FLORIDA – Current SCORP (Chapter 5). Provide quotations or other appropriate references with explanations to justify the correlation.





FY2024-2025 LWCF + REPI GRANT APPLICATION: SUPPORTING DOCUMENTATION

Exhibit C: Public Participation

To receive points for the Public Participation segment of the application, any meetings, presentations, or surveys *must be held in the current year or within the previous 3 years of application*. Each of the three meetings must be held separately to receive each set of points. Meetings also must be held prior to the application submittal.

C-1. Sole-purpose Meeting: Demonstrate that a pre-advertised public meeting was held <u>solely</u> for the purpose of discussing the proposed project.

• Attach a copy of the ad and proof of publication for the advertisement. Advertisement needs to state where and when advertised.

C-2. Regularly Scheduled Meeting: Demonstrate that the project was discussed at a regularly scheduled meeting of the applicant's advisory board responsible for park, recreation and leisure service activities. City or County Commissions are not considered advisory boards. The board must be an appointed group of citizens, such as a parks and recreation advisory board, who would normally review projects similar to the proposed grant application. Planning and Zoning or similar boards may be used if a parks and recreation advisory board does not exist.

• Provide a copy of the minutes of the advisory board meeting(s) where this project was discussed.

C-3. Public Input: Demonstrate that public input on the proposed project was obtained through presentations to community organizations, neighborhood associations and/or a written opinion survey.

• Provide documentation (dated minutes from the meeting where the project was discussed, or a thank-you letter from an organization, association, etc.) showing that presentations regarding this project were made to community organizations or groups OR provide a copy of the survey, who was surveyed, AND a summary of the results.





FY2024-2025 LWCF + REPI GRANT APPLICATION: SUPPORTING DOCUMENTATION

Exhibit D: State Historic Preservation Officer (SHPO) Letter

Exhibit D addresses preservation of historic, archaeological and/or cultural sites. If the proposed project is also for preservation purposes (historical, archaeological, cultural etc.), a letter from the State Historic Preservation Office (SHPO) should be included supporting this selection.

Florida Master Site File reports are not sufficient documentation to receive points for this segment.





FY2024-2025 LWCF + REPI GRANT APPLICATION: SUPPORTING DOCUMENTATION

Exhibit E: Operation and Maintenance Documentation

For Exhibit E, project sponsors should provide a brief description of how development, programming and maintenance will be provided <u>AND</u> an agency organizational chart.



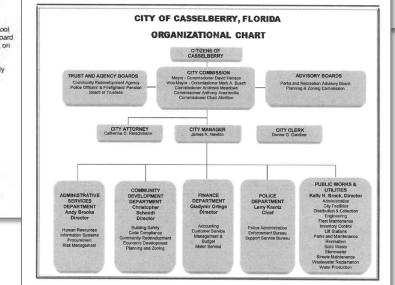
Exhibit E Organization Chart/Maintenance Seminole County

ON AND MAINTENANCE

County has a dedicated maintenance staff which is responsible for the upkeep r care of Spring Hammock Preserve. The park is on a regular maintenance or landscaping, building and equipment. Repairs are made as needed.

enance staff already provides and will continue to provide regular service to mmock Park, maintaining the new paths, boardwalks, pier, grounds and other

al programming for the County is provided by Leisure Services Staff. ing at the Environmental Center on site is provided by the Seminole County






FY2024-2025 LWCF + REPI GRANT APPLICATION: SUPPORTING DOCUMENTATION

Exhibit F: Florida Natural Areas Inventory (FNAI) Documentation

Applicants must provide a letter from the Florida Natural Areas Inventory and an official Standard Data Report supporting their selection.

Project sponsors may request a Standard Data Report from the FNAI through the instructions on their website:

https://www.fnai.org/publications/data-requests.





FY2024-2025 LWCF + REPI GRANT APPLICATION: SUPPORTING DOCUMENTATION

Exhibit G: Local Comprehensive Plan Excerpt

Applicants should describe how the project provides for identified need(s) for additional park acreage pursuant to the applicant's adopted local comprehensive plan. Provide the needed amount of acreage as listed in the local comprehensive plan and the total acreage the local government already has under its control. When providing a response to this prompt, applicants should provide *excerpts* from the local comprehensive plan with project relevant *information highlighted*. Responses should include data on current park acreage, standards and identified needs.

Additionally, project sponsors should describe how the project provides for needed distribution of park acreage pursuant to the applicant's adopted local comprehensive plan.

	Note: the LOS standard may increase up to 120% of FISH capacity if the District Facilities Work Plan provides appropriate capital projects, or other strategies, to reduce the LOS back to 100% of permanent FISH capacity within one 3-year cycle.
Recreation*	
	Parks - Acres/Persons
	Pocket Parks/Tor Lors 0.5 ac/1,000
	Neighborhood Parks 1-2 ac/1,000
	Community Parks 5-8 ac/1,000
	City Parks 5-10 ac/1,000
Facilities*	Quantity/Persons
	Bascball 1/5,000
	Mulu-use Fields 1/10,000
	Softball 1/5,000
	Swimming Pools /200000
	Tennis Courts 1/2,000
	Volleyball, Sand or Grass 1/5,000
	Soccer 1/10,000
	Badminton 1/5,000
	Handball 1/20,000
	Field Hockey 1/20,000
	Golf Driving Range 1/50,000
	Trails 1 per region
	Archery Range 1/50,000
	Combo Skeet & Trap Field 1/50,000
	Golf - 9 Holes 1/25,000
	Golf - 18 Holes 1/50,000
nal Recreation Park Associ	ation Level of Service Standards
aluste Level of Service sta Appraisal Report process	ndards and progress in improving service deficiencies as pure of the

Objective 8.6 Debt Management

The City will adopt policies and procedures which address the management and utilization of debt for the purposes of capital project financing in a discerning and efficient manner.

Policy 8.6.1

*Source: National H

Policy 8.5.1 The City will evaluate Evaluation and App

Public facilities financed by the City (potable water, wastewater/sanitary sewer) will have their debt repaid by user fees and charges for services for current revenues (reserves, surpluses or current

City of LaBelle Comprehensive Plan Updated January 2019 (Through Ord. 2019-21)



FY2024-2025 LWCF + REPI GRANT APPLICATION: SUPPORTING DOCUMENTATION

Exhibit H: Conceptual Site Plan

Submit a **conceptual site plan** displaying the areas to be acquired and facilities to be developed as proposed in the scope of the application. The site plan must correlate with the project area identified in the project boundary map and cost estimate. The site plan must **CLEARLY DELINEATE** between facilities/opportunities currently existing, facilities proposed for funding in this application and facilities planned for future development.

Color code your site plan to indicate facilities that are existing, proposed for funding and planned for future development (not in this project).



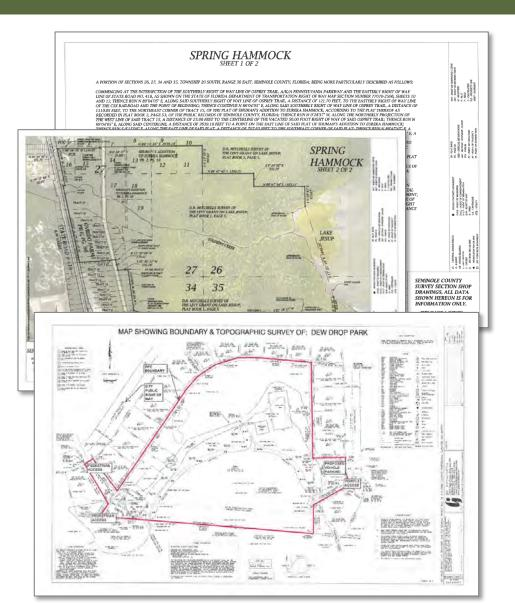


FY2024-2025 LWCF + REPI GRANT APPLICATION: SUPPORTING DOCUMENTATION

Exhibit I: Boundary Map

Submit a Section 6f Boundary, colored boundary map of the project area. The map must provide a <u>legal description</u> and sketch of the project area boundaries, north directional arrow, display known easements, and be legally sufficient to identify the project area. Also, be sure to identify and outparcel onsite buildings (i.e., gymnasiums, meeting rooms, recreation centers, visitor centers, multi-purpose spaces, park office space, interpretive centers, maintenance buildings, etc.). The map must also depict where and how the public will access the site, parking, etc.

Plat maps may be accepted if the above criteria are identified. See website <u>https://floridadep.gov/lands/land-and-recreation-grants/content/land-and-water-conservation-fund-program</u> for Boundary Map requirements. Use either an 8 $\frac{1}{2}$ x 11 or 11x17 map. Map may be no larger than <u>11x17</u>.





FY2024-2025 LWCF + REPI GRANT APPLICATION: SUPPORTING DOCUMENTATION

Exhibit J: Color Photos of the Project Site

Submit color, on-site photographs sufficient to depict the physical characteristics of the project area.

Aerial photographs are beneficial, but not required.

Mark an approximate boundary of the project site and note major roads and/or landmarks on the aerial photo.








FY2024-2025 LWCF + REPI GRANT APPLICATION: SUPPORTING DOCUMENTATION

Exhibit K: Location Map and Directions

Submit a detailed street, road or highway map precisely locating the project site.

Also, provide clear and concise written driving instructions from the nearest federal or state highway.

NOTE: Confirm that street names listed in the written directions are the same as those posted on street signs in the area.





FY2024-2025 LWCF + REPI GRANT APPLICATION: SUPPORTING DOCUMENTATION

Exhibit L: No Documentation Required





FY2024-2025 LWCF + REPI GRANT APPLICATION: SUPPORTING DOCUMENTATION

Exhibit M1: Project Overview

Provide a project narrative which includes the sponsor name, project title, and all additional information as outlined. The Project Overview must be limited to 2 pages.

See page 10 of <u>National Park Service's Notification of</u> <u>Funding Opportunity, P24AS00526</u> for all information required in the Project Narrative.

Reference the application's military installation and compatible uses, as identified Fla. Stat. § 163.3175.

Project Overview (2-page limit): Provide the following information:

- 1. Project Sponsor Name
- 2. Name of Proposed or Existing Park/Property
- 3. Project Title
- 4. Project Type: Acquisition or Combination
- 5. Statement that project Creates a New Park, Expands an Existing Park, or Neither
- 6. Name(s) of Property Title Holder or Seller/Purchaser
- 7. Project Property Address/Location
- Identify the military installation(s) and/or military airspace in the vicinity of or ecologically related to the project
- Statement that the project will create public outdoor recreational opportunities that will benefit the public and military communities
- Brief statement explaining project specific work, and a second statement explaining overall project (if larger than proposed work). (250-word max.)



FY2024-2025 LWCF + REPI GRANT APPLICATION: SUPPORTING DOCUMENTATION

Exhibit M1-A: Detail Narrative

Provide a detail narrative that describes and quantifies the property and resources, with specific criteria for both acquisition and combination projects. The Detail Narrative must be limited to 2 pages.

See pages 10 and 11 of <u>National Park Service's</u> <u>Notification of Funding Opportunity, P24AS00526</u> for all information required in the Project Narrative.

Reference the application's military installation and compatible uses, as identified Fla. Stat. § 163.3175.

Detail Narrative (2-page limit): Provide the following information:

All Projects:

- Describe and quantify the types of resources and features of or on the property (e.g., 50 acres of forested area, 2,000 feet of waterfront, scenic views, unique or special features, recreation amenities, historic/cultural resources).
- Describe the current uses (if any) or disposition of the property to be acquired or developed, if uses will need to be discontinued, or the site rehabilitated. If there are any existing non-outdoor recreation or other non-public uses that are intended to continue on the property on an interim or permanent basis and/or proposed in the future, these should be explained.
- Describe constraints of the property (e.g., existing development; hazardous materials/contamination history; and restrictions such as institutional controls, easements, rights-of-way, reversionary interests, above ground/underground utilities; etc.).



10

water quality by controlling runoff and erosion, protection of habitat, advancing climate resilience, etc.

- Describe how the project has been coordinated with the appropriate military installation(s)/military service and/or REPI office to ensure long-term compatibility with the military mission. Acquisition Only:
- Provide a description of the property (including the current ownership) and an explanation of the need for its acquisition.
- State whether the acquisition would create a new public park/recreation area or if it
 will expand an existing site, and if so, by how much.
- Describe the plans for developing the property for recreation purposes after acquisition and the timeframe for the start and completion of development and when it will be open for public use.
- Describe the status of the acquisition, including negotiations with the landowner and development of due diligence materials such as title work and appraisal. Combination Projects:

Provide information requested for "Acquisition Only" plus:

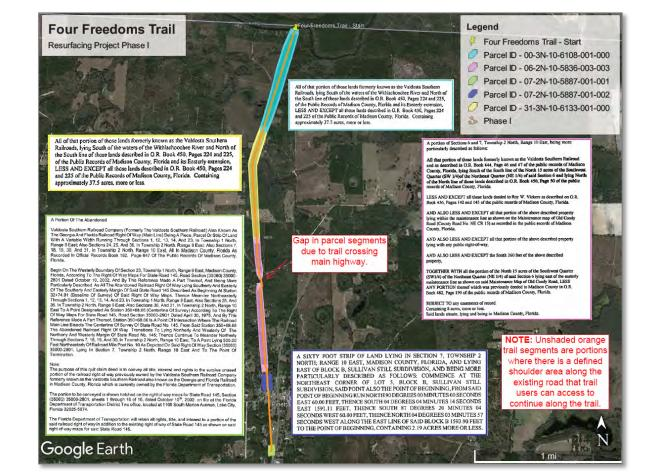
 Describe the planned physical improvements and/or facilities, and the reason(s) such development is needed. Explain whether the work involves new development or rehabilitation or replacement of existing recreation facilities.



FY2024-2025 LWCF + REPI GRANT APPLICATION: SUPPORTING DOCUMENTATION

Exhibit M2: Parcel Acquisition

If the proposed project consists of acquiring multiple parcels, identify the specific order in which the parcels will be acquired. In the event that all parcels cannot be acquired, applicants must demonstrate that the purpose of the project can still be achieved. Also submit the estimated value of the property being acquired.





FY2024-2025 LWCF + REPI GRANT APPLICATION: SUPPORTING DOCUMENTATION

Exhibit N1-N20: Required Federal Forms and Attachments

There are twenty (20) attachments for Exhibit N. The chart on this slide provides a checklist for all federal forms and attachments required.

FY2024-2025 LWCF + REPI State Application Instructions and Federal Form Requirements, available on the Readiness and Recreation Initiative website, provides additional details on the requested information and links to the official forms.

	Attachment N: Required Federal Forms and Attachments
N1	Permits
N2	Federal Environmental Compliance Reviews & Reports
N3	Application & Review (A&R) Form
N4	NEPA Documentation Environmental Reviews and/or Assessments
N5	Financial Assurance Narrative/Proof of Match
N6	SF Project Abstract Summary (Project Narrative)
N7	Budget Narrative/Cost Estimates (SF-424)
N8	Parcel Map for Acquisition Parcels
N9	Buyer-Seller Agreement
N10	Acquisition Schedule
	Uniform Appraisal Standards for Federal Land Acquisitions (UASFLA) "Yellow
N11	Book Standard" Appraisals
N12	Waiver of Retroactivity
N13	Real Property Status Report (SF-429)
N14	Project Timeline
N15	Letter(s) of Support Documenting Secured Contributions of Matching Share
N16	Conflict of Interest Disclosure
N17	Uniform Audit Reporting Statement
N18	Certification Regarding Lobbying
N19	Disclosure of Lobbying Activities
N20	Overlap or Duplication of Effort Statement




FY2024-2025 LWCF + REPI GRANT APPLICATION: SUPPORTING DOCUMENTATION

Exhibit O: Readiness and Recreation Initiative Application Review Criteria

Review the prompts below, as provided in the <u>Notice of</u> <u>Funding Opportunity (NOFO) P24AS00526</u>. Provide a thorough response, addressing each of the bulleted subjects.

- **Criterion 1** Improving Access to and Benefits of Public Outdoor Recreation Opportunities
- . **Criterion 2** Promotion of Compatible Military Goals
- . Criterion 3 Partnering and Leveraging Resources
- Criterion 4 Project Alignment with SCORP and Other Applicable Plans
- Criterion 5 Project Feasibility and Likelihood of Success





FY2024-2025 LWCF + REPI GRANT APPLICATION: SUPPORTING DOCUMENTATION

Exhibit P: Proof of Sam.gov Registration

Provide proof of registration in Sam.gov.

For instructions on completing this process, visit: <u>https://sam.gov/content/entity-registration</u>.

	SAM.GOV	10	Official U.S. Government Website 100% Free
	The Official U.S. Gover Contract Opportunities (was fbo.gov) Contract Data (Reports ONLY from fpds.gov) Wage Determinations (was wdol.gov) Federal Hierarchy Departments and Subtiers	rnment System for: Assistance Listings (was cfda gov) Entity Information Entities, Disaster Response Registry, Exclusions, and Responsibility/ Qualification (was fapiis.gov) NEW Entity Reporting SCR and Bio-Preferred Reporting	Register Your Entity or Get a Unique Entity ID Register your entity or get a Unique Entity ID to get started doing business with the federal government. Get Started Renew Entity
	Already know what you w Select Domain • e.g	want to find? 5, 1606N020Q02 Q	
Annour		g, 1606N020Q02.Q	e Questions about SAM.gov?
Entity Va Entity val your orig documen	Select Domain • e.g	g, 1606N020Q02 May 16 er we can make a match from need to request additional editately, but in some cases	Get a Unique Entity (D Unique
Entity Va Entity vali your orig documen additiona Changes Beginning registrati registrati	Select Domain • e.g	E, 1606N020Q02 May16 Er we can make a match from need to request additional ediately, but in some cases w is required. The average Page in SAM.gov (2) May 10 ay you select your purpose of ation or update an existing petermine how you want to	Get a Unique Entity ID



FY2024-2025 LWCF + REPI GRANT APPLICATION: SUPPORTING DOCUMENTATION

Exhibit Q: REPI Partnership Agreement

For project sponsors with an active REPI Partnership Agreement, provide a copy of the Agreement with *the tasks and goals to be achieved through this project highlighted*.

For project sponsors who have partnered with a nonprofit organization in an active REPI Partnership Agreement, provide a copy of the executed agreement between the project sponsor and the nonprofit organization, as well as a copy of the nonprofit organization's REPI Partnership Agreement with the tasks and goals to be achieved through this project highlighted.





FY2024-2025 LWCF + REPI GRANT APPLICATION: SUPPORTING DOCUMENTATION

Exhibit R: Water Frontage Map(s)

For all projects providing water frontage, submit a Federal Emergency Management Agency (FEMA) Flood Map or Flood Insurance Rate Map (FIRM).

If project frontage includes wetlands, provide a project site map using the <u>Wetlands</u> <u>Mapper</u> from the <u>National Wetlands</u> <u>Inventory</u>.

Submit a map and/or consultation documentation from the <u>Nationwide Rivers</u> <u>Inventory (NRI)</u> or <u>National Wild and Scenic</u> <u>River</u> if the project affronts a <u>cataloged river</u>.





-

QUESTIONS?



THANK YOU

Division of State Lands Land and Recreation Grants Section Florida Department of Environmental Protection

> **Contact Information** Phone: 850-245-2555

Linda Reeves: 850-245-2702, Linda.Reeves@floridaDEP.gov Lauren Cruz: 850-245-2681, Lauren.Cruz@floridaDEP.gov