

Over time, frequency on this line decreased and the tracks were decommissioned by the Florida East Coast Railway in 2002. Since its abandonment, the corridor has remained vacant and underutilized.





WHAT IS THE LUDLAM TRAIL?

The Ludlam Trail will transform an abandoned rail line into a vibrant, pedestrian friendly signature urban park and public space, complemented by trail-oriented development aimed at activating the corridor at strategic locations along the trail.





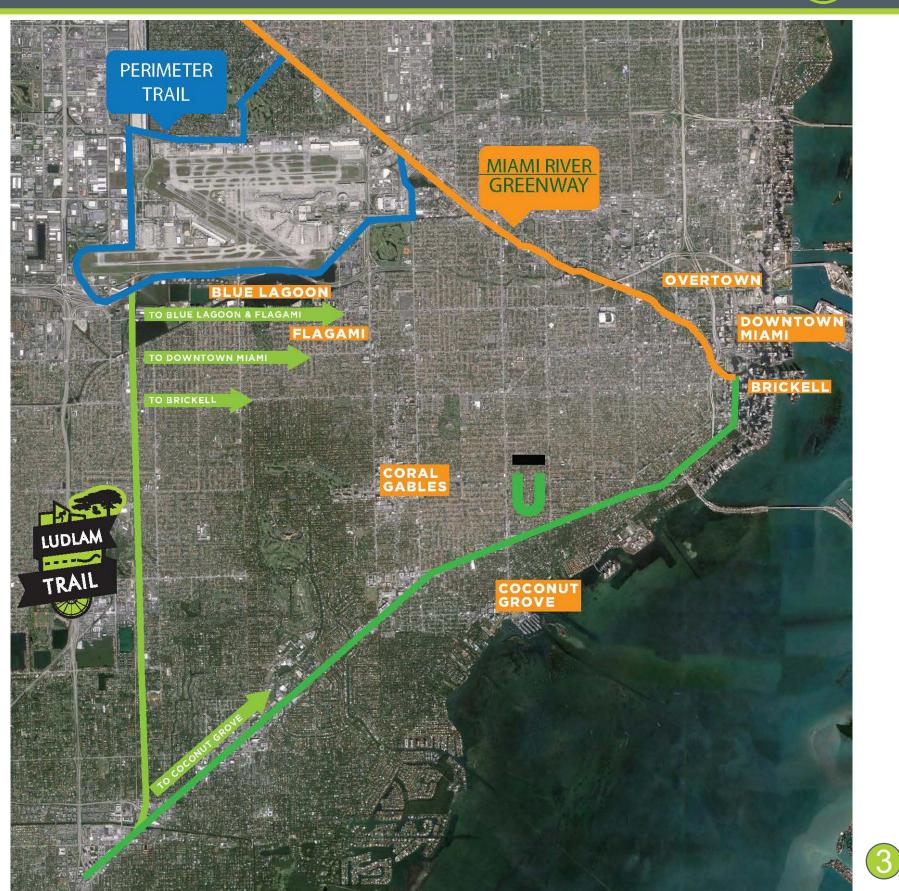
A CRITICAL LINK FOR THE CITY OF MIAMI

The Ludlam Trail is a critical link in a future network of more than 30 miles of parks and off-road trails called the Miami Loop.

The Miami Loop will connect communities in ways that have never existed in Miami-Dade County to provide access to recreation and alternative transit.

The Ludlam Trail will provide connectivity to:

- **Brickell and Downtown Miami**
- **Coconut Grove**
- Overtown
- Flagami
- **Blue Lagoon**







BENEFITS WITHIN A 1/2 MILE OF THE LUDLAM TRA













BENEFITS BEYOND 1/2 MILE

QUALITY OF LIFE ENHANCEMENT

- As evidenced by other trails around the country, The Ludlam Trail will have a catalytic effect, spurring development of new properties and redevelopment of existing properties
- **Crime rates are lower** in communities that contain a trail network than the overall crime rate for the region in which they are located
- Residents of cities with trail networks have increased access to physical activities improving health and wellness throughout the community

COMMUNITY & CIVIC ENGAGEMENT

and a more a star and the for the star and the star in the star of the star and t

• Through community outreach and event programming, The Ludlam Trail will create a public space for the exchange of ideas, information, and creativity and will empower citizens to improve their neighborhood

ALTERNATIVE TRANSPORTATION

- **OPTIONS** of Ludlam Trail
 - Station

GROWING MIAMI'S BRAND

draw new businesses



• A total reduction of approximately 860,700 vehicle trips from enhanced mobility and connectivity may be realized from the development

• The Trail intersects with over 15 bus routes and terminates at the **Dadeland North Metrorail**

• As generators of civic, social and economic benefits, signature linear parks like the Ludlam Trail can help Miami retain talented individuals as well as

ECONOMIC BENEFITS

PROPERTY TAX BENEFITS

- The Ludlam Trail will create \$923M in incremental assessed value for property owners over 20 years
- The resulting increase in assessed property values will generate an additional \$153M in incremental property taxes over 20 years

JOB GROWTH BENEFITS

- The Ludlam Trail will directly create 98 to 196 full-time equivalent construction jobs and 81 to 162 indirect or induced **jobs** during build-out.
- On an annual, on-going basis the trail will create 7 to 11 full-time permanent jobs for park maintenance, operations, and management.

www.comban.comban.comban.comban.com

RETAIL, SALES TAX & TOURISM BENEFITS

- \$4.4M
- tax increase of \$72M to \$113M
- spending



• As a result of increased connectivity and alternative transportation options, as well as new destinations along the trail, within the first 5 years, annual spending increases of \$33MM to \$63MM will result in additional annual sales taxes of \$2.3M -

• Over 20 years, cumulative retail spending would be \$1.0B to \$1.6B, resulting in a cumulative sales

Cities with trail networks can draw from a worldwide community of competitive and leisure cyclists stimulating tourism and recreation related



UNITING A CITY THROUGH EVENT PROGRAMMING



The Ludlam Trail event series will activate and celebrate the trail, with the goal of bringing residents and community members together to unify communities, promote health and wellness, and strengthen the social and civic fabric of the City





LUDLAM TRAIL EVENT CALENDAR 2016

JUNE	 Screen on the Green Ludlam Fit Food Truck Rally 	 Screen on the Green Walk to School (Signature Event) Ludlam Fit (Baptist Health) Health-o-Ween (Baptist Health)
JULY	 2 Screen on the Green 9 Ludlam Fit 16 Havana Nights (Signature Event) 	 Screen on the Green Ludlam Fit (Baptist Health) Food Truck Rally
AUG	 6 Screen on the Green (Frozen) 13 Ludlam Fit (Yoga) 27 Food Truck Rally 	 Screen on the Green Ludlam Fit (Baptist Health) Ludlam Lights (Signature Event)
SEPT	 3 Screen on the Green 10 Ludlam Fit (Boot camp) 24 Que Pasa, USA? (Signature Event) 	





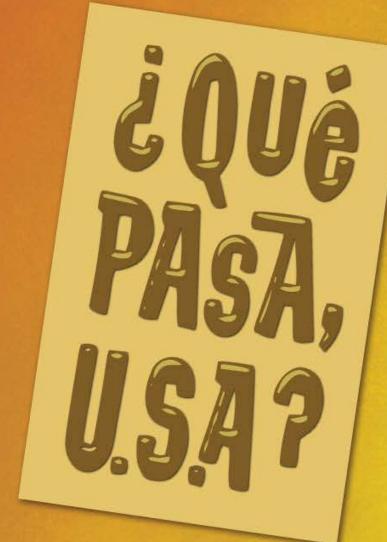
HAVANA NIGHTS VIDEO





9


QUE PASA USA EVENT



come and watch your favorite episodes under the stars!





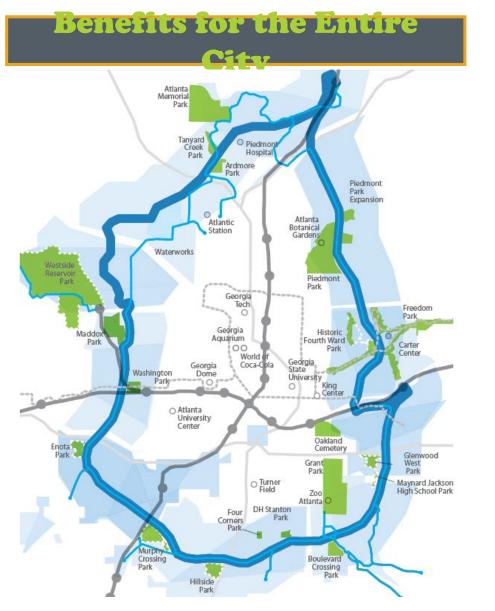


Saturbay. September 24

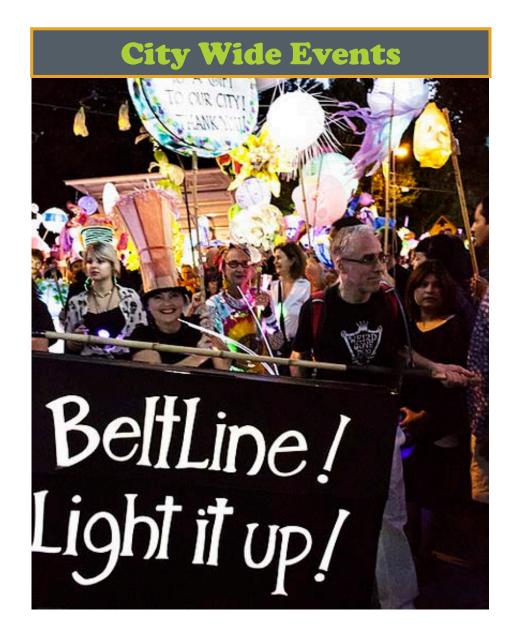
10

CASE STUDIES – THE ATLANTA BELTLINE

The Atlanta BeltLine is a driving force in the urbanization of Atlanta, transforming the City into a walkable, connected network of neighborhoods



Planned for 22 miles of trail, the Atlanta BeltLine will connect 45 neighborhoods & have an economic development impact of \$10-20B



The 2016 Atlanta BeltLine Lantern Parade drew more than 75,000 people to the Eastside Trail to parade with bright, glowing lanterns!



Art on the Atlanta BeltLine invites residents and visitors to explore public art installations in a 22-mile loop around the City's core.







THE ATLANTA BELTLINE - CREATING THE VISION

BEFORE







AFTER



THE ATLANTA BELTLINE - CREATING THE VISION












AFTER

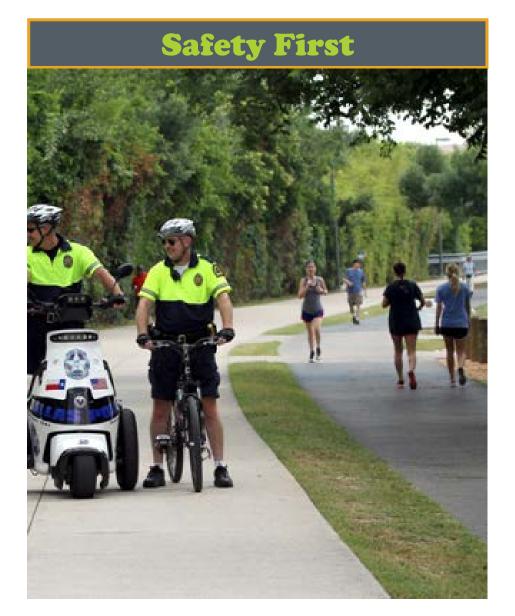


CASE STUDIES – THE KATY TRAIL, DALLAS


Privately funded and supported by the community, the historic Katy Trail is built on an old railroad line and has quickly become an iconic destination for the people of Dallas



With the Katy Trail generating a recurring source of users, businesses like the Katy Trail Ice House, that open up directly to the trail have become a favorite hangout for locals and visitors alike



Due to community reinvestment spurred by the development of trails like the Katy Trail, crime rates are typically lower and residents enjoy a higher quality of life



residents





The annual Michelob Ultra 5K on the Katy Trail helps generate over \$400k for park maintenance and operations and promotes health and wellness for Dallas



IMPLEMENTING THE VISION FOR LUDLAM TRAIL

The Ludlam Trail will **transform an abandoned rail line into a vibrant, pedestrian friendly signature urban park and public space,** that will connect 6 parks, 5 schools, alleviate traffic congestion and be a catalyst for the unification of neighborhoods and community reinvestment

BEFORE







AFTER







GET INVOLVED! Help us see this project come to life!

LEARN MORE AT ludlamtrail.org



@ludlam_trail #LudlamTrail

