

# FLORIDA DEPARTMENT OF Environmental Protection

Marjory Stoneman Douglas Building 3900 Commonwealth Boulevard Tallahassee, Florida 32399-3000 Rick Scott Governor Carles Lopez-Cantera Lt. Governor Noah Valenstein Secretary

October 19, 2018

Mr. Steven Cutshaw Division of Recreation and Parks Department of Environmental Protection 3900 Commonwealth Boulevard, MS 525 Tallahassee, Florida 32399-3000

RE: Manatee Springs State Park - Lease No. 3634

Dear Mr. Cutshaw:

On October 19, 2018, the Acquisition and Restoration Council (ARC) recommended approval of the Manatee Springs State Park management plan. Therefore, Division of State Lands, Office of Environmental Services, acting as agent for the Board of Trustees of the Internal Improvement Trust Fund, hereby approves the Manatee Springs State Park management plan. The next management plan update is due October 19, 2028.

Pursuant to s. 253.034(5)(a), F.S., each management plan is required to "describe both short-term and long-term management goals, and include measurable objectives to achieve those goals. Short-term goals shall be achievable within a 2-year planning period, and long-term goals shall be achievable within a 10-year planning period." Upon completion of short-term goals, please submit a signed letter identifying categories, goals, and results with attached methodology to the Division of State Lands, Office of Environmental Services.

Pursuant to s. 259.032(8)(g), F.S., by July 1 of each year, each governmental agency and each private entity designated to manage lands shall report to the Secretary of Environmental Protection, via the Division of State Lands, on the progress of funding, staffing, and resource management of every project for which the agency or entity is responsible.

Pursuant to s. 259.036(2), F.S., management areas that exceed 1,000 acres in size, shall be scheduled for a land management review at least every 5 years.

Pursuant to s. 259.032, F.S., and Chapter 18-2.021, F.A.C., management plans for areas less than 160 acres may be handled in accordance with the negative response process. This process requires small management plans and management plan amendments be submitted to the Division of State Lands for review, and the Acquisition and Restoration Council (ARC) for public notification. The Division of State Lands will approve these

plans or plan amendments submitted for review through delegated authority unless three or more ARC members request the division place the item on a future council meeting agenda for review. To create better efficiency, improve customer service, and assist members of the ARC, the Division of State Lands will notice negative response items on Thursdays except for weeks that have State or Federal holidays that fall on Thursday or Friday. The Division of State Lands will contact you on the appropriate Friday to inform you if the item is approved via delegated authority or if it will be placed on a future ARC agenda by request of the ARC members.

Approval of this land management plan does not waive the authority or jurisdiction of any governmental entity that may have an interest in this project. Implementation of any upland activities proposed by this management plan may require a permit or other authorization from federal and state agencies having regulatory jurisdiction over those particular activities. Pursuant to the conditions of your lease, please forward copies of all permits to this office upon issuance.

Sincerely,

Raymond V. Spaniding

Chief, Office of Environmental Services

Division of State Lands

Department of Environmental Protection

## **Approved**Unit Management Plan

### STATE OF FLORIDA DEPARTMENT OF ENVIRONMENTAL PROTECTION

Division of Recreation and Parks
October 2018



**Lead Agency:** Department of Environmental Protection

Division of Recreation and Parks

**Common Name of Property:**Manatee Springs State Park

**Location:** Levy County

Acreage: 2,454.48 Acres

#### Acreage Breakdown:

Natural Communities	Acres	
Aquatic Cave	0.03	
Alluvial Forest	230.64	
Basin Swamp	43.63	
Blackwater Stream	16.47	
Bottomland Forest	46.26	
Clearing	1.30	
Depression Marsh	29.91	
Developed	36.00	
Floodplain Swamp	521.49	
Limestone Outcrop	0.004	
Mesic Hammock	363.63	
Restoration Natural Community	1.04	
Sandhill	61.11	
Scrubby Flatwoods	227.19	
Sinkhole	0.51	
Sinkhole Lake	1.82	
Spring-run Stream	3.17	
Successional Hardwood Forest	133.76	
Swamp Lake	13.09	
Upland Hardwood Forest	61.00	
Upland Mixed Woodland	561.57	
Upland Pine	1.23	
Xeric Hammock	100.83	

Lease/Management Agreement Number: 3634

Designated Land Use: Single Use

**Acquisition Program:** Multiple acquisitions beginning in 1949 through line-item appropriation (first spring acquisition managed by Florida Park Service), followed by Land Acquisition Trust Fund (LATF) and Preservation 2000/A&I acquisitions.

#### **Management Responsibilities**

**Agency:** Department of Environmental Protection, Division of Recreation and Parks

Responsibility: Public outdoor recreation, conservation, and other park-related uses

**Designated Single Use:** Public outdoor recreation and conservation

**Sublease:** Anderson Landing for management by Levy County as a park and boat ramp for access to the Suwannee River

#### **Encumbrances:**

- Well monitoring license agreement with Suwannee River Water Management District for assessment of water quality and quantity
- Levy County road right-of-way easement

#### **Unique Features**

**Overview:** Manatee Springs State Park protects one of the largest first magnitude springs in the lower Suwannee River Basin that is the end point of 4.5 miles of mapped aquatic caves that exit to a 1,200-foot spring run stream. It offers remarkable resource-based outdoor recreation opportunities, including swimming, snorkeling, scuba diving, paddling, hiking and camping.

The park was acquired for the purpose of protecting and developing Manatee Spring and the surrounding area as an exceptional public outdoor resource-based recreation opportunity for Florida residents and visitors, protecting the spring and its recreational and ecological values.

**Natural Resources:** The park protects, interprets, and provides access to numerous prominent karst features as well as an extensive mosaic of floodplain swamp, alluvial forest and upland mixed woodland that play important roles in the watershed and floodplain of the greater Suwannee River ecosystem. The park's 19 distinct natural communities provide habitat for seven imperiled plant species, including the giant and threebirds orchids, as well as 24 imperiled animal species, including the West Indian manatee, Florida black bear, and gopher tortoise.

**Archaeological/Historic Resources:** The park preserves and interprets a range of archaeological sites belonging to three broad eras, including the pre-Columbian, early European contact, and European frontier periods. William Bartram's memoirs recount his visit to Manatee Springs in 1774.

#### Management Goals, Objectives and Actions

Measurable objectives and actions have been identified for each of DRP's management goals for Bald Point State Park. Please refer to the Implementation Schedule and Cost Estimates in the Implementation Component of this plan for a consolidated spreadsheet of the recommended actions, measures of progress, target year for completion and estimated costs to fulfill management goals and objectives of this park.

While, DRP utilizes the ten-year management plan to serve as the basic statement of policy and future direction for each park, a number of annual work plans provide more specific guidance for DRP staff to accomplish many of the resource management goals and objectives of the park. Where such detailed planning is appropriate to the character and scale of the park's natural resources, annual work plans are developed for prescribed fire management, exotic plant management and imperiled species management. Annual or longer- term work plans are developed for natural community restoration and hydrological restoration.

Work plans provide DRP with crucial flexibility in its efforts to generate and implement adaptive resource management practices in the state park system. Work plans are reviewed and updated annually. Through this process, DRP's resource management strategies are systematically evaluated to determine their effectiveness. The process and the information collected is used to refine techniques, methodologies and strategies, and ensures that each park's prescribed management actions are monitored and reported as required by Sections 253.034 and 259.037, Florida Statutes.

Goals, objectives and actions identified in this management plan will serve as the basis for developing annual work plans for the park. The ten-year management plan is based on conditions that exist at the time the plan is developed, and the annual work provide the flexibility needed to adapt to future conditions as they change during the ten-year management planning cycle. As the park's annual work plans are implemented through the ten-year cycle, it may become necessary to adjust the management plan's priority schedules and cost estimates to reflect these changing conditions.

#### **Natural Resource Management**

#### **Hydrological Management**

Goal: Protect water quality and quantity in the park, restore hydrology to the extent feasible, and maintain the restored condition.

- Objective: Conduct an assessment of the park's hydrological restoration needs.
- Objective: Restore natural hydrological conditions and functions to approximately 3.17 acres of spring-run stream, 33,000 feet of aquatic cave passages, and 7 acres of floodplain swamp, alluvial forest, and basin swamp natural communities.
- Objective: Monitor impacts of visitor use on the aquatic cave system.

#### **Natural Communities Management**

Goal: Restore and maintain the natural communities/habitats of the park.

- Objective: Within 10 years, have 1,107 acres of the park maintained within the optimum fire return interval.
- Objective: Conduct habitat/natural community restoration activities on 68 acres of upland mixed woodland, upland pine, and sandhill natural communities.
- Objective: Conduct natural community/habitat improvement activities on 250 acres of upland mixed woodland and upland pine, 55 acres of sandhill, 107 acres of scrubby flatwoods, 18 acres of depression marsh, and 30 acres of xeric hammock.

#### **Imperiled Species Management**

Goal: Maintain, improve or restore imperiled species populations and habitats in the park.

- Objective: Update baseline imperiled species occurrence inventory lists for plants and animals.
- Objective: Monitor and document 8 selected imperiled animal species in the park.
- Objective: Monitor and document 2 selected imperiled plant species in the park.

#### Exotic Species Management

Goal: Remove exotic and invasive plants and animals from the park and conduct needed maintenance control.

- Objective: Annually treat 1.5 acres of exotic plant species in the park.
- Objective: Prevent the introduction and spread of invasive exotic plants into the park.
- Objective: Implement control measures on 2 nuisance and exotic animal species in the park.

#### **Cultural Resource Management**

#### **Cultural Resource Management**

Goal: Protect, preserve and maintain the cultural resources of the park.

- Objective: Assess and evaluate 23 of 23 recorded cultural resources in the park.
- Objective: Compile reliable documentation for all recorded historic and archaeological resources.
- Objective: Bring 23 of 23 recorded cultural resources into good condition.

**Acquisition Needs/Acreage:** Approximately 3,750 acres southeast of the park are recommended for addition to the park to enhance management and resource conservation. A known conduit of the spring system extends between the headspring in the park and the recommended lands. These lands also contain wetlands that are hydrologically linked to the spring and Suwannee River. Agricultural fields adjacent to the park's northeast boundary and extending to the Suwannee River are also recommended for inclusion within the park's optimum boundary. The cleared landscape of this agricultural area has high potential for longleaf pine restoration and would provide water quality protection for a large portion of the Manatee Springs recharge area. Acquisition of this area would additionally connect Manatee Springs State Park to the south boundary of the FWC Andrews Wildlife Management Area. A 74-acre tract on the north side of the agricultural fields, surrounded largely by Andrews WMA may also be of management interest to the park if not preferred for management by the FWC. Approximately 295 acres of miscellaneous undeveloped private land are located east of the park and would provide additional buffering, upland resource management opportunities, and springshed protection.

Incorporating submerged resources, the park boundary should be extended to an area of the Suwannee River within a 50-foot radius of the existing park boundary at the terminus of the spring-run stream. Management of this site would facilitate operation of the park's boat docks and protection of manatees.

**Surplus Lands/Acreage:** No lands are considered surplus to the needs of the park.

**Public Involvement:** DRP provided an opportunity for public input by conducting a public meeting and an advisory group meeting to present the draft management plan to the public. These meetings were held on Tuesday, January 9 and Wednesday, January 10, respectively. Meeting notices were published in the Florida Administrative Register, Volume 43, Issue 250, included on the Department Internet Calendar, posted in clear view at the park, and promoted locally. The purpose of the advisory group 10 meeting is to provide the advisory group members an opportunity to discuss the draft management plan (see Addendum 2).

#### **Summary of Significant Changes in this Update**

Change in Land Use and Recreation Goals: New recreational opportunities and facilities have been proposed that are appropriate for this park and consistent with the DRP mission. These include:

#### **Springhead Day Use Area**

Upgrade restrooms and concession building

Replace spring run walkway and swimming access points; restoring portions of the natural spring-run stream shoreline

#### **Suwannee River Access**

Replace boardwalk decking to maintain safe and convenient wildlife viewing, interpretation, and river access

#### **Camping Areas**

Hickory Loop

- Convert to tent camping for protection of the karst area and provision of a scenic tenting experience
- o Replace bathhouse

#### Magnolia Loops

Replace bathhouse

#### Group Camp

Construct small permanent restroom for an optimal group camping experience

#### **Usher Landing**

Install culverts and low water crossings on access road to improve hydrology and ensure reliable vehicle access Replace paved boat ramp

#### **Support Facilities**

Renovate/ improve park manager's residence

#### **Parkwide**

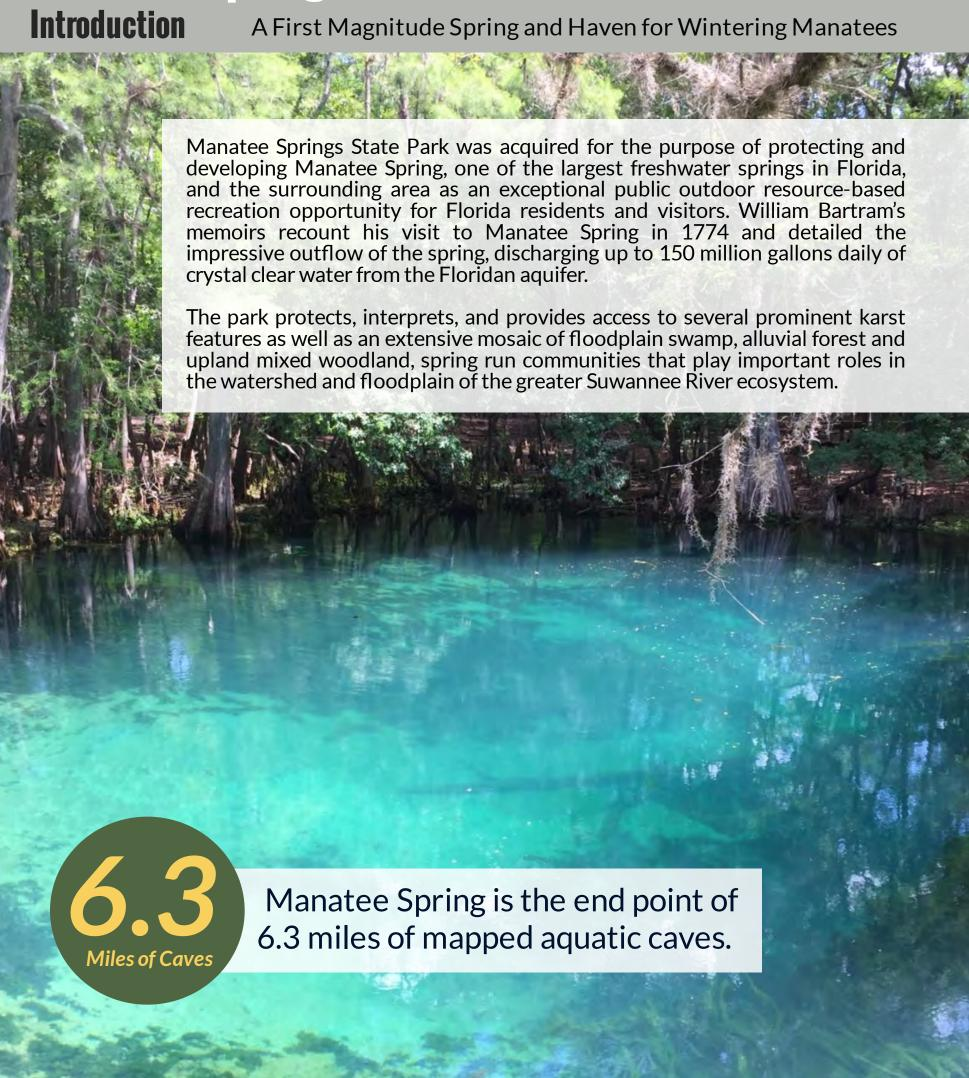
Connect all restrooms/ bathhouses to Levy County sewer for improved level of service and regional springshed protection

#### **TABLE OF CONTENTS**

INTRODUCTION	1
PURPOSE AND SIGNIFICANCE OF THE PARK	1
Park Significance	1
PURPOSE AND SCOPE OF THE PLAN	2
MANAGEMENT PROGRAM OVERVIEW	8
Management Authority and Responsibility	8
Park Management Goals	
Management Coordination	9
Public Participation	9
Other Designations	10
RESOURCE MANAGEMENT COMPONENT	
INTRODUCTION	11
RESOURCE DESCRIPTION AND ASSESSMENT	12
Natural Resources	12
Topography	12
Geology	18
Soils	19
Minerals	23
Hydrology	23
Natural Communities (FNAI)	35
Imperiled Species	60
Exotic and Nuisance Species	67
Special Natural Features	70
Cultural Resources	70
Condition Assessment	71
Level of Significance	71
Prehistoric and Historic Archaeological Sites	
Historic Structures	
Collections	
RESOURCE MANAGEMENT PROGRAM	78
Management Goals, Objectives and Actions	78
Natural Resource Management	78
Hydrological Management	78
Natural Communities Management	84
Imperiled Species Management	90
Exotic Species Management	92
Cultural Resource Management	93
Cultural Resource Management	93
Special Management Considerations	95
Timber Management Analysis	95
Arthropod Control Plan	96

Additional Considerations	96
Resource Management Schedule	96
Land Management Review	96
LAND USE COMPONENT	
INTRODUCTION	97
EXTERNAL CONDITIONS	97
Existing Use of Adjacent Lands	99
Planned Use of Adjacent Lands	99
Florida Greenways and Trails System	100
PROPERTY ANALYSIS	101
Recreational Resource Elements	101
Land Area	101
Water Area	101
Shoreline	101
Significant Habitat	102
Natural Features	102
Archaeological and Historic Features	102
Assessment of Use	102
Past Uses	102
Future Land Use and Zoning	103
Current Recreational Use and Visitor Programs	103
Other Uses	103
Protected Zones	103
Existing Facilities	104
Recreation Facilities	104
Support Facilities	104
CONCEPTUAL LAND USE PLAN	107
Potential Uses	107
Public Access and Recreational Opportunities	107
Proposed Facilities	113
Capital Facilities and Infrastructure	113
Facilities Development	115
Recreational Carrying Capacity	116
Optimum Boundary	117
IMPLEMENTATION COMPONENT	
MANAGEMENT PROGRESS	121
Park Administration and Operations	
Resource Management	
Natural Resources	
Cultural Resources	122
Recreation and Visitor Services	122

Park Facilities	. 1	23
MANAGEMENT PLAN IMPLEMENTATION	. 1	23
TABLES		
TABLE 1 – Manatee Springs State Park Management Zones		12
TABLE 2 – Imperiled Species Inventory		64
TABLE 3 – Inventory of FLEPPC Category I and II Exotic Plant Species		69
TABLE 4 – Cultural Sites Listed in the Florida Master Site File		
TABLE 5 – Prescribed Fire Management		
<b>TABLE 6</b> – Resource-Based Recreation Near Manatee Springs State Park.		
TABLE 7 – Recreational Carrying Capacity		
TABLE 8 – Implementation Schedule and Cost Estimates		
		20
MAPS		_
Vicinity Map		
Reference Map		
Management Zones Map		
Topographic Map		
Soils Map		
Natural Communities Map, Existing Conditions		
Natural Communities Map, Future Desired Conditions		39
Base Map	. 1	05
Conceptual Land Use Plan109 &	, 1	11
Optimum Boundary Map	. 1	19
LIST OF ADDENDA		
ADDENDUM 1		
Acquisition History	-	1
ADDENDUM 2		1
Advisory Group Members and Report	-	I
References Cited	_	1
ADDENDUM 4		•
Soil Descriptions	-	1
ADDENDUM 5		
Plant and Animal List	-	1
ADDENDUM 6		_
Imperiled Species Ranking Definitions	-	1
Cultural Information	_	1
ADDENDUM 8		'
Timber Management Analysis	_	1




For millennia, Manatee Springs and the surrounding area have provided a home site and livelihood for humans. Artifacts found in the spring and adjacent areas indicate that human activity and settlements have characterized this landscape for at least 9,000 years, prior to even the first European settlement.

In 1774, William Bartram, a naturalist, botanist and artist, traveled through the area while exploring the Southeast. Later, he wrote a book about his travels, in which he described Manatee Springs in detail and noted the presence of manatees.

Between 35 and 150 million gallons of crystal clear water flow from this first magnitude spring every day. The water percolates through limerock to underground caves that feed the spring. This aquatic cave system is one of the longest in North America and harbors rare species of crayfish.

The spring water flows through the quarter-mile long spring run to join the tannin-stained waters of the Suwannee River en route to the Gulf of Mexico. This brings fresh water to Suwannee Sound, an estuary about twenty-five miles down river.

Water and fire are the two greatest influences shaping the ecology of this park. Water-loving trees grow in the and bottomland forests swamps surrounding the spring and bordering the Suwannee River and spring run. Upland areas of the park host drier habitats such as sandhill communities and upland pine forests. Here, fire is a naturally occurring event that these habitats depend upon for their survival. To assist in restoring and maintaining these natural communities, the park conducts prescribed burns.



#### INTRODUCTION

Manatee Springs State Park is located in Levy County on the east side of the Suwannee River (see Vicinity Map). Access to the park is from State Road 320 near the city of Chiefland (see Reference Map). The Vicinity Map also reflects significant land and water resources existing near the park.

Manatee Springs State Park was initially acquired on January 6, 1949. Since this initial purchase, the State has acquired several additional parcels, through Land Acquisition Trust Fund and P2000/Acquisitions and Inholdings programs. The park currently consists of 2,45.48 acres. The Board of Trustees of the Internal Improvement Trust Fund (Trustees) hold fee simple title to the park and on January 23, 1968, the Trustees leased (Lease Number 2324) the property to DRP under a 99-year lease. In 1988, the Trustees assigned a new lease number (Lease Number 3634) to the park without making any changes to the terms and conditions of Lease Number 2324. The current lease will expire on January 22, 2067.

Manatee Springs State Park is designated single-use to provide public outdoor recreation and other park-related uses. There are no legislative or executive directives that constrain the use of this property (see Addendum 1). A legal description of the park property can be made available upon request to the Department of Environmental Protection.

#### Purpose and Significance of the Park

Manatee Springs State Park was acquired for the purpose of protecting and developing Manatee Spring and the surrounding area as an exceptional public outdoor resource-based recreation opportunity for Florida residents and visitors.

#### Park Significance

- Manatee Springs State Park protects one of the largest first magnitude springs in the lower Suwannee River Basin that is the end point of 6.3 miles of mapped aquatic caves that exit to a 1,200-foot spring run stream. It offers remarkable resource-based outdoor recreation opportunities, including swimming, snorkeling, scuba diving, paddling, hiking and camping.
- The park protects, interprets, and provides access to several prominent karst features as well as an extensive mosaic of floodplain swamp, alluvial forest and upland mixed woodland that play important roles in the watershed and floodplain of the greater Suwannee River ecosystem.
- The park's 19 distinct natural communities provide habitat for seven imperiled plant species, including the giant and threebirds orchids, as well as 20 imperiled animal species, including the West Indian manatee, eastern indigo snake, and gopher tortoise.
- The park preserves and interprets a range of archaeological sites belonging to three broad eras, including the pre-Columbian, early European contact, and European frontier periods. William Bartram's memoirs recount his visit to Manatee Springs in 1774.

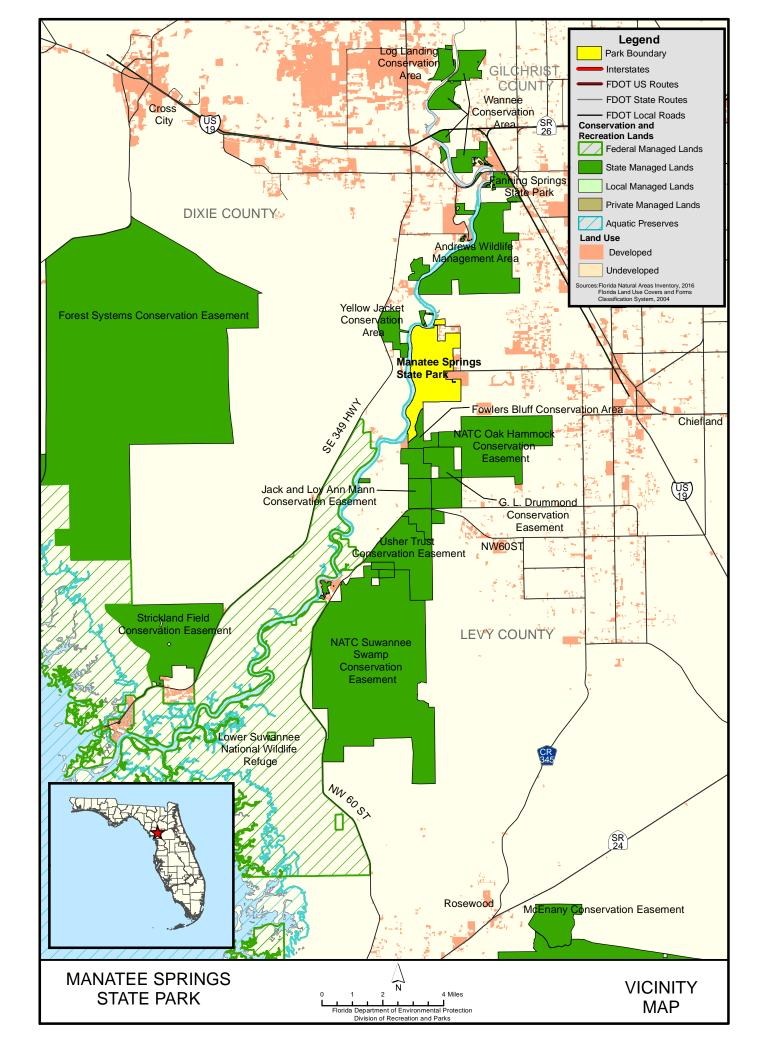
Manatee Springs State Park is classified as a State Park in the DRP's unit classification system. In the management of a State Park, a balance is sought between the goals of maintaining and enhancing natural conditions and providing various recreational opportunities. Natural resource management activities are aimed at management of natural systems. Development in the park is directed toward providing public access to and within the park, and to providing recreational facilities, in a reasonable balance, that are both convenient and safe. Program emphasis is on interpretation of the park's natural, aesthetic and educational attributes.

#### Purpose and Scope of the Plan

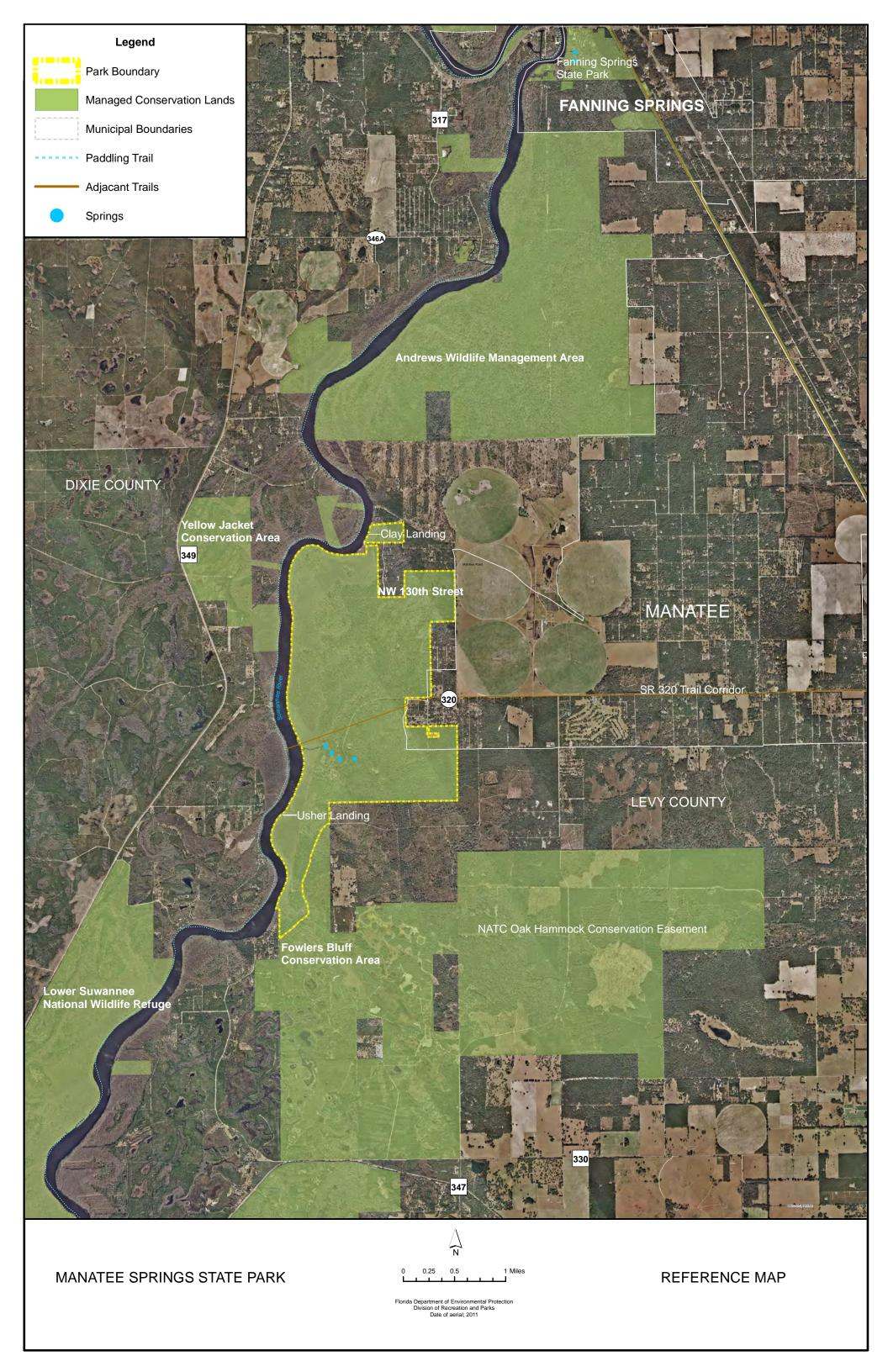
This plan serves as the basic statement of policy and direction for the management of Manatee Springs State Park State Park as a unit of Florida's state park system. It identifies the goals, objectives, actions and criteria or standards that guide each aspect of park administration, and sets forth the specific measures that will be implemented to meet management objectives and provide balanced public utilization. The plan is intended to meet the requirements of Sections 253.034 and 259.032, Florida Statutes, Chapter 18-2, Florida Administrative Code, and is intended to be consistent with the State Lands Management Plan. With approval, this management plan will replace the 2004 Manatee Springs State Park approved plan.

The plan consists of three interrelated components: Resource Management Component, Land Use Component and Implementation Component. The Resource Management Component provides a detailed inventory and assessment of the natural and cultural resources of the park. Resource management needs and issues are identified, and measurable management objectives are established for each of the park's management goals and resource types. This component provides guidance on the application of such measures as prescribed burning, exotic species removal, imperiled species management, cultural resource management and restoration of natural conditions.

The Land Use Component is the recreational resource allocation plan for the park. Based on considerations such as access, population, adjacent land uses, the natural and cultural resources of the park, and current public uses and existing development, measurable objectives are set to achieve the desired allocation of the physical space of the park. These objectives identify use areas and propose the types of facilities and programs as well as the volume of public use to be provided.







The Implementation Component consolidates the measurable objectives and actions for each of the park's management goals. An implementation schedule and cost estimates are included for each objective and action. Included in this table are (1) measures that will be used to evaluate the DRP's implementation progress, (2) timeframes for completing actions and objectives and (3) estimated costs to complete each action and objective.

All development and resource alteration proposed in this plan is subject to the granting of appropriate permits, easements, licenses, and other required legal instruments. Approval of the management plan does not constitute an exemption from complying with the appropriate local, state or federal agencies.

In the development of this plan, the potential of the park to accommodate secondary management purposes was analyzed. These secondary purposes were considered within the context of the DRP's statutory responsibilities and the resource needs and values of the park. This analysis considered the park natural and cultural resources, management needs, aesthetic values, visitation and visitor experiences. For this park, it was determined that no secondary purposes could be accommodated in a manner that would not interfere with the primary purpose of resource-based outdoor recreation and conservation. Uses such as water resource development projects, water supply projects, stormwater management projects, linear facilities and sustainable agriculture and forestry (other than those forest management activities specifically identified in this plan) are not consistent with this plan.

The potential for generating revenue to enhance management was also analyzed. Visitor fees and charges are the principal source of revenue generated by the park. It was determined that multiple-use management activities would not be appropriate as a means of generating revenues for land management. Instead, techniques such as entrance fees, concessions and similar measures will be employed on a case-by-case basis as a means of supplementing park management funding.

DRP may provide the services and facilities outlined in this plan either with its own funds and staff or through an outsourcing contract. Private contractors may provide assistance with natural resource management and restoration activities or a concessionaire may provide services to park visitors in order to enhance the visitor experience. For example, a concessionaire could be authorized to sell merchandise and food and to rent recreational equipment for use in the park. A concessionaire may also be authorized to provide specialized services, such as interpretive tours, or overnight accommodations when the required capital investment exceeds that which DRP can elect to incur. Decisions regarding outsourcing, contracting with the private sector, the use of concessionaires, etc. are made on a case-by-case basis in accordance with the policies set forth in DRP's Operations Manual (OM).

#### **Management Program Overview**

#### Management Authority and Responsibility

In accordance with Chapter 258, Florida Statutes and Chapter 62D-2, Florida Administrative Code, the Division of Recreation and Parks (DRP) is charged with the responsibility of developing and operating Florida's recreation and parks system. These are administered in accordance with the following policy:

It shall be the policy of the Division of Recreation and Parks to promote the state park system for the use, enjoyment, and benefit of the people of Florida and visitors; to acquire typical portions of the original domain of the state which will be accessible to all of the people, and of such character as to emblemize the state's natural values; conserve these natural values for all time; administer the development, use and maintenance of these lands and render such public service in so doing, in such a manner as to enable the people of Florida and visitors to enjoy these values without depleting them; to contribute materially to the development of a strong mental, moral, and physical fiber in the people; to provide for perpetual preservation of historic sites and memorials of statewide significance and interpretation of their history to the people; to contribute to the tourist appeal of Florida.

The Board of Trustees of the Internal Improvement Trust Fund (Trustees) has granted management authority of certain sovereign submerged lands to the DRP under Management Agreement MA 68-086 (as amended January 19, 1988). The management area includes a 400-foot zone from the edge of mean high water where a park boundary borders sovereign submerged lands fronting beaches, bays, estuarine areas, rivers or streams. Where emergent wetland vegetation exists, the zone extends waterward 400 feet beyond the vegetation. The agreement is intended to provide additional protection to resources of the park and nearshore areas and to provide authority to manage activities that could adversely affect public recreational uses.

Many operating procedures are standardized system-wide and are set by internal direction. These procedures are outlined in the OM that covers such areas as personnel management, uniforms and personal appearance, training, signs, communications, fiscal procedures, interpretation, concessions, public use regulations, resource management, law enforcement, protection, safety and maintenance.

#### Park Management Goals

The following park goals express DRP's long-term intent in managing the state park:

- Provide administrative support for all park functions.
- Protect water quality and quantity in the park, restore hydrology to the extent feasible and maintain the restored condition.
- Restore and maintain the natural communities/habitats of the park.
- Maintain, improve or restore imperiled species populations and habitats in the park.
- Remove exotic and invasive plants and animals from the park and conduct needed maintenance-control.
- Protect, preserve and maintain the cultural resources of the park.
- Provide public access and recreational opportunities in the park.
- Develop and maintain the capital facilities and infrastructure necessary to meet the goals and objectives of this management plan.

#### **Management Coordination**

The park is managed in accordance with all applicable laws and administrative rules. Agencies having a major or direct role in the management of the park are discussed in this plan.

The Florida Department of Agriculture and Consumer Services (FDACS), Florida Forest Service (FFS), assists DRP staff in the development of wildfire emergency plans and provides the authorization required for prescribed burning. The Florida Fish and Wildlife Conservation Commission (FWC) assists staff in the enforcement of state laws pertaining to wildlife, freshwater fish and other aquatic life existing within the park. In addition, the FWC aids DRP with wildlife management programs, including imperiled species management. The Florida Department of State (FDOS), Division of Historical Resources (DHR) assists staff to ensure protection of archaeological and historical sites. The Florida Department of Environmental Protection (DEP), Florida Coastal Office (FCO) aids staff in aquatic preserves management programs.

#### **Public Participation**

DRP provided an opportunity for public input by conducting a public meeting and an advisory group meeting to present the draft management plan to the public. These meetings were held on Tuesday, January 9 and Wednesday, January 10, respectively. Meeting notices were published in the Florida Administrative Register, Volume 43, Issue 250, included on the Department Internet Calendar, posted in clear view at the park, and promoted locally. The purpose of the advisory group meeting is to provide the advisory group members an opportunity to discuss the draft management plan (see Addendum 2).

#### **Other Designations**

Manatee Springs State Park is not within an Area of Critical State Concern as defined in Section 380.05, Florida Statutes, and it is not presently under study for such designation. The park is a component of the Florida Greenways and Trails System, administered by the Department's Office of Greenways and Trails.

All waters within the park have been designated as Outstanding Florida Waters, pursuant to Chapter 62-302, Florida Administrative Code. Surface waters in this park are also classified as Class III waters by the Department. This park is within or adjacent to Big Bend Seagrasses Aquatic Preserve as designated under the Florida Aquatic Preserve Act of 1975 (Section 258.35, Florida Statutes).

#### RESOURCE MANAGEMENT COMPONENT

#### INTRODUCTION

The Florida Department of Environmental Protection (DEP), Division of Recreation and Parks (DRP) in accordance with Chapter 258, Florida Statutes, has implemented resource management programs for preserving for all time the representative examples of natural and cultural resources of statewide significance under its administration. This component of the unit plan describes the natural and cultural resources of the park and identifies the methods that will be used to manage them. Management measures expressed in this plan are consistent with the DRP's overall mission in natural systems management. Cited references are contained in Addendum 3.

The DRP's philosophy of resource management is natural systems management. Primary emphasis is placed on restoring and maintaining, to the degree possible, the natural processes that shaped the structure, function, and species composition of Florida's diverse natural communities as they occurred in the original domain. Single species management for imperiled species is appropriate in state parks when the maintenance, recovery, or restoration of a species or population is complicated due to constraints associated with long-term restoration efforts, unnaturally high mortality, or insufficient habitat. Single species management should be compatible with the maintenance and restoration of natural processes and should not imperil other native species or seriously compromise the park values.

The DRP's management goal for cultural resources is to preserve sites and objects that represent Florida's cultural periods, significant historic events, or persons. This goal often entails active measures to stabilize, reconstruct, or restore resources, or to rehabilitate them for appropriate public use.

Because park units are often components of larger ecosystems, their proper management can be affected by conditions and events that occur beyond park boundaries. Ecosystem management is implemented through a resource management evaluation program that assesses resource conditions, evaluates management activities and refines management actions, and reviews local comprehensive plans and development permit applications for park/ecosystem impacts.

The entire park is divided into management zones that delineate areas on the ground that are used to reference management activities (see Management Zones Map). The shape and size of each zone may be based on natural community type, burn zone, and the location of existing roads and natural fire breaks. It is important to note that all burn zones are management zones; however, not all management zones include fire-dependent natural communities. Table 1 reflects the management zones with the acres of each zone.

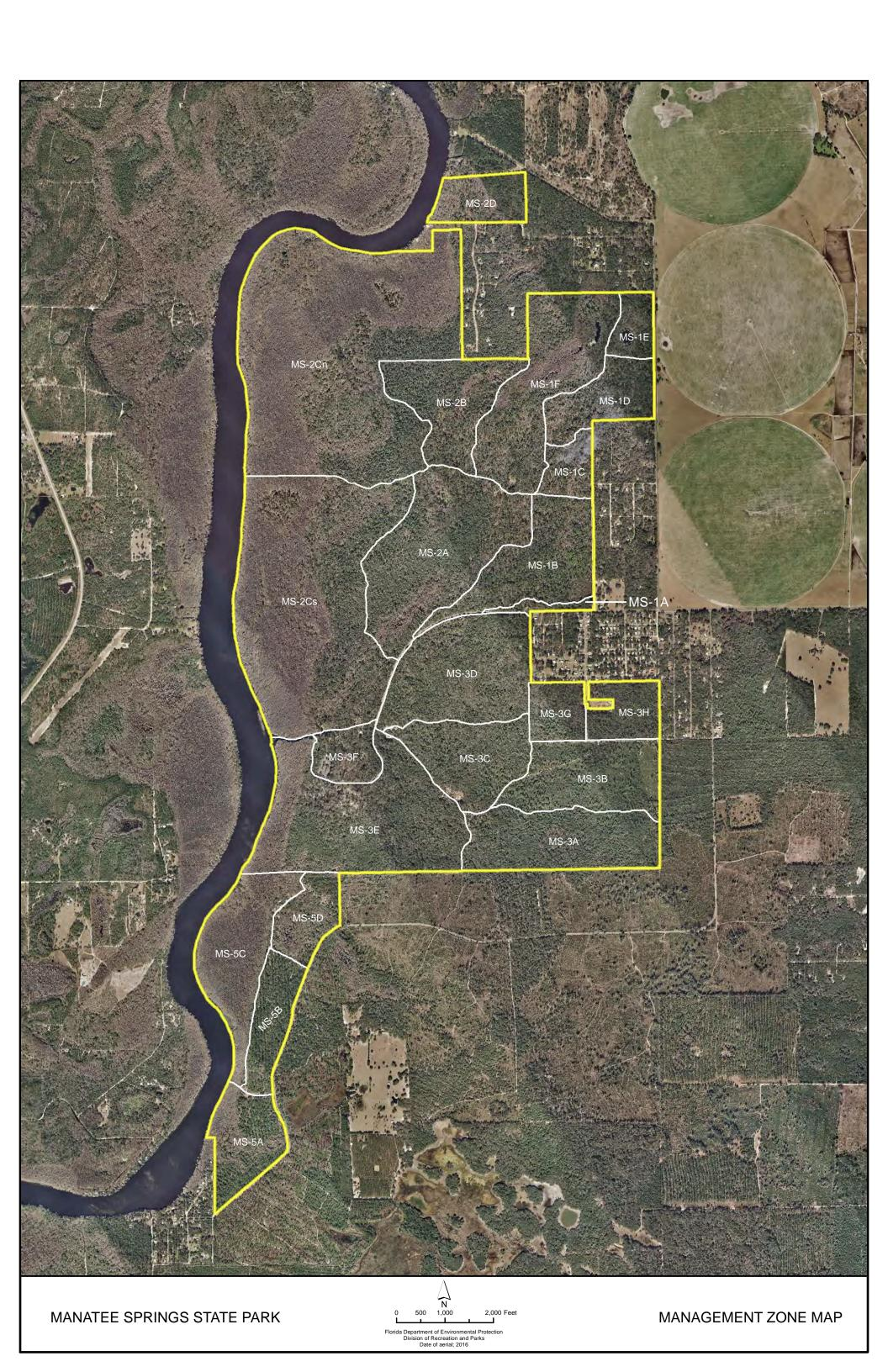
Table 1. Manatee Springs State Park Management Zones					
Management Zone	Acreage	Managed with Prescribed Fire	Contains Known Cultural Resources		
MS-1A	8.14	Υ	N		
MS-1B	100.36	Υ	Υ		
MS-1C	27.39	Υ	N		
MS-1D	58.84	Υ	N		
MS-1E	27.47	Υ	N		
MS-1F	146.14	Υ	Υ		
MS-2A	176.07	Υ	Υ		
MS-2B	88.79	Υ	N		
MS-2Cn	439.18	Υ	Υ		
MS-2Cs	344.87	Υ	Υ		
MS-2D	36.91	N	Υ		
MS-3A	110.05	Υ	N		
MS-3B	97.41	Υ	N		
MS-3C	84.49	Υ	N		
MS-3D	134.79	Υ	Υ		
MS-3E	210.71	Υ	Υ		
MS-3F	33.58	N	Υ		
MS-3G	31.30	Υ	N		
MS-3H	37.52	Υ	Υ		
MS-5A	58.21	Υ	Υ		
MS-5B	45.07	Υ	N		
MS-5C	100.73	N	Υ		
MS-5D	41.30	Υ	N		

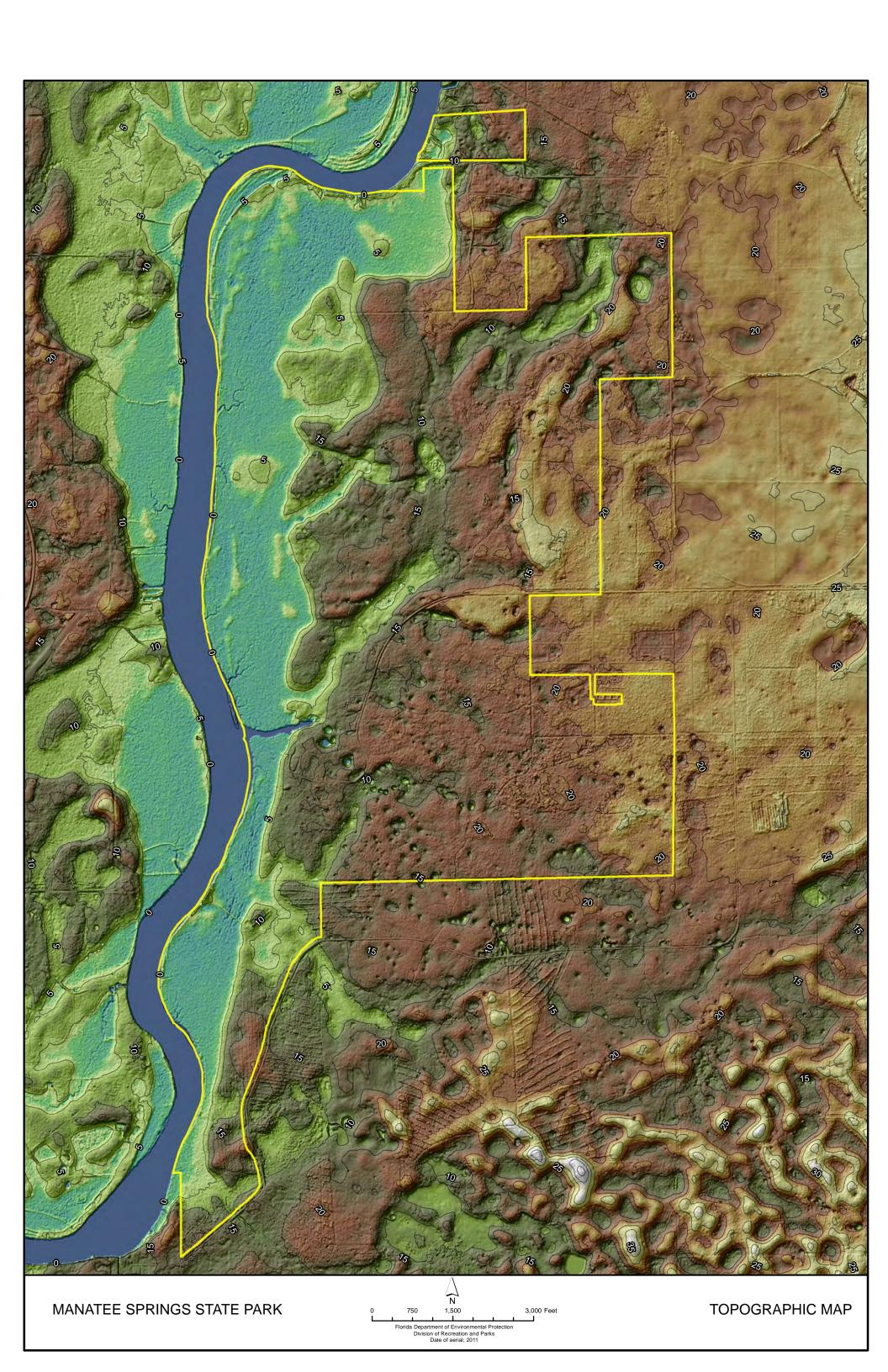
#### RESOURCE DESCRIPTION AND ASSESSMENT

#### **Natural Resources**

#### **Topography**

Manatee Springs State Park is situated on the Pamlico Terrace within the Gulf Coastal Lowlands, a physiographic division of the Northern Geomorphic Zone of Florida. Characteristic features of the Gulf Coastal Lowlands include Pleistocene epoch marine terraces of variable thickness, limestone exposures, and remarkable karst topography (Fernald and Purdum 1998). Stream valleys that cut through the lowlands contain alluvial deposits formed during the late Pleistocene. Tertiary-age limestone may be exposed along the stream channels. Lower reaches of the valleys have likely been entrenched in limestone bedrock since the last significant rise in sea level. Further from the river, the lowlands mature into a karst plain heavily laden with numerous large sinkholes that capture and rapidly transport surface runoff directly into the Upper Floridan aquifer.





Two geomorphic zones located just east of the Gulf Coastal Lowlands, namely Bell Ridge and Waccasassa Flats, are both of some importance to the Manatee Springshed, a description of which appears in the Hydrology section below. Waccasassa Flats is a high elevation plateau with low permeability, a characteristic that gives rise to numerous wetlands and streams whose waters flow westward off the flats, often funneling into the Upper Floridan through numerous small swallets. Bell Ridge is a Pleistocene-age beach ridge consisting of sandy overburden underlain with clastic Miocene sediments (Puri and Vernon 1964), with an elevation of about 70 feet above mean sea level (msl) and with very little surface drainage.

Topographic relief within the park is slight and slopes are gradual. Elevations range from less than 5 feet msl in the floodplain swamp along the Suwannee River to a maximum of about 25 feet msl on 2 knolls in the park. The park contains numerous karst features including springs, limestone outcrops, solution pipes and sinkholes.

By the time the state acquired the Manatee Springs property in 1949, numerous alterations of the natural terrain had already occurred. Several causeways had been constructed across lowland areas to facilitate vehicular passage. One such causeway was located in the Mead-Scott Tract, a southern extension of the park that is leased from the Suwannee River Water Management District (SRWMD). This causeway was removed in 1996 as part of a project to restore the natural floodway of the Suwannee River. At this time, the remaining causeways are necessary for public access or for park operations. Some of them may require additional or reengineered culverts or low water crossings to improve surface water conveyance.

Less obvious topographic disturbances in the park exist in the form of roads and firebreaks, fire plow scars, and spoil piles from past road maintenance. There are also dozens of relatively shallow ditches located in the floodplain swamp of the river. These ditches, oriented perpendicular to the river, extend linearly through a portion of the floodway and ultimately cut through the primary levee at the edge of the Suwannee River. The ditches may be byproducts of the cypress logging that took place in Suwannee River swamps in the early 20<sup>th</sup> century. In aerial photographs from 1940, the ditches are discernible as linear striations in the swampland. Apparently, felled trees were pulled to the river in the most direct line possible. Logs were then floated downstream for milling. Repeated use of the same pathways through the floodway would likely have formed linear ditches. Several of the ditches are deeper than can be satisfactorily explained by that interpretation, however. These ditches have low berms associated with them, perhaps indicating that they were deepened in an attempt to provide loggers with permanent hydrologic connections to the river channel.

After the land including and surrounding Manatee Springs became a state park, the topography of the headspring shoreline and upper spring run was modified several times in efforts to improve recreational access. A shallow children's swimming area was established along the north shoreline of the run just below the headspring. Over the years, erosion at this location caused the shoreline to recede significantly, eventually creating a scalloped cove.

In the early 1990s, an extensive area around the spring boil and along the upper part of the spring run was hardened with concrete bulkheads, stairs, and walkways in order to facilitate access for swimmers and divers, and to reduce bank erosion. This shoreline redesign succeeded at first, but the bulkheads gradually became undermined and and bank erosion continued to be an issue, so an alternative approach was proposed.

Efforts to rehabilitate the natural shoreline in the shallow-water swimming area began in the early 2000s, when DRP staff implemented the initial phase of restoration by removing hardened structures and re-contouring the slope to a more natural state.

In 2008, the Manatee Springs Shoreline Restoration Project, funded by the FDEP Springs Initiative, was designed with the goal of continuing the long-term process of restoring all natural shorelines around the headspring and upper spring run, using best management practices (Jones Edmunds and Associates 2008).

#### <u>Geology</u>

Listed in descending order of age, underlying deposits in the region include the Pamlico deposits, Ocala Limestone, Avon Park Limestone, Lake City Limestone, Oldsmar Limestone, and Cedar Keys Limestone. Suwannee Limestone, of Oligocene age, typically overlies the Ocala Limestone, but it is absent in Levy County (Slabaugh et al. 1996).

The Pamlico Terrace, the most diversified of the Pleistocene deposits laid down when sea levels fluctuated in response to successive glaciations, consists of irregular patches of sand or sandy clay alluvium, brackish water clay or sand and marl; pasty, sandy, non-fossiliferous limestone presumed to be a bay deposit; and sandy, coquina marl and marl sands that are locally dolomitized. The thickness of the terrace varies with the degree of erosion to which it has been subjected.

The Ocala Limestone, of Eocene age, is next in sequence. Outcrops of this deposit are visible about the main spring. Three limestone formations make up the Ocala; from youngest to oldest, these are the Crystal River, Williston, and Inglis Formations.

The Crystal River Formation is typically white to cream in color and consists of a soft, massive, friable coquina set in a pasty calcite matrix. It may reach a thickness of 125 feet. The Williston Formation comprises two variations of a commonly silicified, fossiliferous marine limestone. One type is essentially a cream-colored coquina while the other is a cream to tan, detrital limestone. This formation averages 30 feet in thickness. The Inglis Formation is a cream to tan, granular, rarely pasty, porous, very hard, massive, and shallow-water marine limestone having a plentiful fauna that is in part coquina. The base is dolomitized, the dolomite being tan to brown, highly porous but only slightly permeable. This formation averages 50 feet in thickness (Crane 1986).

Below the Ocala Limestone lies the Avon Park Limestone, also of Eocene age. In Levy County, this limestone is variable in lithology. Three variations are found, all having a distinct fossiliferous fauna and a high content of lignitic and other carbonaceous plant residues. Any of them may be irregularly or completely dolomitized. One variation is a cream to brown, highly fossiliferous, fragmental to pasty, marine limestone that weathers to white and purple-tinted hues. Another is a cream to brown, very fossiliferous, pasty and fragmental, peat-flecked and seamed, marine limestone. The last is a tan to brown, thin-bedded and laminated, finely crystalline, marine dolomite, intermingled with layers of lignite and carbonaceous plant remains. The Avon Park Limestone can reach a thickness of at least 300 feet.

Below the Avon Park formation is Lake City Limestone. In Levy County, the composition of this deposit varies. In general, the formation consists of a tan to cream-colored, fragmental, often peat-flecked, granular and pasty limestone embedded with foraminifera, crystals of calcite, and echinoid plates. Sometimes the limestone is a coquina. Gypsum may be present, so much so that fossils appear to be embedded in the mineral. Thin beds and seams of anhydrite and selenite may also be present. Dolomitization occurs in varying degrees. Finally, concentrated in the upper portions but found throughout, are pseudo-oolite beds; a brown to coffee-colored chert; an oftentimes silicaceous clay; and a brownish-gray, laminated, finely crystalline dolomite with carbonaceous and perhaps fossiliferous seams. This deposit measures from 575 to 900 feet in thickness.

The deepest deposit of Eocene age is Oldsmar Limestone, a brown, porous, friable, granular limestone of calcite grains loosely embedded in a limestone paste and intermingled with brown, coarsely crystalline, sugary, porous dolomite having seams of white chert and anhydrite; coffee-colored chert; and finely crystalline, tan to brown dolomite. The base is commonly a brown, granular, porous, foraminiferous coquina in a soft limestone paste. This formation varies from just under 400 feet to slightly over 550 feet in thickness.

The Cedar Keys Limestone, of Paleocene age, in this area is composed of intermingled tan to gray, granular, fragmental, often fossiliferous limestone and tan to brown, crystalline to chalky dolomite. Gypsum has impregnated large sections and may occur as thin lenses. The Cedar Keys formation is some 600 feet thick (Crane 1986).

No significant alterations of the park's geological formations are known to have occurred in recent history.

#### **Soils**

According to the USDA NRCS Web Soil Survey,

(<a href="http://websoilsurvey.nrcs.usda.gov/">http://websoilsurvey.nrcs.usda.gov/</a>), 12 soil types exist within Manatee Springs State Park (see Soils Map). Addendum 4 contains complete descriptions of these soils. However, a brief 2014 exploratory field investigation by NRCS staff found that at least one additional soil type, Apopka series, occurs in some of the pinelands in the northwest portion of the park (Robbins 2014). In addition, while the eastern

potion of the park is broadly mapped as Otela-Tavares complex, the field exploration found unmapped areas of the Adamsville series along the sandhill and scrubby flatwoods natural communities' transition in the southeast area of the park. Additional mapping of soils within the park would benefit the understanding and management of the natural communities within this park.

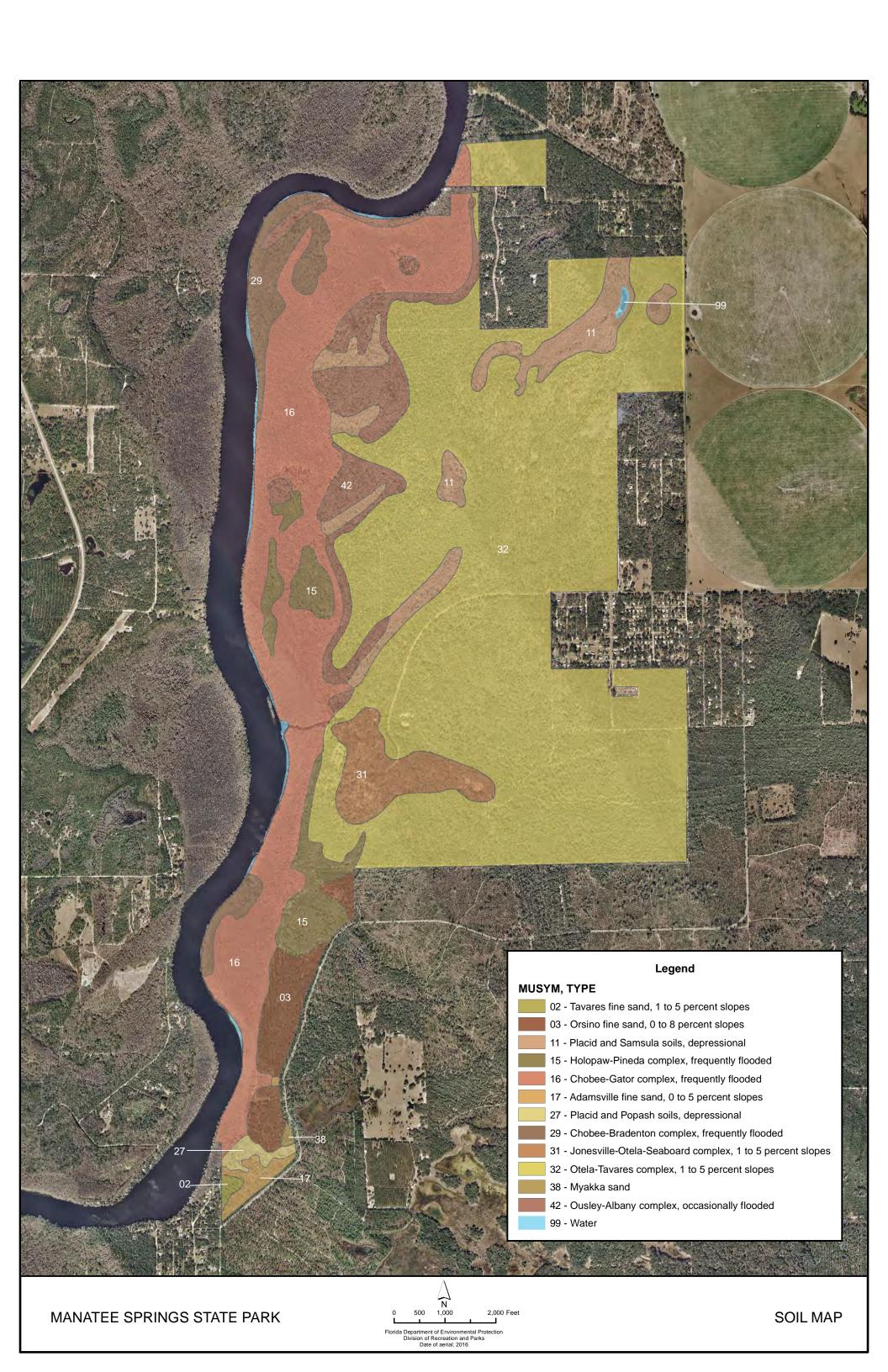
Generally, upland soils in the park are moderately well-drained and sandy, whereas soils within the floodplain of the Suwannee River tend to be very poorly drained and mucky. The Levy County soil survey characterizes most of the soils in the park as very deep and nearly level to gently sloping, the exception being upland soils, predominantly of the Oleta-Tavares complex, in which limestone underlies the sand at a relatively shallow depth (Slabaugh et al. 1996).

Major soil disturbances in the park that are attributable to past management practices include at least three borrow areas that once supplied materials for road construction and other purposes. Two of these borrow sites were pits that have since been re-contoured and replanted with native species. The other, Red Dome, was disturbed sometime between 1963 and 1971. The site was abandoned prior to 2001. Oral history indicates that originally it was a dome of red clay. The site was mined to the level of the surrounding soil and used for road fill. Native vegetation is now becoming reestablished on the site.

Another type of soil disturbance, probably the result of historical logging activities, was the creation of ditches that extended from the river floodplain through the natural levee to the river (previously described in the Topography section). Past agricultural activities such as crop farming, turpentine production, and cattle ranching undoubtedly also caused soil disturbances in some areas of the park.

Present day sources of soil disturbance in the park include firebreak maintenance, feral hog rooting, timber harvesting, facilities construction, and public use, particularly in the main spring and spring-run area. Actions designed to reduce soil disturbance in the spring area have included restricting boat access in the spring-run, improving visitor access, and restoring shoreline vegetation. While these actions have significantly reduced human-induced shoreline erosion, recreational activities in the spring (e.g., swimming and foot traffic) still cause significant soil disturbance.

Erosion of bottom sediments in the spring regularly occurs in the primary swimming areas, particularly at public access points. Displacement of sandy sediments in natural springs has always been a common issue in parks that feature this type of recreational activity. Although foot traffic on the south shoreline of Manatee Spring has been partially mitigated by the use of bulkheads and designated access points, the seasonal variability of water depths continues to allow visitors to walk on the sandy spring bottom or stand on exposed limestone substrate. Soil erosion



continues to gradually undermine stairs at the southern and westernmost access points to the spring.

Foot traffic is no longer permitted in what historically has been one of the most impacted areas along the south shore of the main spring. The soil in this area was stabilized with jute mesh, and natural vegetation could recover gradually. This has resulted in vegetative regrowth. Some of the only remaining aquatic vegetation in the system can be found downstream of this area.

A shallow area with a sandy beach on the north side of the spring run just downstream from the main spring continues to be used as a swimming area for children. Prior to the 1990s, this area was repeatedly replenished with beach sand in efforts to replace sand that had washed away during the busy swimming season. However, the installation of vegetated terraces at the children's swimming area in the 1990s has significantly reduced the loss of soil there. Limited erosion continues to occur though, so additional control measures may be needed in the future.

Soil erosion is also a concern in the Hickory Campground area because of the close proximity of two significant karst openings into the aquifer, Sue Sink and Catfish Hotel Sink. During typical rainfall events, storm water is carried directly into these two sinkholes. More details about this issue will be discussed below in the water quality section of Hydrology.

## **Minerals**

Although there is no known history of previous mining activity within what is now Manatee Springs State Park, limestone mines once operated in the general vicinity of the park. The nearest such mine, currently inactive, is located within one mile of the northeast boundary of the park. Mining for another mineral, limonite, also once occurred near Manatee Springs. Limonite is an iron ore that was used during the Civil War by the Confederacy in the manufacture of cannons.

### <u>Hydrology</u>

Manatee Springs State Park is located in northwestern Levy County within the fifth and last reach of the Lower Suwannee River Basin (SRWMD 2005). This lower basin occupies an area of about 700 square miles, encompassing nearly 7 percent of the entire Suwannee watershed (SRWMD 2006). As a whole, the Suwannee Basin drains approximately 10,000 square miles of the Florida/Georgia region and ultimately discharges into the Gulf of Mexico about 40 miles southwest of the park through Florida's largest publicly managed estuary, Big Bend Seagrasses Aquatic Preserve (FDEP 2014a).

The Suwannee River and Manatee Spring are the two most prominent hydrological features of the park. The Suwannee's average flow is 7,100 million gallons per day (mgd). The river has been designated an Outstanding Florida Water (OFW) and is a Class III water body. Average annual rainfall for the lower Suwannee region approaches 60 inches a year (Fernald and Purdum 1998).

Water scientists have identified approximately 300 natural springs, including Manatee, within the Florida portion of the Suwannee River system (Harrington and Wang 2011). The large areas of exposed, unconfined karst aquifer that occur in the Middle and Lower Suwannee basins and along the Santa Fe River give rise to numerous individual springs that significantly augment the Suwannee's base flow. The springs are more abundant within the central region of the Suwannee than in any other area of the entire Suwannee Basin (Scott et al. 2004). In fact, during periods of low surface water flows, groundwater from the central region is the source of nearly all inflow to the Suwannee River (Pittman et al. 1997).

## Manatee Springshed and Sensitive Karst Features

Manatee Spring is a first magnitude spring, one of the largest in the lower Suwannee River Basin. It uniquely shares a portion of its watershed with its neighbor to the north, Fanning Spring. The Manatee headspring is located approximately 1,200 feet east of the Suwannee River. It is conical in shape and more than 25 feet deep, depending on river stage. Bordering the spring run are floodplain swamps with dense stands of bald cypress.

Springshed delineation within the Manatee-Fanning watershed began in the early 2000s with geostatistical analysis of groundwater wells that are scattered across the lower Suwannee River Basin (Upchurch et al. 2005). Water managers have come to understand a considerable amount about the surface water and groundwater basin that contributes to the overall discharge of Manatee Spring (Scott et al. 2004; Upchurch and Champion 2004). However, it is important to understand that there is substantial overlap between the groundwater basins of Manatee and Fanning, depending on the season. Additionally, the actual extent of groundwater connectivity and the precise location of the divide between the two springsheds remains poorly defined. Because the groundwater divide between them is so indistinct, hydrologists often treat the Manatee and Fanning springsheds as one. At its greatest distance from east to west, the Manatee Springshed measures nearly 18 miles, whereas the Fanning Springshed extends more than 15 miles. The surface watershed and groundwater basin that together form the Fanning-Manatee Springshed encompasses up to 450 square miles (SRWMD 2005). Of that figure, approximately 200 square miles are considered of major importance to Manatee.

One unfortunate consequence of grouping the Manatee and Fanning springsheds as one unit is that this can perpetuate a misperception that flow properties of these two spring systems are the same. To the contrary, tidal cycles significantly influence spring discharge and flooding of wetlands at Manatee, whereas Fanning and its associated floodplain function ecologically as non-tidal wetlands (Light et al. 2002).

One prominent feature that defines the groundwater characteristics of Manatee Springs State Park is an unnamed transitional karst region situated between the Manatee Springshed and the Waccasassa Flats to the east (Upchurch et al. 2005). This karst plain behaves very much like areas along the Cody Scarp to the north, where high groundwater recharge directly into numerous large sinkholes is a

prominent characteristic (Upchurch 2002). The Cody Scarp is an outfacing, relict marine feature that constitutes the most persistent topographic break in the state (White 1970). The many incidences of subsidence and sinkhole collapse that occur along the Cody Scarp are also a common feature in other transitional karst areas, strongly influencing hydrologic characteristics of the region (Upchurch and Champion 2002). In the Manatee Springshed, a large proportion of surface runoff, including that from Waccasassa Flats, drains across this unnamed transitional scarp, eventually disappearing into sinkholes and rapidly infiltrating the subsurface limestone conduits of the Upper Floridan aquifer (Upchurch and Champion 2004).

Groundwater within the Manatee Springshed moves through a complex matrix of disjointed, and sometimes linked, underground conduits that may return the water to the surface through multiple karst features such as the main spring vent, "Manatee Spring." Included among the more prominent karst openings at Manatee Springs State Park are named features such as Catfish Hotel, Sue Sink, and Friedman Sink. All three features are significant entry points into the Manatee aquatic cave system.

Manatee headspring is the endpoint for one of the longest and best explored interconnected aquatic cave systems in the world. This labyrinth is world-renowned for its complexity and length (Exley 1994). Professional divers have explored and mapped Manatee's aquatic caves over the past 50 years, providing us with a substantial knowledge base about this underground ecosystem. Most of those divers are now associated with the National Speleological Society Cave Diving Section (NSS-CDS), and they continue to map, maintain, and promote conscious conservation of the park's aquatic cave system as a recreational, training, and research destination.

By 2015, cave divers had mapped more than 33,000 feet (ca. 6.27 miles) of conduits within the Manatee system, ranking it as the fourteenth longest aquatic cave in the world (Gulden and Coke 2011; Poucher, unpublished report 2014). One of the more significant findings is that this maze of conduits is now known to extend southeasterly from the park toward the city of Chiefland. In order for scientists to attain a better understanding of the nature of conduit connections within the Manatee Springshed, additional research will be required, particularly the use of dye trace technologies.

Dye trace research is an important tool in establishing the locations of definitive groundwater connections between surface water bodies (Aley 1999; Skiles et al. 1991). The only dye trace work completed in the Manatee-Fanning Springshed to date occurred in 2009. Dye placed in a sinkhole 7 miles east of Manatee in Chiefland appeared in less than 6 days at the Manatee headspring (Karst Environmental Services 2009). The dye trace work, in conjunction with cave mapping, supports the premise that surface runoff entering the Upper Floridan aquifer within the Fanning-Manatee Springshed can travel through conduits as fast as 1.5 miles per day. Comparable studies, such as in the Ichetucknee Springshed, have demonstrated even faster travel times (Champion and Upchurch 2003). These and other dye trace studies have revealed a direct link between

surface/groundwater connectivity and rapid transport of surface runoff through karst features to exit points at springs (Hisert 1994; Hirth 1995; Karst Environmental Services 1997; Kincaid 1998; Butt and Murphy 2003; Butt 2005; Butt et al. 2006). The studies have also provided scientists with a better understanding of how surface contaminants can move through the Floridan aquifer (Macesich, 1988; Martin and Gordon 2000).

## Water Quantity

The U.S. Geological Survey (USGS) first measured discharge at Manatee Spring in 1932. In recent years, the USGS has worked with the SRWMD to track discharge for this spring system (USGS, 2014; SRWMD, 2014). Automated satellite-based tracking of daily discharge for Manatee Spring at Station #02323566 began in 2001 and continues today in 2016. Manatee Spring discharge is continuously monitored with real-time data uploaded via satellites to the world-wide web, and the data are fully accessible to any interested parties (USGS 2014; SRWMD 2014).

In 2005, the SRWMD calculated a period-of-record median discharge for Manatee Spring of 204 cubic feet per second (cfs), with an average discharge of 189 cfs (SRWMD 2005). The minimum instantaneous flow ever recorded for Manatee Spring was two cfs on April 5, 2005, while the maximum was 546 cfs on October 14, 2004 (USGS 2014). It is important to understand why Manatee's discharge is so highly variable.

When water scientists deployed instrumentation in 2001 to track Manatee Spring's flow on a daily basis, it rapidly became evident that the instruments were dramatically influenced by Gulf of Mexico tidal fluctuations and Suwannee River flooding (measured as river stage). Quite clearly, shifting tides in the Gulf and significant Suwannee flood events are two major factors that can complicate the precise measurement of discharge at Manatee Spring. Both factors, whether individually or in combination, can significantly influence the velocity of groundwater discharge at Manatee Spring. Hence they are critical to the discussion of water quantity at Manatee.

During periods of low flow along the Suwannee River, falling tides have little effect on the discharge of Manatee Spring; the spring essentially flows unconstrained. When tides are rising, however, they can significantly affect Manatee discharge by decreasing spring flow and increasing the probability of small-scale back flooding in associated floodplains (Light et al. 2002). Back flooding is especially important ecologically in floodplain wetland communities such as those associated with the spring-run at Manatee.

Based on overall discharge, the Suwannee River is the second largest river in Florida (Berndt et al. 1998). Other than the Suwannee Sill water control structure, which is located where the Suwannee exits the headwaters of the Okefenokee Swamp, there are no dams along the entire length of the river and natural flood events are commonplace within the system (Garza and Mirti 2003). These floods are typical of river systems such as the Suwannee, and often occur in response to large scale surface water events (Pringle 1997; Diehl 2000; Garza and Mirti 2003).

In fact, the likelihood of the Suwannee flooding is directly proportional to the amount of rainfall within its basin. Typical high flows in the lower Suwannee River occur in March and April (Light et al. 2002). During significant flood events along the lower Suwannee, tides do not influence flow measurements taken at Manatee Springs State Park (Light et al. 2002).

River stage has been recorded on the Suwannee River since 1906, and it is important to understand that this 100-plus years of recordkeeping has provided water scientists with a unique dataset that has been used to determine historic flows at Manatee Spring (Verdi and Tomlinson 2009). During that period, water scientists have closely documented every major flood and drought that has affected the Suwannee River. From 1942 to 2013, 14 significant floods and 9 major droughts were recorded in north peninsular Florida (Verdi et al. 2006; Verdi and Tomlinson 2009). Three of the most extreme droughts in the Suwannee River Basin during this period occurred in 1954-1956, 1998-2002, and 2010-2012 (SRWMD 2014; Verdi et al. 2006). Numerous gauges at unique locations along the Suwannee track not only river stage, but discharge as well (USGS 2014; Verdi et al. 2006).

When the Suwannee floods, the high river stage affects spring-run tributaries (e.g., Manatee) along its reaches, gradually "pushing back" against the head pressure in the Floridan aquifer that causes springs to flow. As the Suwannee back-floods into the Manatee spring run during high tides or when river flooding occurs, river and spring waters begin to mix (Katz et al. 1999). The extent of mixing, as determined by monitoring of water clarity in springs, can be a helpful tool in documenting changes in groundwater discharge in spring systems (Anastasiou 2006; unpublished data in files at District 2 office, DRP). Marked changes in water clarity can be observed within the Manatee spring run depending on factors such as current clarity of the Suwannee River (i.e., tannic or clear), tidal influences, and height of river stage. Partial or complete brownouts of the Manatee spring system may result. A complete brownout is considered to have occurred when tannic river water covers the entire spring-run and headspring, with water clarity reduced to less than 4 feet of visibility. If the surface water pressure exceeds the groundwater head pressure, the springs at Manatee may even reverse flow and function as "siphons", or inflow points into the Upper Floridan aquifer (Gulley et al. 2011). In that respect, Manatee can act as an estavelle, a type of spring whose fluctuations in discharge reflect a direct relationship between groundwater potential and river stage (Copeland 2003).

The park staff has documented all complete brownouts at Manatee since March 2003, but sporadic spring assessments (i.e., from photographs or qualitative assessments by staff or cave divers) extend the record back to 1973 (unpublished data in files at District 2 office, DRP; Exley 1994). During the period from 1973 to 2013, there were at least 21 complete brownout events at the Manatee headspring, with an occurrence rate at just over 8 percent of the time. In comparison, during that same time period, Fanning Spring's brownout occurrence rate was nearly 3 times greater than Manatee's (20 percent with at least 53 complete brownouts). This illustrates that the trend at Manatee is for brownouts to be of much shorter duration with significantly less chance of flow reversal than occurs at Fanning, even though both springs are considered to be estavelles. Flow reversals, however, do

occur at Manatee and have even been documented by park staff twice in the past 5 years (unpublished data in files at District 2 office, DRP).

In April 2009, District 2 biologists and park staff implemented a more rigorous methodology for continuously tracking water quality/clarity in all District 2 springs. In the process, they coincidentally recorded the first flow reversal ever documented for Manatee Spring (unpublished data in files at District 2 office, DRP). The characteristics and timing of this flow reversal, during which tannic waters of the Suwannee River poured into the main vent at Manatee, are noteworthy enough to deserve the brief description provided below.

Tannin stained waters of the Suwannee River began to siphon into the aquatic cave system at Manatee Spring sometime in early April 2009. By April 11, river water was observed channeling as far back into the cave system as Friedman Sink, approximately 2,000 feet from the headspring. On April 21, 2009, cave divers observed that tannic river water was still "barely flowing out" of Catfish Hotel about 500 feet from the headspring. A second flow reversal event was documented at Manatee Spring on July 2, 2012; this event was also witnessed by divers.

Comparison of corresponding stage readings at the Suwannee River gauge at Manatee (i.e., USGS Station #02323566) and the Fanning Springs (Wilcox) gauge (i.e., USGS Station #02323500) reveals an interesting correlation between the gauges that may help indicate when flow reversals have occurred in the past. According to the SRWMD, the location of the Wilcox gauge at the mouth of the Fanning Spring's spring run allows river levels at both Fanning and Manatee springs to be determined (SRWMD 2005). Records of the Suwannee River stage at the Wilcox gauge were first obtained in October 1930, while data collection at the Manatee gauge began in April 1982. Review of datasets from both river gauges in combination has allowed water scientists to estimate the number of flow reversals that have taken place at the two spring systems over the past 70 years. A conservative estimate based on all available data from 1942 through 2013 is that Manatee Spring has probably reversed its flow as many as 12 times and Fanning as many as 53 times during that period.

River stage data alone, however, is insufficient in determining the occurrence of flow reversals at Manatee. The highest stage recorded at the Manatee gauge during the 2009 Manatee flow reversal was 10.45 feet, with a corresponding stage of 14.22 feet measured at the Wilcox gauge. In contrast, the maximum stage at the Wilcox gauge during the 2012 Manatee flow reversal was 9.09 feet, more than 5 feet below the stage recorded in the 2009 reversal. Apparently, the head pressure at Manatee Spring was insufficient to prevent flow reversal during the lower flood stage of 2012, but adequate during the higher flood stage of 2009. It seems likely that flow reversal would have also occurred at Manatee Spring during the exceptional 100-year flood of 1973 when the Wilcox gauge recorded a maximum stage of 18.03 feet. But cave diving notes from Scheck Exley in that year clearly documented that Manatee's aquatic caves were not being affected by the tanninstained waters of the Suwannee River (Exley 1994). However, a prolonged period of complete brownout (estimated at 36 days) probably did occur at Manatee in

response to the very high stage recorded on the Suwannee at that time. Regardless of recent happenings, flow reversals at Manatee during significant Suwannee floods prior to 1973 do not appear to have occurred at any point other than the record 1948 event when the river stage at Wilcox exceeded 21 feet.

Whether the evidence indicates that fluctuations in groundwater supply are natural (i.e., due to Atlantic multi-decadal oscillation) or anthropogenic (i.e., due to water supply withdrawals) is still unclear (Kelly 2004; Williams et al. 2011). Nonetheless, many water managers worry about the unsustainable depletion of groundwater resources in the Floridan aquifer (Bush and Johnston, 1988; Grubbs and Crandal 2007; Copeland et al. 2011). Concerns over decreased water supplies heightened during the recent droughts of 1998-2002 and 2010-2012, as water scientists documented significant declines in spring discharge at nearly all of Florida's first magnitude springs, including Manatee (Copeland et al. 2011; Pittman 2012).

When rainfall levels in the Manatee Springshed are high, the age of the groundwater discharging from the spring is relatively young because of rapid infiltration of the aquifer by surface water and its speedy transport through the extensive conduit system in the basin. The thin freshwater lens that constitutes the Floridan aquifer sits atop a larger mass of much denser saline water (Copeland et al. 2011). During periods of abundant rainfall when aquifer recharge exceeds spring discharge, this freshwater lens increases in size. On the other hand, during times of drought when there is less young surface water available to recharge the Floridan, groundwater levels decline and the lens decreases in size. With less recharge, groundwater head pressure decreases and spring discharge also declines. Consequently, older and deeper Floridan water eventually replaces the younger, fresher groundwater near the surface (Upchurch 1992; Katz 2004).

The discharge of Manatee Spring at base flow consists primarily of older groundwater ranging from 15 to 30 years in age (Katz et al. 1999). This older, deeper groundwater contains higher levels of limestone-based analytes (e.g., calcium, bicarbonate, etc.) than the younger, shallower upper Floridan or surficial aquifer because it has been in the aquifer longer. Water experts use these limestone-based analytes, as well as saline indicators such as chloride, strontium, and conductivity, as diagnostic tools to ascertain the presence of saltwater encroachment (Neuendorf et al. 2005). The significance of saltwater encroachment at Manatee Springs will be addressed in the water quality overview below.

Many water management experts acknowledge that the 2 most recent long-term droughts and increased consumptive use of groundwater combined have caused significant lowering of water tables and decreased spring flows statewide (Mirti 2001; Swihart 2011; Still 2010; Copeland et al. 2011). Water managers can now correlate specific regional drawdowns of the aquifer with shrinking springsheds and declining spring flows (Mirti 2001; Champion and Starks 2001; Grubbs and Crandall 2007; Grubbs 2011). Given the projected water supply needs for the area, the USGS predicts that groundwater levels throughout Florida, including those in the Manatee Springshed, will continue to decline (Sepulveda 2002).

The SRWMD is the state agency responsible for issuing water use permits in the Manatee-Fanning Springshed, and in so doing, it must ensure that proposed uses are in the public interest, which includes the conservation of fish and wildlife habitat and the protection of recreational values. Currently, Florida's water management districts are only required to derive an approximation of groundwater extraction yields (Fernald and Purdum 1998). Groundwater models are then used to determine sustainable yields for water supply (for a summary of all Florida models, see Schneider et al. 2008). Numerous water scientists now suggest that Florida can no longer rely on estimation techniques to monitor groundwater extraction, especially for agricultural purposes, and they recommend that all freshwater consumptive use of the Floridan aquifer be accurately tracked (Kincaid 2011; Gao et al. 2007).

In 2005, the SRWMD completed its first ever Minimum Flows and Levels (MFL) guidance document for the Lower Suwannee River Basin, including Manatee and Fanning springs (SRWMD 2005). This MFL document recommended that for Manatee Spring to function adequately as a critical thermal refuge for Florida manatees (*Trichechus manatus latirostris*), spring discharge between November 1 and April 30 should not fall below 130 cfs.

## Water Quality

The two primary water quality issues at Manatee Springs are local/regional groundwater contamination and a corresponding significant decline in ecological health of the springs and spring-run stream. A vast amount of water quality data is available for Manatee Spring (SRWMD 2014; Hornsby and Ceryak 1998; Scott et al. 2004; USGS 2014). Many water management agencies collect, store, and manage hydrological information that is accessible to all through a variety of web-based databases (USGS 2014; SRWMD 2014; FDEP 2014b; FDEP 2014c).

The unconfined nature of the Floridan aquifer in the Manatee region makes it highly vulnerable to pollution from contaminants that may funnel through numerous karst features directly into the groundwater below (Cichon et al. 2004). The porous soils and multiple conduits and fractures in karst environments allow pollutants to move rapidly from the surface and into underground caverns and spring systems (Harden et al. 2008). Any deterioration of groundwater quality within the Manatee Springshed could ultimately threaten sensitive water resources within Manatee Springs State Park. Significant sources of groundwater contamination in the Manatee Springshed are fertilizers, animal waste, domestic waste water, and standard septic systems (Hallas and Magley 2008; Harrington et al. 2010).

Conventional septic systems are the most widespread method of wastewater disposal in the Suwannee River Basin (FDEP 2001). Relative to other sources of surface contaminants in the basin such as fertilizers, septic systems may contribute a smaller percentage of nutrient pollution. However, if onsite sewage treatment and disposal systems (OSTDSs) happen to be located near a spring, the percentage of nutrient pollution increases significantly (FDEP 2001; Harden et al. 2008).

State and federal authorities have determined that the use of OSTDSs in karst environments is of significant concern because it contributes to groundwater quality

problems (EPA 2006). For more than a decade, research efforts throughout the state have continuously monitored and evaluated the effectiveness of OSTDSs within karst environments, including at Manatee Springs State Park (Roeder 2004; Roeder et al. 2005; Chanton 2009). Two of Manatee's wastewater treatment systems, located at the two campground facilities in the park, Hickory and Magnolia, were included in this research. Both facilities are located in proximity to the main spring as well as near prominent karst features, and both lie above the mapped aquatic cave system (Harden et al. 2008). Subsequent to initiation of the OSTDS research in 2000, the DRP has upgraded the campground septic systems using advanced treatment technologies, with a major emphasis on improving system performance and efficiency. Currently, there are several additional standard septic systems in the park that have not yet been upgraded to advanced treatment, including staff residences and administrative offices.

Surface water runoff from significant rainfall events may also be a source of groundwater pollution in the park. Wherever storm water runoff is concentrated in the park, staff will follow best management practices in encouraging the growth of groundcover vegetation and capturing runoff from impervious surfaces via swales that divert flow away from sensitive aquatic resources.

One historic source of storm water runoff that was mitigated successfully in the past decade is the old boat ramp located on the south side of the spring run just downstream from the designated swimming area at the headspring. Portions of the impervious paved road above the boat ramp were removed and the area restored using broad-based, vegetated dips and water bars to help disperse surface runoff and divert it away from the spring run into adjacent wooded areas.

Hickory Camping Loop has long been a major water quality concern because of its proximity to two prominent sinkholes. This campground was designed and constructed long ago with little consideration given to treatment or attenuation of storm water runoff. Runoff from the campground access road and from many of the campsites has historically flowed directly into Catfish Sink and Sue Sink, both hydraulically connected to the main spring. The DRP has attempted to redirect runoff by building up the campsites and closing a couple of campsites adjacent to the sinks. The closed sites may need additional revegetation. The natural topography of the area and the proximity of the road and campsites to the sinks make it very challenging to achieve effective control of the situation.

The Manatee Springshed contains numerous nonpoint sources of groundwater pollution located outside the park. Rural agriculture, primarily consisting of row crops and dairies, is the predominant land use in the springshed (SRWMD 2005). Levy County and Gilchrist County, both ranked among the highest in the state in silage corn production, use more than 5,700 tons of nitrogen fertilizer per year combined (Obreza and Means 2006). Nine dairies are located within the Manatee-Fanning Springshed, six of which are large enough to require industrial wastewater permits.

Scientists conducting nitrogen-15 isotope research at Manatee Spring have confirmed that heavy fertilizer use and the numerous large dairy operations in the region are the primary sources of the inorganic/organic nitrogen contamination of groundwater in the Manatee Springshed (Katz et al. 1999; Albertin et al. 2007). Nitrate levels in the Floridan aquifer in north Florida have increased by an order of magnitude or more over the past 50 years (Cohen et al. 2007; Upchurch et al. 2007). Human activity, especially the use of inorganic fertilizer, has long been the leading cause of this nutrient enrichment. The small city of Chiefland in the Manatee Springshed has an equally critical influence on water quality in the park.

For the past 25 years, water managers have monitored groundwater quality and levels in numerous wells throughout the state. In the Manatee-Fanning Springshed alone, more than 250 different wells are tracked for changes in groundwater quality (FDEP 2014c). Some of these wells are monitored specifically to document changes associated with known contamination sites (Maddox et al. 1998). Of 188 wells in the Manatee Springshed for which nitrate data was available, more than 57 percent had nitrate concentrations higher than 1 milligram per liter (mg/L), and over 5 percent had nitrate concentrations higher than the 10 mg/L groundwater standard (Harrington and Wang 2011). The highest nitrate concentration measured in a well within the Manatee Springshed was 62 mg/L. Naturally occurring background levels for nitrates in groundwater should be less than 0.01 mg/L (Cohen et al. 2007).

There are 8 sewage treatment facilities in the Manatee region that discharge treated wastewater indirectly to groundwater via spray fields or settling ponds. The two largest facilities are in Chiefland, which produces 0.475 million gallons per day (mgd), and in Trenton, which produces 0.20 mgd. In the Manatee-Fanning Springshed there are at least 13 waste cleanup sites equipped with monitoring wells, and 100 other wells are used for monitoring of aquifer contamination (FDEP 2014c). An additional 50 monitoring wells in the region provide background data about the Upper Floridan aquifer. The FDEP, in cooperation with the SRWMD, conducts long-term trend analyses on some of these groundwater wells. There is also a permanent surface water site, Station #MAN 010C1, located at Manatee Spring on the Suwannee River. This station is part of the Temporal Variability Network program (FDEP 2014d; Jenkins et al. 2010).

From 2000 to 2006, quarterly monitoring of surface water quality took place at 18 important springs in Florida, including Manatee Spring (FDEP 2008). Reports from this monitoring work, referred to as Ecosummary, contain quarterly ecosystem health assessments. During the 6-year Ecosummary monitoring period, nitratenitrite levels were consistently high at Manatee Springs, ranging from 1.3 to 3.6 mg/L (Harrington and Wang 2011).

Unfortunately, elevated groundwater nutrients have contributed to significant declines in the ecological health of spring systems throughout Florida, including Manatee (Jones et al. 1996; Munch et al. 2006; Cohen et al. 2007; Albertin et al. 2007; Wetland Solutions Inc. 2010). Studies suggest that the visible presence of nuisance algal biomass in a spring ecosystem is an indicator of an imbalanced distribution of aquatic flora (i.e., Rule 62-302.500 (48) (b) F.A.C.). The United

States Environmental Protection Agency (EPA) states that water bodies with periphyton levels exceeding 150 mg/m² may be biologically impaired and may experience a decline in ecosystem health. There is now widespread recognition that periphyton levels, in response to nutrient enrichment, are increasing in nearly all of Florida's springs, and that this is a symptom of the declining ecological health of springs (Kolasa and Pickett 1992; Hornsby et al. 2000; Stevenson et al. 2007; Brown et al. 2008). The most notable evidence of the ecological decline of Manatee Spring was its dramatic shift in the 1980s and 1990s from a healthy ecosystem in which submerged aquatic vegetation (SAV) was dominant to the situation in 2014 in which algae had become dominant and SAV was almost absent.

Historical narratives and photographic records of Manatee Spring illustrate that a high diversity of SAV (at least 10 species) once densely covered large areas of the spring bottom (unpublished data in files at District 2 office, DRP and various sources). At one time, the tape grasses *Vallisneria* and *Sagittaria*, and a fanwort, *Cabomba*, once dominated the entire Manatee spring run. In 1956, Manatee Springs was characterized as a healthy, hard mineral freshwater system containing both algal and SAV components (Whitford 1956). It is noteworthy that during that time a diverse assemblage of "attached" and "unattached" algae comprised more than 50 percent of the aquatic plant growth at Manatee Spring (Whitford 1956). In other words, a healthy Manatee Spring ecosystem should include a rich diversity of SAV balanced with a biologically diverse assemblage of algae and microscopic diatoms. Subsequent documentation of the SAV community at Manatee indicates that the spring ecosystem remained intact and healthy through 1975 (Rosenau et al. 1977; unpublished photographic records in District 2 files, DRP; Hinkle 2009).

The first major impact to Manatee's SAV occurred during the period from 1975-1985 when the park documented a significant shift in SAV cover in the spring and spring run from predominantly native SAV to SAV dominated by hydrilla (*Hydrilla verticillata*), a non-native accidently introduced from South America. Large scale restoration efforts, including intensive chemical and mechanical treatments, were employed in the Manatee Spring system from 1985-1998 in an attempt to control hydrilla and reset the SAV diversity back to historic conditions (Hinkle 2009). Unfortunately, there were unavoidable events that occurred simultaneously with the restoration efforts. The Suwannee River experienced major flooding, which caused extended brownouts of the spring run, and Florida manatees visited the spring in significantly higher numbers, which resulted in greatly elevated grazing pressure on the SAV. Both phenomena severely hampered restoration efforts and restricted the regrowth of native SAV in the spring run.

From 1990-2004, DRP staff monitored SAV semiannually within the spring-run stream (unpublished data in files at District 2 office, DRP), measuring vegetative cover along several transects spanning the spring run that were set up by DRP between the headspring and the Suwannee River. The earliest known SAV map for Manatee was produced in 1989 (Hinkle 2009).

In 2001, the park and the Florida Fish and Wildlife Conservation Commission (FWC) initiated a new experimental restoration technique to re-vegetate SAV in the

Manatee system (Smith and Mezich 2004). This novel technique used exclusion cages to isolate newly planted SAV from manatee grazing, with the idea that this would allow SAV roots ample space to grow undisturbed. Unfortunately, flooding of the Suwannee River in 2003 once again damaged all SAV in the spring run before the success of the technique could be evaluated. In the spring of 2003, SAV (limited to 3 species) covered only one percent of the entire Manatee Spring/spring-run bottom (Kurtz et al. 2003). Since the 2003 mapping, there have been no substantial positive changes to the SAV component at Manatee.

Water managers continue to debate the causes of the dramatic ecological shift at Manatee from the highly diverse, SAV/algae-dominated system of the 1960s to the minimally diverse, benthic algae monoculture prevalent today. Nevertheless, it should be apparent that the ecological health of the ecosystem is in marked decline (Harrington and Wang 2011; Copeland et al. 2011).

Scientists state that water quantity variables such as spring discharge velocity and water quality variables such as nitrate concentration are necessary parameters for understanding trends in the health of groundwater resources (Brown et al. 2008). Springs are supposed to be considered excellent indicators of changes in groundwater quantity and quality over time. Indeed, Florida's springs have proven to act as the proverbial "canary in the coal mine," giving us early warning about declines in health of the Floridan aquifer. The quality of spring water is extremely dependent on spring flow rates and groundwater levels, and it is very sensitive to changes in those parameters (Copeland et al. 2011; Wetland Solutions Inc. 2010). Even early researchers in the ecology of spring systems realized that the velocity of spring discharge is one of the most important factors in maintaining healthy, diverse spring ecosystems (Odum et al. 1953; Whitford 1956).

A recent statewide analysis of water quantity and quality variables compared groundwater and spring water parameters from 1991 to 2003 (Copeland et al. 2011). Specifically, during that period, analysis of rock-matrix and saline analytes indicated that the Floridan's freshwater "lens" had decreased significantly in volume and that significant saltwater encroachment had occurred throughout most of the state (Copeland et al. 2011). Coastal springs such as Manatee also experienced lateral saline encroachment (Marella and Berndt 2005; Hydrogeologic Inc. 2011). The major conclusion was that the drought of 1999-2001 had precipitated significant negative health trends in all spring systems in the state, including Manatee, because of lowered groundwater levels, significant saline encroachment, and simultaneous increases in groundwater use during one of Florida's worst droughts on record (Verdi et al. 2006).

In 1996, the FDEP initiated a formal statewide program for monitoring surface waters and groundwater, including those within the Lower Suwannee River Basin (Maddox et al. 1992; FDEP 2009). This Integrated Water Resource Monitoring Program (IWRMP) took a comprehensive watershed approach based on natural hydrologic units. The 52 hydrologic basins in Florida were placed on a 5-year rotating schedule, which allows water resource issues to be addressed at different geographic scales (Livingston 2003). In addition, the IWRMP assigned a water body

identification number (WBID) to each water body; the WBID for Manatee Spring is 3422R. This watershed approach provides a framework for implementing Total Maximum Daily Load (TMDL) requirements that will attempt to restore and protect water bodies that have been declared impaired (Clark and DeBusk 2008).

According to FDEP basin status and water quality reports for north Florida, several springs, including Manatee, as well as sections of the Lower Suwannee River Basin, all became potentially impaired water bodies in 2003 because of excessive nutrients, total coliform bacteria, high mercury levels, or low dissolved oxygen (FDEP 2001; FDEP 2003). Based on the Impaired Waters Rule (IWR), the EPA in 2003 verified that those water bodies were impaired, which meant that their surface water quality did not meet applicable state water quality standards as pursuant to the IWR in Chapter 62-303 Florida Administrative Code. This designation triggered a long chain of mandatory requirements that Florida would have to accomplish to achieve compliance with EPA regulations concerning polluted water bodies. For Manatee Springs, the compliance process started in 2008 with the assignment of a TMDL (Hallas and Magley 2008) and the initiation of a Basin Management Action Planning (BMAP). As of 2012, the Lower and Middle Suwannee River basins had no targeted BMAP requirements despite the fact that certain land uses in the region still contributed significant nutrient loads to the Floridan aquifer (Maddox et al. 1998; Copeland et al. 1999; Silvanima et al. 2008).

## **Natural Communities**

This section of the management plan describes and assesses each of the natural communities found in the state park. It also describes the desired future condition (DFC) of each natural community and identifies the actions that will be required to bring the community to its desired future condition. Specific objectives and actions for natural community management, exotic species management, and imperiled species management [and population restoration] are discussed in the Resource Management Program section of this component.

The system of classifying natural communities employed in this plan was developed by the Florida Natural Areas Inventory (FNAI) in 2010. The premise of this system is that physical factors such as climate, geology, soil, hydrology, and fire frequency generally determine the species composition of an area, and that areas that are similar with respect to those factors will tend to have natural communities with similar species compositions. Obvious differences in species composition can occur, however, despite similar physical conditions. In other instances, physical factors are substantially different, yet the species compositions are quite similar. For example, coastal strand and scrub--two communities with similar species compositions--generally have quite different climatic environments, and these necessitate different management programs. Some physical influences, such as fire frequency, may vary from FNAI's descriptions for certain natural communities in this plan.

When a natural community within a park reaches the desired future condition, it is considered to be in a "maintenance condition." Required actions for sustaining a community's maintenance condition may include; maintaining optimal fire return

intervals for fire dependent communities, ongoing control of non-native plant and animal species, maintaining natural hydrological functions (including historic water flows and water quality), preserving a community's biodiversity and vegetative structure, protecting viable populations of plant and animal species (including those that are imperiled or endemic), and preserving intact ecotones that link natural communities across the landscape.

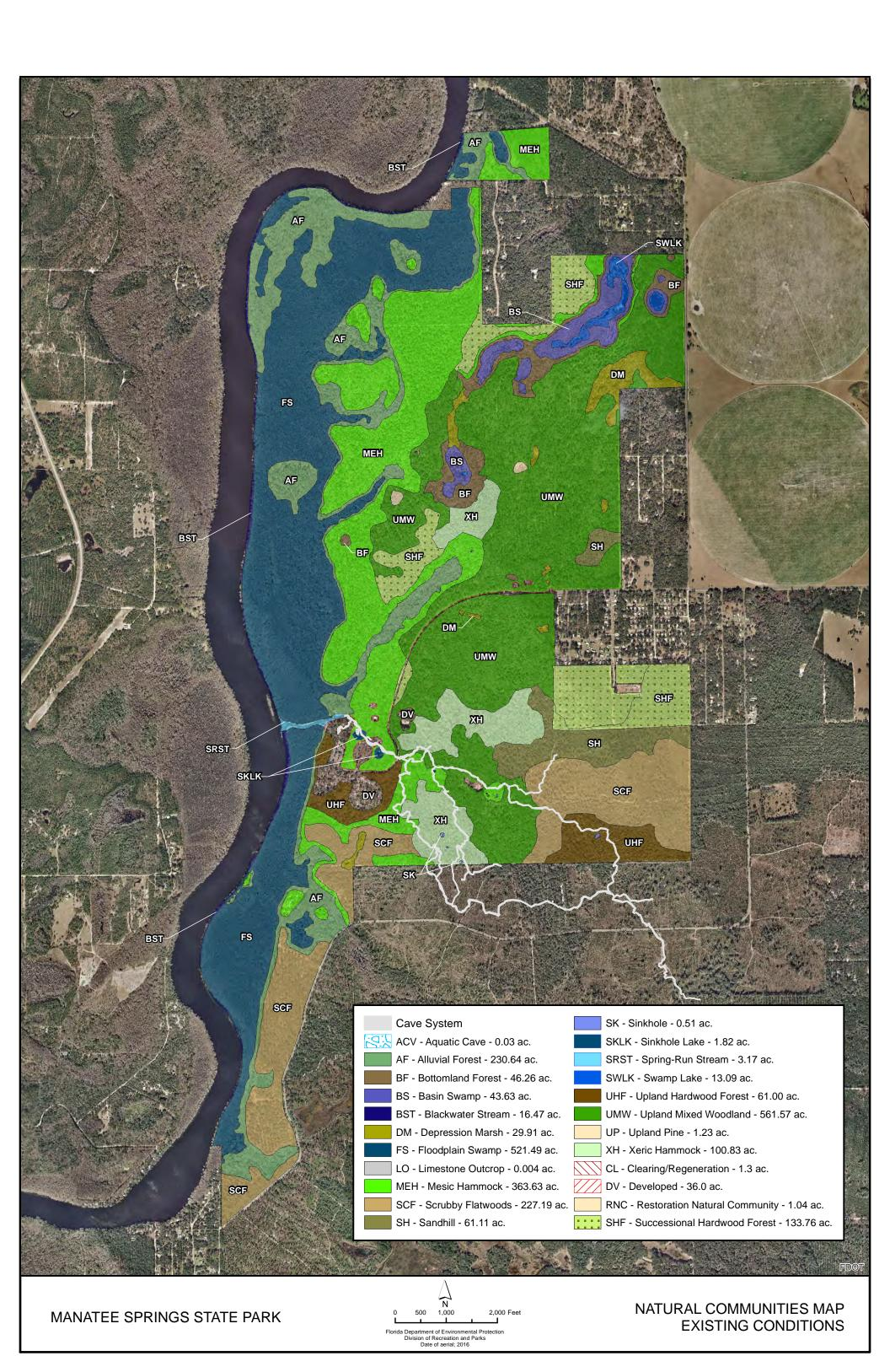
The park contains 19 distinct natural communities as well as 5 altered landcover types (see Natural Communities Map) A list of plants and animals known to occur in the park is contained in Addendum 5.

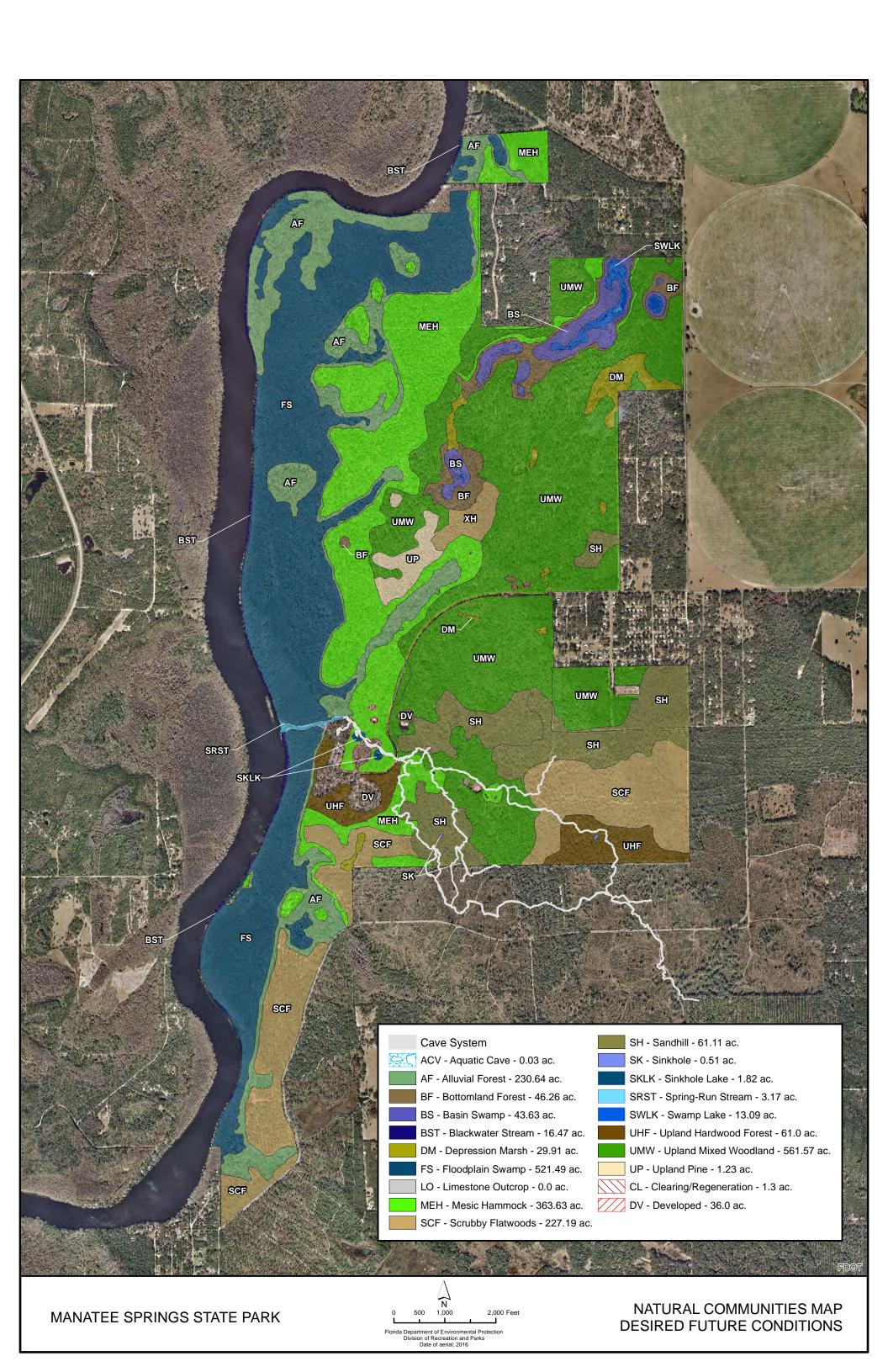
# **Limestone Outcrop**

Desired Future Condition: Limestone outcrops are associated with karst topography and are often found within other features such as sinkholes or as isolated features within mesic hammocks and upland hardwood forests. Various ferns, mosses, and smaller herbs typically grow on the limestone surface or in crevices. Characteristic species on north Florida outcrops will include partridgeberry (*Mitchella repens*), brittle maidenhair fern (*Adiantum tenerum*), netted chain fern (*Woodwardia areolata*), jack-in-the-pulpit (*Arisaema triphyllum*), southern shield fern (*Thelypteris kunthii*), and various species of panicgrass (*Panicum* spp.). Other rare fern species may also occur on limestone outcrops.

Description and assessment: Only a few small limestone outcrops, all associated with sinkholes, are currently known to occur within the park. None are located on a public trail, two are close to a service road over the cave system, and one is located far from any trail or road. No exotic plants are present on the outcrops at this time. At least one imperiled plant, angle pod (*Gonolobus suberosus*), has been observed growing on the outcrops, and other rare or imperiled plant species may occur there as well. This community is in good condition.

General management measures: Management of limestone outcrops will mainly entail protection from disturbances such as human intrusion, feral hog rooting, and exotic plant invasion. The known outcrops in the park are within sinkholes that are relatively inaccessible to the public. If additional limestone outcrops are found, the park will take measures to prevent degradation by runoff and erosion, particularly near existing trails or roadways. Personnel involved in the control of exotic plants in sinkholes and upland hardwood or bottomland forests should consider it likely that limestone outcrops or boulders harboring rare plants are nearby, and should minimize ground disturbance and overspray of herbicide as much as possible. Limestone outcrops discovered in the future will be mapped and surveyed for imperiled plant species.





#### Mesic Hammock

Desired future condition: Mesic hammock is a well-developed evergreen hardwood and/or palm forest which can occur, with variation, through much of peninsular Florida. The often dense canopy will typically be dominated by live oak (Quercus virginiana) with cabbage palm (Sabal palmetto) mixed into the understory. Southern magnolia (Magnolia grandiflora) and pignut hickory (Carya glabra) can be common components in the subcanopy as well. The shrubby understory may be dense or open, tall or short, and will typically be composed of saw palmetto (Serenoa repens), beautyberry (Callicarpa americana), American holly (Ilex opaca), hog plum (Ximenia americana) and sparkleberry (Vaccinium arboreum). The groundcover may be sparse and patchy but generally contains panicgrasses (Panicum spp.), switchgrass (Panicum virgatum), sedges, as well as various ferns and forbs. Vines and epiphytes will be abundant on live oaks and cabbage palms and other subcanopy trees. Mesic hammocks will generally contain sandy soils with some organic materials mixed in, and there may have a thick layer of leaf litter at the surface. Mesic hammocks will rarely be inundated and are not considered to be fire-adapted communities; in most cases, they are naturally shielded from fire.

Description and assessment: Mesic hammock at Manatee Springs occurs primarily in the ecotone between wetland and upland natural communities. A typical example would be the strip of mesic hammock that separates upland mixed woodland from bottomland forest, alluvial forest, or floodplain swamp along the Suwannee River. Mesic hammock also occurs in isolated islands in the floodplain swamp associated with the Suwannee River and in small areas of natural river levee.

Dominant canopy species include laurel oak, water oak (*Quercus nigra*), southern magnolia, pignut hickory, and live oak. Common understory species may include saw palmetto, ranging in density from moderate to high, coastalplain staggerbush (*Lyonia fruticosa*), sparkleberry, highbush blueberry (*Vaccinium corymbosum*), American holly, wild olive (*Cartrema americana*) and horse sugar (*Symplocos tinctoria*). Very little cabbage palm is present. Groundcover is very sparse.

Areas of younger mesic hammock may be difficult to distinguish from successional hardwood forest that has developed because of fire exclusion and logging in the upland mixed woodland community. Canopy pines in the mesic hammock, however, are usually infrequent, and they typically are loblollies, not the remnant longleaf pine survivors that might be expected in fire-excluded upland mixed woodland or upland pine communities. Laurel oak, water oak, and sweetgum (*Liquidambar styraciflua*), generally 25-35 years in age, and dense to moderately dense saw palmetto are the dominant species in young mesic hammock. The mesic hammock at Manatee Springs is in good condition.

General management measures: Little active management of mesic hammock is required beyond control of feral hog populations and periodic surveys for and treatment of invasive exotic plants. Management measures will be minimal except for ensuring that prescribed fires in adjacent pyrogenic communities penetrate sufficiently to keep volunteer loblolly pine seedlings thinned to natural background levels.

#### Sandhill

Desired Future Condition: The dominant tree in north Florida sandhills will be longleaf pine (Pinus palustris). Herbaceous cover will be very dense (80 percent or greater) and low in stature (less than 3 feet in height). Native grasses will typically dominate the groundcover. Most of the plant diversity will be in the herbaceous layer, which may contain three-awns (Aristida spp.), pineywoods dropseed (Sporobolus junceus), lopsided Indian grass (Sorghastrum secundum), bluestems (Andropogon spp.) and little bluestem (Schizachyrium scoparium). In addition to characteristic groundcover species and longleaf pines, the sandhill community will contain scattered individual trees, clumps, or ridges of onsite oak species such as turkey oaks (Quercus laevis), sand post oak (Quercus margaretta), blue-jack oak (Quercus incana), and possibly myrtle oak (Quercus myrtifolia). In old-growth conditions, sand post oaks will commonly be 150-200 years old, and some turkey oaks will be more than 100 years old. The optimal fire return interval for this community is 2-3 years.

Description and assessment: Dominant canopy species in the Manatee Springs sandhill community include longleaf pine, turkey oak, sand post oak, and sand live oak (Quercus geminata), with occasional southern red oak (Quercus falcate) present. The understory consists of younger individuals of the same species, supplemented by a thick layer of myrtle oak. Sparkleberry (Vaccinium arboreum) and deerberry (Vaccinium stamineum) are representative shrubs, and saw palmetto (Serenoa repens) is very prevalent. The groundcover is very suppressed due to insufficient fire, and wiregrass and pineywoods dropseed are almost absent from the sparse herbaceous groundcover. Bracken fern is present. At Manatee Springs, the sandhill community often grades into upland mixed woodland or scrubby flatwoods. While the dominance of turkey oaks over southern red oaks typically defines the boundary between sandhill and adjacent upland pine or upland mixed woodland communities at Manatee Springs, this division is often indistinct and confusing due to the years of fire suppression before 2001 and the scarcity of wiregrass and other herbaceous species. The sandhill at Manatee Springs is in poor condition due to the encroachment of sand live oak and a history of insufficient fire.

General management measures: Off-site hardwoods, in particular sand live oak, dominate some of the sandhills that have experienced long-term fire exclusion. These areas do have many adult longleaf pines present, although some areas may need additional longleaf in the future. Hardwood reduction is needed to release suppressed herbaceous species, reduce competition with adult longleaf, and encourage continued longleaf pine recruitment. Along the management zone edges, selected sand live oaks will need to be mechanically removed and chemically treated. In the zone interiors, chemical or mechanical treatment of sand live oaks will enhance the effect of prescribed fire. Regular fire in a 2- to 3-year fire return interval is needed.

#### **Scrubby Flatwoods**

Desired future condition: The dominant tree species in north Florida will usually be longleaf pine (*Pinus palustris*). Sand pines (*Pinus clausa*) will be absent. A diverse shrubby understory will be characteristic, and often there will be scattered patches

of bare white sand. A scrub-type oak "canopy" will vary in height from 3 – 8 feet and there will be a variety of oak age classes/heights across the landscape. Dominant shrubs will include sand live oak (*Quercus geminata*), myrtle oak (*Quercus myrtifolia*), Chapman's oak (*Quercus chapmanii*), saw palmetto (*Serenoa repens*), rusty staggerbush (*Lyonia ferruginea*), and tarflower (*Bejaria racemosa*). Cover by herbaceous species will often be well below 40 percent. The Optimal Fire Return Interval for this community is regionally variable, but areas may be burned as frequently as every 3-5 years when burn prescriptions are designed to achieve a mosaic of burned and unburned areas.

Description and assessment: The largest areas of scrubby flatwoods community at Manatee Springs occur in the southeast part of the park and within the Mead-Scott tract to the southwest. In many areas of the park, the boundaries between scrubby flatwoods and other upland communities such as sandhill and upland pine can be difficult to distinguish. This is in part due to past fire suppression, logging, and other human impacts.

According to a revised description of scrubby flatwoods published by FNAI in 2010, the shrub layer of that community consists of one or more species of scrub oak as well as a variety of other shrubs that are also found in mesic flatwoods. Sand live oak, myrtle oak, and Chapman's oak are the 3 scrub oaks that occur at Manatee Springs. Scattered turkey oak also may be a minor component. Other shrub species common in the park's scrubby flatwoods include saw palmetto, rusty staggerbush (*Lyonia ferruginea*), and coastalplain staggerbush (*Lyonia fruiticosa*). Carolina indigo (*Indigofera caroliniana*) is also common, although this plant is not restricted just to scrub habitats. Longleaf pine is present. In some areas, loblolly pine (*Pinus taeda*) has invaded. Sand pine is not a component of the scrubby flatwoods at Manatee Springs.

Scrubby flatwoods that contain this mix of scrub oaks occur in the southeast part of the park in zones 3A and 3B and within zones 5A, 5B and 5D in the Mead-Scott tract to the southwest. There are other areas of the park that now fit the new FNAI description of scrubby flatwoods but only contain one or 2 species of scrub oak. On the eastern edge of zone 1B is an area dominated by myrtle oak with a longleaf pine canopy. This may be sandhill that is being invaded by scrub oaks. Another very fire-suppressed area in the northeastern part of zone 2A may actually be scrubby flatwoods, but it is currently mapped as xeric hammock. This area has a closed canopy of sand live oaks, with some laurel oaks interspersed, and an understory of palmetto that grades into a myrtle oak, sand live oak, and longleaf pine area.

Prior to becoming part of Manatee Springs State Park, the scrubby flatwoods in the Mead-Scott tract were cleared and planted with slash pines at two separate times in the 1970s. Most of the tract was cleared and site-prepped with windrows and bedding in 1976-1977. Over most of the site, windrows still alternate with 4 or more rows of pines planted on raised beds. The area has been burned several times and a small outbreak of pine beetles has opened the canopy. Longleaf pines are absent from the canopy.

In the park's southeastern area of scrubby flatwoods, the scrub oaks have reached canopy size in areas. Because of the relatively extreme conditions under which these oaks will ignite and burn, these areas have not burned completely in many years. In some areas, high fuel buildup in the scrubby flatwoods has contributed to the mortality of adult longleaf pines after prescribed burns. Mechanical treatment of fuel concentrations in these areas will facilitate prescribed fire, resulting in more complete combustion and perhaps protecting adult longleaf pines as well.

The condition of the scrubby flatwoods at Manatee Springs ranges from poor to good, depending on the success of prescribed fires at penetrating the taller scrub oaks and top-killing canopy oaks. Some areas are deficient in longleaf pines. The area in zone 2A needs further investigation to delineate the ecotone and to determine if this area is actually fire-suppressed scrubby flatwoods.

General management measures: Restoration of overgrown scrubby flatwoods to a more characteristic condition through prescribed fire alone has proven difficult at Manatee Springs due to the height of the scrub oaks and the limited conditions under which the zones will burn well. To speed up the restoration process, it will be necessary to mechanically treat overgrown sites to lower the fuel structure and open the closed canopy before initiating prescribed burns. Some areas may need plantings of longleaf pines. Windrows in the Mead-Scott zones should be removed and longleaf pines need to be replanted. The preferred fire return interval for the scrubby flatwoods at Manatee Springs is 3-5 years.

#### **Sinkhole**

Desired future condition: Sinkholes are cylindrical or conical depressions with limestone or sand walls. Unlike sinkhole lakes, they do not contain standing water for long periods. Depending upon the age of the sinkhole, the vegetation of sandy sinkholes may form a well-developed forest that includes southern magnolia (Magnolia grandiflora), sweetgum (Liquidambar styraciflua), wax myrtle (Myrica cerifera), grape vines (Vitis spp.), Virginia creeper (Parthenocissus quinquefolia), water oak (Quercus nigra), and pignut hickory (Carya glabra). Sinkholes with vertical limestone walls, however, may be covered by a variety of mosses, liverworts, ferns, and small herbs. Sinkholes will generally have a very moist microclimate due to seepage along the slopes and buffering provided by a lower elevation and a tree canopy. The desired future condition can be attained by limiting unnatural erosion and protecting the microclimate from disturbance.

Description and assessment: Sinkholes and depressions are numerous at Manatee Springs. They range in nature from shallow depressions to deep chimneys. Several sinkholes and depressions in the park are superimposed over the subterranean cave system through which groundwater flows to the headspring (see Aquatic Cave section below for additional information). The slope-sided sinkholes contain mature vegetation typical of the surrounding natural communities. In general, they do not contain exposed limestone. Some sinkholes remain dry year-round, while others may hold water for a period of time after heavy rainfall events. Most of the park's sinkholes are in excellent condition, although some are being impacted by feral hogs.

General management measures: Sinkhole management must emphasize protection of resources. Edges of sinkholes should be protected from disturbance, particularly that caused by feral hogs. Public access to sinkholes in general should be limited, and there should be no authorized access to the more sensitive sinkhole sites. Regular monitoring of sinkholes for the presence of invasive plants and animals will be necessary.

## **Upland Hardwood Forest**

Desired future condition: The variant, dry upland hardwood forest, occurs at Manatee Springs. This is a drier, more evergreen forest that is dominated by laurel oak (*Quercus laurifolia*) but also includes live oak (*Quercus virginiana*), pignut hickory (*Carya glabra*), southern magnolia (*Magnolia grandiflora*), wild olive (*Catrema americana*) and sparkleberry (*Vaccinium arboreum*). This community can be difficult to distinguish from mesic hammock.

Description and assessment: Two forms of upland hardwood forest occur at Manatee Springs. The more mesic form occurs around the Magnolia 1 and 2 campgrounds. Pignut hickory, southern magnolia, basswood (*Tilia americana*), sweetgum (*Liquidambar styraciflua*), laurel oak, live oak and bluff oak (*Quercus austrina*) are present. The dry upland hardwood forest variant occurs at the southeast end of of the park, south of the scrubby flatwoods. Surveys in the mid-1800s described this community as scrub hammock with oak. It is currently in good condition.

General management measures: Additional campsites and an upgraded septic system were added to the Magnolia 1 campground in 2015. The resulting disturbed areas in the mesic variant of the upland hardwood forest need to be replanted with species originally found on the site. Plants need to be protected from foot traffic until they are well established. Little active management of the dry upland hardwood forest at the southeastern end of the park is required beyond control of feral hog populations and periodic surveys for and treatment of invasive exotic plants. Management measures will be minimal. Prescribed fires in adjacent pyrogenic communities will be allowed to naturally extinguish as they encounter this community.

# **Upland Mixed Woodland**

Desired future condition: Dominant tree species will include longleaf pine (Pinus palustris), southern red oak (Quercus falcata), sand post oak (Quercus margaretta), and mockernut hickory (Carya tomentosa). Hardwood tree species will frequently be dominant or co-dominant with pines. Flowering dogwood (Cornus florida) may be present. Other subcanopy species may include sparkleberry (Vaccinium arboreum). Percent herbaceous cover will be comparable to sandhill and reach about 3-4 feet in height during spring and summer. In some areas, grasses and forbs may reach heights of 6-8 feet or more during the fall due to blooming of taller grass such as silver plumegrass (Saccharum alopecuroides). The groundcover of this community will contain extensive amounts of blackseed needlegrass (Piptochaetium avenaceum), some woodoats (Chasmanthium laxum), and virtually no wiregrass. Cherokee bean (Erythrina herbacea) and early blue violet (Viola

palmata) will be common. Florida spiney-pod (*Matelea floridana*) and Florida mountainmint (*Pycnanthemum floridanum*) will also be present. In old growth conditions, oaks and hickories are commonly 150-200 years old. The Optimal Fire Return Interval for this community is 2-4 years, depending on adjacent natural communities.

Description and assessment: The upland mixed woodland community often serves as a transition zone between upland pine or sandhill and adjacent upland hardwood forest or mesic hammock. It is similar to upland pine in that it is fire-adapted, has longleaf pine as the dominant pine species, and has a strong presence of southern red oak and mockernut hickory in the canopy, along with scattered sand post oaks. Unlike the upland pine community, however, upland mixed woodland typically lacks wiregrass as a dominant groundcover, and the oaks and hickories may be codominant with the longleaf pines. Due to a history of past logging at Manatee Springs there are parts of this community that currently are dominated by loblolly pine rather than longleaf pine.

The groundcover of this community at Manatee Springs often contains extensive amounts of blackseed needlegrass, some woodoats, and essentially no wiregrass. Cherokee bean and early blue violet are common. Florida spiney-pod and Florida mountainmint occur here too. While this community is beginning to recover from years of fire suppression, it still needs prescribed fire on the shorter end of the fire return interval and some additional offsite hardwood treatment in selected areas.

Since this is a transitional community, upland mixed woodland is quite susceptible to succession to upland hardwood forest when there is a lack of fire. Because of its richer soils, it has often been converted to agriculture. Fortunately, such agricultural conversion was uncommon at Manatee Springs, although in limited areas there were small agricultural fields that dating back to at least the 1850s. The park contains some very good examples of upland mixed woodland, despite years of long-term fire suppression. Fortunately, the past decade of fire management has begun to reveal the true extent and nature of this community in the park.

There are still parts of this natural community that are quite fire-suppressed or lack longleaf pines. These areas need off-site hardwood removal, continued fire, and planting of longleaf pines. In some cases, the transition between upland mixed woodland and what was probably sandhill, scrubby flatwoods, or mesic hammock has been blurred due to the lack of fire.

Analysis of historical aerial photographs of the Manatee Springs area reveals that a decades-long exclusion of fire from most of this community has encouraged a gradual transformation from relatively open woodland to dense forest dominated by invasive off-site hardwoods. Those hardwoods have shaded out most of the herbaceous species. Sites that have reverted to such an extent may be considered to be in poor condition, or they have been reclassified as successional hardwood forest (as defined by FNAI), with the desired future condition being upland mixed woodland (see the Altered Landcover Types section that follows this Natural Communities section).

Chemical treatment of dense stands of off-site hardwoods will be critical to preparing overgrown upland mixed woodland sites for prescribed burning in very fire-suppressed sites. This will allow herbaceous species to begin recovering. Initial girdling efforts have concentrated on hardwood-invaded sites that happen to be adjacent to fair-to-good condition upland mixed woodlands. The DRP needs to target additional upland mixed woodland remnants for restoration work. The condition of upland mixed woodland ranges from very good to poor.

General management measures: Restoration and improvement of the upland mixed woodland community will entail the reintroduction of frequent fire (2-4 year return interval), the removal of off-site hardwood species, and planting of longleaf pines in some areas. The DRP will need to conduct additional field surveys to verify the historic extent of this community. Documentation of the distribution of remnant species will be needed as well. Details about restoration or improvement activities planned for upland mixed woodland sites at Manatee Springs are contained in the Resource Management Program section of this plan in various Goals and Objectives listed under the heading: Natural Communities Management.

## **Upland Pine**

Desired Future Condition: The dominant tree species will usually be longleaf pine (Pinus palustris). Herbaceous cover will be low growing and comparable to that in sandhills, but may have a higher density of understory shrubs and saplings. Mature hardwood trees will be scattered throughout, usually southern red oak (Quercus falcata), sand post oak (Quercus margaretta), mockernut hickory (Carya tomentosa) and flowering dogwood (Cornus florida). In old growth conditions, the oaks and hickories are commonly 150-200 years old. Wiregrass (Aristida stricta var. beyrichiana) will dominate the groundcover. Typical forbs will include narrowleaf silkgrass (Pityopsis graminifolia), bracken fern (Pteridium aquilinum), goldenrod (Solidago spp.), and squarehead (Tetragonotheca helianthoides). The Optimal Fire Return Interval for this community is 2-3 years.

Description and assessment: Upland pine typically functions as an ecotone between the sandhill community and upland mixed woodland. At Manatee Springs, it is likely that areas of upland pine occur in the matrix of upland mixed woodland at the park. However, these areas are not easily defined at this time. Broad expanses of characteristic upland pine species, particularly longleaf pine, southern red oak, and mockernut hickory, occur in the northern part of the park, but wiregrass is noticeably absent in these areas. Currently, much of this area is mapped as upland mixed woodland with a few areas mapped as upland pine. Both the communities are in a restoration phase at the park. Many areas still have off-site hardwoods such as laurel oak and sweetgum that need to be removed. Most of these areas also are dominated by loblolly pine (Pinus taeda) and lack longleaf pine. Evidence of human occupation by 19th century homesteaders in this habitat in several areas of the park is known from early maps and surveys. At the very least, the human occupation has resulted in the removal of longleaf pine for timber and the creation of some crop fields in the mid-1800s. With continued application of fire on a 2-4year return interval, the difference between upland pine and upland mixed

woodland communities may become more apparent. The condition of this community in the park is difficult to determine but probably ranges from poor to fair.

General management measures: Upland pine areas will require additional hardwood reduction to release suppressed herbaceous species and encourage longleaf pine recruitment. This will require some chemical treatment of off-site hardwoods, primarily laurel oaks. Other than that, the continued frequent use of prescribed fire (2-4 year return interval) in upland pine zones will be essential to maintaining community structure and ecological integrity. Once the marginal upland pine sites have been restored to a reasonably good condition, areas of former upland pine that have transformed into successional hardwood forest will be targeted for restoration as well. Longleaf pine will be planted in areas where loblolly pine currently dominates. Details about restoration or improvement activities planned for upland pine sites at Manatee Springs are contained in the Resource Management Program section of the plan in various Goals and Objectives listed under the heading: Natural Communities Management.

#### Xeric Hammock

Desired Future Condition: Xeric hammock is considered a late successional stage of scrub or sandhill that generally occurs in small isolated patches on excessively well drained soils. Areas mapped as xeric hammock at Manatee Springs have a desired future condition of sandhill or scrubby flatwoods depending on the location. See those headings for a description of the desired future condition of those communities. Vegetation in the existing xeric hammock is typically dominated by sand live oak (Quercus geminata), which creates a low closed canopy that provides shady conditions. Other characteristic plant species may include Chapman's oak (Quercus chapmanii) and laurel oak (Quercus laurifolia). Slash pine (Pinus elliottii) and longleaf pine (*Pinus palustris*) may be minor components. Understory species will usually include saw palmetto (Serenoa repens), fetterbush (Lyonia lucida), myrtle oak (Quercus myrtifolia), yaupon holly (Ilex vomitoria), Hercules' club (Zanthoxylum clava-herculis), and wild olive (Cartrema americana). A sparse groundcover of wiregrass (Aristida stricta var. beyrichiana) and other herbaceous species may exist, but typically will be absent. A continuous leaf litter layer may be present. Overgrown scrub or sandhill in need of fire and/or mechanical treatment should not be confused with true xeric hammock.

Description and assessment: Xeric hammock occurs in only a limited area at Manatee Springs. Its canopy is dominated by sand live oak, laurel oak, pignut hickory (Carya glabra) and wild olive. Depending on the origin of the xeric hammock, other species such as sand post oak (Quercus margaretta), turkey oak (Quercus laevis), or Chapman's oak may also be present. Understory species may include of sparkleberry (Vaccinium arboreum), deerberry (Vaccinium staminium), rusty staggerbush (Lyonia ferruginea), and saw palmetto. Xeric hammock at Manatee seems to have developed in localized settings in zones 2A, 3C, and 3E where there has been a long period of fire exclusion, possibly combined with logging of longleaf pines.

In zone 2A, the effects of fire exclusion may have been enhanced by the fire shadow created by a basin swamp to the north. The xeric hammock at Manatee is at an intermediate stage in development. Examination of 1949 aerials shows habitat that appears to be several different natural communities. In zones 3C and 3E the 1940s aerial shows what looks like sandhill where xeric hammock occurs today. This area currently has a closed canopy of sand live oak with mature longleaf pines emerging above it. In the portion of 2A currently mapped as xeric hammock the aerial photo shows a signature that appears to be scrubby flatwoods. While these habitats may be xeric hammock today, the desired future condition will be the historic community type, in this case probably sandhill or scrubby flatwoods, depending on the zone. Its condition ranges from fair to good.

General management measures: District 2 biologists need to conduct more extensive evaluations of the xeric hammock in zone 2A in order to verify that the historic community was indeed scrubby flatwoods. A restoration plan for this area would be developed from the findings. Xeric hammock in zones 3C and 3E will need selective use of chemical and mechanical treatment combined with prescribed fire to return these areas to the desired future condition of sandhill. Fire from the surrounding natural communities should be encouraged to burn into the xeric hammock on a 2 to 4 year return interval and be allowed to extinguish on its own.

#### **Alluvial Forest**

Desired future condition: Alluvial forests are hardwood forests found in river floodplains on ridges or slight elevations above floodplain swamp. Generally, they are flooded for one to 4 months of the year during the growing season. Typical overstory trees will include overcup oak (*Quercus lyrata*), laurel oak (*Quercus laurifolia*), water hickory (*Carya aquatica*), American elm (*Ulmus americana*), and red maple (*Acer rubrum*). Understory species may include swamp dogwood (*Cornus foemina*), willow (*Salix spp.*), and American hornbeam (*Carpinus caroliniana*). Presence of groundcover will be variable. Netted chain fern (*Woodwardia areolata*) and other shade-tolerant herbaceous species may be present.

Description and assessment: At Manatee Springs, this community occurs as a narrow band of lowland roughly paralleling the Suwannee River. Topographic relief determines the community's frequency of inundation, which is the primary basis for distinguishing alluvial forest from floodplain swamp. Alluvial forests occur at slightly higher elevations than floodplain swamps and tend to flood annually. Floodplain swamps, on the other hand, are generally flooded for most of the year. In addition to the hardwood species mentioned above, some tupelo (Nyssa spp.) and bald cypress (Taxodium distichum) may be present in alluvial forests at Manatee. Butterweed (Packera glabella) is common.

There is a short causeway on Scenic Trail that crosses a narrow arm of the alluvial forest community northeast of the headspring. Although the causeway has a culvert or two, it may impede sheet flow drainage through the forest.

While selective logging likely occurred in the past, the alluvial forest in the park is currently in excellent condition. The primary threat is damage from feral hogs and invasive exotic plants.

General management measures: Alluvial forest requires little active management other than protection from excessive erosion and control of invasive exotic species, especially feral hogs and invasive exotic plants. Park staff will regularly scout the forest for any occurrences of Chinese tallowtree (*Triadica sebiferum*) or Japanese climbing fern (*Lygodium japonicum*) and will promptly treat any populations discovered. Park staff will also periodically monitor roads and trails that pass through alluvial forest, checking for signs of erosion or feral hog rooting. The DRP will evaluate the causeway that cuts through the alluvial forest near the headspring to determine whether additional culverts or lowering of existing culverts may be needed to improve sheet flow through the forest.

# **Basin Swamp**

Desired future condition: Basin swamps are forested basin wetlands that are highly variable in size, shape, and species composition and will hold water most days of the year. While mixed species canopies are common, the dominant trees will be pond cypress (Taxodium ascendens) and swamp tupelo (Nyssa sylvatica var. biflora). Other canopy species may include slash pine (Pinus elliottii), red maple (Acer rubrum), dahoon holly (Ilex cassine), sweetbay (Magnolia virginiana), loblolly bay (Gordonia lasianthus), and sweetgum (Liquidambar styraciflua). Depending upon fire history and hydroperiod, the understory shrub component may be distributed throughout or concentrated around the perimeter. Shrubs may include a variety of species including Virginia willow (Itea virginica), swamp dogwood (Cornus foemina), wax myrtle (Myrica cerifera), and titi (Cyrilla racemiflora). The herbaceous component will also be variable and may include a wide variety of species such as maidencane (Panicum hemitomon), ferns, arrowheads (Sagittaria spp.), lizard's tail (Saururus cernuus), false nettle (Boehmeria cylindrica), and sphagnum moss (Sphagnum spp.). Soils will typically be acidic, nutrient-poor peats, often overlying a clay lens or other impervious layer.

Description and assessment: Basin swamps at Manatee Springs occur primarily at the north end of the park. They often are surrounded by a fringe of bottomland forest that grades into upland mixed woodland or upland pine as the elevation increases. One of the basin swamps surrounds the swamp lake at Shacklefoot Pond. Cypress trees are still dominant despite evidence of previous logging.

A long causeway at the north boundary of the park cuts through basin swamp and impacts Shacklefoot Pond. A solution to this significant habitat disruption should be sought. Possibilities include installing more culverts, or acquiring the parcel to the north that contains the isolated fragment of basin swamp and a fringe of uplands. The latter action would allow removal of the causeway and rerouting of the road around the swamp and into the uplands. For the most part, the basin swamps in the park are in very good condition. They would be in excellent condition if the causeway at the north end of Shacklefoot Pond were to be removed.

General management measures: Prescribed fires will be allowed to burn into the edges of basin swamps to maintain the natural ecotone between them and surrounding uplands. Removal of off-site loblolly pines may be necessary to improve the condition of some of the basin swamps. Restoration of the natural hydrological regime may require adding culverts or removing or modifying existing causeways or roads. Protecting basin swamps from the impacts of erosion, feral hogs, and invasive plants is another potential management need.

#### **Bottomland Forest**

Desired future condition: Bottomland forest is a fairly low-lying, mesic to hydric community prone to periodic flooding. It is typically found on terraces and levees in river floodplains and in shallow depressions. Vegetation will consist of a mature closed canopy of deciduous and evergreen trees. The overstory will usually contain species such as sweetgum (Liquidambar styraciflua), sweetbay (Magnolia viginiana), loblolly bay (Gordonia lasianthus), water oak (Quercus nigra), live oak (Quercus virginiana), swamp chestnut oak (Quercus michauxii), loblolly pine (Pinus taeda), and spruce pine (Pinus glabra). Red maple (Acer rubrum) and bald cypress (Taxodium distichum) may also be present. The understory will be open or dense. Understory species will typically include wax myrtle (Myrica cerifera), dwarf palmetto (Sabal minor), and swamp dogwood (Cornus foemina). Groundcover presence will be variable and may consist of witchgrass (Dicanthelium spp.) and various sedges (Carex spp.).

Description and assessment: At Manatee Springs, this community primarily occurs in fringes around basin swamps. In some cases, it occupies quite a narrow band. There may be disjunct areas in addition to the fringes as the uplands grade down to alluvial forest in the northern half of the park. Bottomland forest also appears to occur in broad shallow depressions within some areas of the uplands. Delineation of additional areas of this community between the uplands and the river and within the uplands themselves may be beneficial to the understanding of the mosaic of natural communities at Manatee Springs. The bottomland forests in the park are in good condition. Sweetgum, water oak, swamp chestnut oak, loblolly pine, and live oak are characteristic species for this community in the park.

Bottomland forests flood less frequently than alluvial forests (FNAI 2010). In some areas, bottomland forest may act as a transition zone between floodplain and upland community types. These transition zones may be too narrow to map depending on the relative slope of the terrain.

General management measures: Prescribed fires will be allowed to burn into the edges of bottomland forests to help maintain the natural ecotone between them and adjacent uplands. Removal of off-site loblolly pines may be necessary in some areas to improve the condition of the bottomland forests. Monitoring for signs of invasive exotic plant species and feral hogs will be ongoing.

## **Depression Marsh**

Desired future condition: Depression marsh is characterized as an open vista wetland dominated by low, emergent herbaceous and shrub species. Trees, if present, will be few and will occur primarily in the deeper portions of the community. There will be little accumulation of dead grassy fuels due to frequent burning. One will often be able to see the soil surface through the vegetation when the community is not inundated. Dominant vegetation in the depression marsh will include maidencane (*Panicum hemitomon*), panic grasses (*Panicum spp.*), and possibly common buttonbush (*Cephalanthus occidentalis*). The optimal fire return interval for this community is 2-10 years depending on the fire frequency of adjacent communities.

Description and assessment: Depression marshes at Manatee Springs occur as small, scattered, isolated, and mainly herbaceous wetlands set in a forested matrix. These marshes are shallow and often do not fit FNAI's standard description in that they may not be rounded, often do not have concentric bands of marsh vegetation around them, and may lack deeper portions containing open water. Recurring drought and flood events from 1998 through 2012 have caused these marshes to experience large fluctuations in water level. Typically, however, the marshes remain dry throughout the year. Depression marshes are important as ephemeral wetlands for many amphibian and invertebrate species.

Invasion of the depression marshes by loblolly pine and buttonbush is countered by prescribed burning and natural flooding. However, adaptable invaders such as loblolly pine and water oak remain in some of the depression marshes despite the application of fire. Typically, these are older trees that became established when management policy was to exclude fire from the marshes. Reductions in the regional water table may lead to more frequent droughts and additional encoachment by hardwoods, eventually encouraging succession of the depression marshes to mesic hammock. The depression marshes at Manatee Springs are currently in fair condition.

General management measures: Depression marshes should be burned at the same time as adjacent fire-type natural communities. Maintenance of a natural ecotone is important, as is keeping the marshes free of invasive exotic species. Removal of well-established loblolly pines and oaks may require additional measures such as felling or herbiciding.

### Floodplain Swamp

Desired future condition: Floodplain swamp in north Florida occurs in low-lying areas along streams and rivers. It is frequently or permanently flooded. Soils will consist of a mixture of sand, organics, and alluvial materials. The closed canopy will typically be dominated by bald cypress (*Taxodium distichum*), but commonly will include tupelo species (*Nyssa spp.*) as well as water hickory (*Carya aquatica*), red maple (*Acer rubrum*) and overcup oak (*Quercus lyrata*). Tree bases will typically be buttressed. The understory and groundcover will typically be sparse.

Description and assessment: Floodplain swamps at Manatee Springs occur adjacent to the Suwannee River and the Manatee spring run. Bald cypress and swamp tupelo are the dominant tree species. Both are adapted to long-term flooding, which is the expected condition in Suwannee River floodplain swamps except during droughts. As in the basin swamps, large cypress trees were logged out many years ago. Evidence of this appears in 1940 aerial photographs in which ditches are discernible as linear striations in the swampland. Apparently, felled trees were pulled to the river by oxen in the most direct line possible. Today, the only indications of past logging activities are occasional stumps or logs. Reforestation of the community has progressed such that complete recovery is likely. Floodplain swamp is relatively resilient, and little additional management will be necessary for it to recover from historical impacts. The floodplain swamp at Manatee is in very good condition.

General management measures: Floodplain swamps generally require little active management other than erosion protection and control of invasive exotic species. Park staff will continue to monitor river access points and visitor use areas within the floodplain swamp for erosion issues, and will mitigate impacts as needed. The swamps need to be monitored regularly for signs of invasive exotic plants and animals, including feral hogs.

#### Sinkhole Lake

Desired future condition: Sinkhole lakes are relatively permanent, typically deep lakes formed in depressions in a limestone base. These lakes characteristically contain clear water with a high mineral content. Vegetation may be completely absent from some sinkhole lakes, while in others the vegetative cover may range from a fringe of emergent species to complete coverage by floating plants. Typical plant species in north Florida will include smartweed (*Polygonum hydropiperoides*), duckweed (*Lemna spp.*), bladderwort (*Utricularia spp.*), and rushes (*Juncus spp.*). Important management goals include limiting disturbances that may cause unnatural erosion and sedimentation, and minimizing possible sources of pollution that might affect the connected aquifer system.

Description and assessment: The park contains several sinkhole lakes. Two of the most accessible are Catfish Hotel and Sue Sink, which are open to divers and connect to the park's extensive aquatic cave system. Catfish Hotel is accessible to all divers and is subject to considerable use. Friedman Sink usually has little to no water visible and is probably better classified as a sinkhole that leads to an aquatic cave. Friedman Sink is remote and divers must request permission from park management to enter it. Due to heavy usage, erosion control measures including access stairs are in place at Catfish Hotel. In general, the sinkhole lakes at Manatee Springs are in good condition.

General management measures: In the management of sinkhole lakes, emphasis must be on protection. The edges of sinkhole lakes need to be protected from impacts that could accelerate erosion and sedimentation. Increased erosion can cause a decline in water quality, especially if a karst window is present. Protection of the quality and quantity of groundwater and surface water feeding the sinkhole lakes is an additional management consideration.

## Swamp Lake

Desired future condition: Swamp lake communities are characterized as shallow open-water zones, with or without floating or submerged aquatic plants, which are surrounded by basin swamp or floodplain swamp. Although water levels may fluctuate substantially, swamp lakes will typically be permanent water bodies, but they may become dry during extreme droughts. Water flow in a swamp lake will generally be non-existent to very slow-moving. Characteristic vegetation will include American white waterlily (Nymphaea odorata), American lotus (Nelumbo lutea), spatterdock (Nuphar advena), duckweed (Lemna spp.), coontail (Ceratophyllum dermersum), water-milfoil (Heterophyllum spp.), and bladderwort (Utricularia spp.). Emergent plants may also occur, but the community should be considered a marsh if emergents dominate the water body. Substrates will be variable and may be comprised of peat, sand, alluvial clay, or any combination of these. The water column will typically be highly tannic, with a moderate mineral content. An important management goal will be to minimize disturbances in adjacent uplands that may result in increased sedimentation.

Description and assessment: Shacklefoot Pond and Graveyard Pond in the northern part of the park are swamp lakes. Another swamp lake exists in zone 2A. The swamp lakes are presently in very good condition. An agricultural area just north and east of the park may pose a potential threat to the water quality of the swamp lakes, however. This area has several large, center-pivot irrigation systems. In the past, liquefied manure was applied to the fields through the irrigation system to produce forage. Today, cows graze the irrigated pastures.

General management measures: The shorelines of the swamp lakes may need protection from excessive uses that could accelerate erosion. Protection of the quality and quantity of waters contributing to the swamp lakes is another important management consideration. Currently the sources of potential impact are located outside the park boundary.

#### **Blackwater Stream**

Desired Future Condition: Blackwater streams can be characterized as perennial or intermittent watercourses originating in lowlands where extensive wetlands with organic soils collect rainfall and runoff, discharging it slowly to the stream. The stained waters will be laden with tannins, particulates, and dissolved organic matter derived from drainage through adjacent swamps, resulting in sandy bottoms overlain by organic matter. Emergent and floating vegetation including golden club (*Orontium aquaticum*), smartweeds (*Polygonum spp.*), grasses, and sedges will sometimes occur, but they are often limited by steep banks and dramatic seasonal fluctuations in water levels. Minimizing disturbances and alterations and preserving adjacent natural communities will be important considerations during management.

Description and assessment: The Suwannee River, a typical blackwater stream, forms the western boundary of the park and provides about 3 miles of river frontage. The Suwannee is renowned worldwide, having both scenic and historic significance. The river is undammed except for a low sill dam where it leaves the source waters of the Okefenokee Swamp in Georgia. Nutrients are of particular

concern in the river since a significant increase in nitrate levels has been detected throughout the Suwannee River Basin. Maintenance of historic flows and levels in the river is another top concern. Despite these issues, the blackwater stream within the park is considered to be in fair to good condition.

Hydrilla (*Hydrilla verticillata*), a noxious exotic plant, is established in the Suwannee River. Fortunately, it does not flourish in the dark, tannin-stained waters as well as it does in clearer waters. The hydrilla in the Suwannee, however, is almost impossible to eradicate completely, and the possibility of it spreading into clear spring runs is a constant threat.

General management measures: The continuation of frequent water quality and quantity monitoring is a critical management priority. Monitoring will primarily be accomplished in cooperation with the FDEP and SRWMD. The continued monitoring and mitigation of riverbank erosion will remain important management activities as well.

## Spring-Run Stream

Desired Future Condition: Spring-run streams are described as perennial water courses which derive most, if not all, of their water from limestone artesian openings to the underground aquifer. Spring waters will typically be cool, clear, and circumneutral to slightly alkaline. These factors allow for optimal penetration of sunlight and minimal environmental fluctuation, a combination which promotes plant and algal growth. However, characteristics of the water can change significantly downstream as surface water runoff becomes a greater factor. Areas of high flow will typically have sandy bottoms, while organic materials will concentrate around fallen trees and limbs and in slow moving pools. Typical vegetation will include eel grass (Vallisneria americana), arrowheads (Sagittaria spp.), southern naiad (Najas guadalupensis), and pondweeds (Potamogeton spp.).

Description and assessment: Manatee Spring, one of a relatively few first magnitude spring systems in Florida, is fed by the Floridan aquifer primarily through a single, large aquatic cave opening at the headspring. It discharges to a short spring-run stream which joins the Suwannee River about 1,250 feet to the west. When the Suwannee River is under extreme flood conditions, Manatee Spring and its spring-run stream can reverse flow and the cave system can act as an estavelle, with tannic surface water pushing into the Floridan aquifer.

In 1956, Manatee Spring was characterized as a healthy, hard-mineral freshwater system containing a rich and diverse complement of submerged aquatic vegetation (SAV) and algal species (Whitford 1956). Manatee's benthic ecosystem appeared to remain intact and healthy through at least 1975.

For many years, the non-native plant hydrilla (*Hydrilla verticillata*) severely impacted the Manatee spring-run stream. Hydrilla rapidly outcompeted and replaced native SAV as it expanded in abundance throughout the spring-run. Park staff, volunteers, and other state agencies expended considerable effort in removing hydrilla from Manatee Spring using manual, chemical, and mechanical

methods. In the past 10 years, several brownout events at the spring have negatively impacted the hydrilla and it is currently not present in the spring or spring run. Additional information about past hydrilla removal in the park is provided above in the Hydrology section.

Since the year 2000, the DRP has documented the nearly complete collapse of SAV in the Manatee spring-run. As of 2014, the spring run was dominated by a dense monoculture of nuisance benthic algae with very few remnants of native SAV. The Hydrology section above describes the deteriorating condition of the spring-run stream in the park and the various factors that may have contributed to its decline. Based on these factors, plus recently declining flows, the Manatee spring-run stream is considered to be in poor condition.

General management measures: Management of complex aquatic systems is a difficult task. Many of the variables that affect the Manatee spring-run stream originate outside the park within the Manatee-Fanning Springshed. For that reason, management considerations must necessarily extend beyond the park boundary. Protection of groundwater sources within the Manatee Springshed is a top priority.

The DRP will continue to cooperate with the cave diving community and coordinate the numerous research projects associated with the river, Manatee Spring, and its springshed. Additionally, DRP staff will document and track water clarity at select karst features in the park as a rapid response technique for identifying significant changes that might be occurring in this natural community. Staff will monitor and mitigate any storm water runoff or other contamination threats occurring on slopes above the springs and in communities adjacent to the springs. Monitoring of the spring-run stream for impacts from invasive plant and animals will also be necessary.

The DRP will continue to work with appropriate state and federal agencies such as the FDEP, SRWMD, FFS, and USFWS in seeking ways to restore the ecological health of the park's spring system. Priority management efforts should include restoration of natural shoreline contours (i.e., Manatee Springs Shoreline Restoration Project), reestablishment of native SAV in the spring-run stream, protection of water quality, maintenance of historic spring flows that allow continued manatee access to this critical warm-water refuge, and the upgrade of septic systems in the park to advanced treatment technology.

## **Subterranean Cave – Terrestrial and Aquatic**

Desired future condition: Caves are characterized as cavities below the ground surface in karst areas. A cave system may contain portions classified as terrestrial cave and portions classified as aquatic cave. The latter vary from shallow pools highly susceptible to disturbance to systems that are more stable and totally submerged. Because all caves develop under aquatic conditions, terrestrial caves can be considered as essentially dry aquatic caves. Near a cave entrance, the vegetation may be typical of the surrounding natural community. Within the cave, illumination levels and therefore vegetation densities drop rapidly. Mosses, algae, and liverworts may be present. However, plant life may be absent or limited to a

few inconspicuous species of fungi that grow on guano or other organic debris. Cave systems are extremely fragile. Desired future management will include maintenance of systems protected from alterations that may affect light penetration, air circulation, or microclimate, or increase pollution in aquatic environments.

### **Aquatic Cave**

Description and assessment: The Manatee Springs aquatic cave system is one of the longest in Florida and has been extensively explored, with more than six miles of passages mapped to date. The Manatee headspring, Catfish Hotel, Sue Sink and Friedman Sink all provide access for certified cave divers to the aquatic cave system. Generally speaking, Manatee Springs' cave system extends southeasterly from the headspring well beyond the park boundary. It is now known that some sinkholes east of the park within the City of Chiefland are directly connected to the Manatee cave system (Karst Environmental Services 2009). Several other surface depressions and sinkholes occur along the known path of the system.

The Manatee Springs aquatic cave system appears to be in fair to good condition, depending on the level of use by cave and cavern SCUBA divers. Much of the information available to DRP biologists about the recreational use of these caves and impacts associated with that use is derived from communications with volunteer cave divers. The National Speleological Society Cave Diving Section is an active volunteer group at the park and is a consistent source of data, but as of 2014, a formal assessment of the overall health of the Manatee cave system had not taken place. In general, however, it is known that narrower passages experience higher levels of damage, whether from equipment scraping walls, divers disturbing the clay or silt substrate, or from exhaled air bubbles dislodging fauna clinging to cave surfaces. Damage to the clay or silt layers may persist for long periods of time. This detracts from the natural beauty of the caves and may have unknown consequences for troglobites.

The Manatee Springs cave system harbors a number of rare troglobite species that exist only within aquatic caves. These include the pallid cave crayfish (*Procambarus pallidus*), the Florida cave amphipod (*Crangonyx grandimanus*), and Hobbs' cave amphipod (*Crangonyx hobbsi*) (Lynch 1984; Franz et al. 1994). Very little is known about the population dynamics or ecology of these organisms, although their populations can vary greatly over time and space.

General management measures: Periodic monitoring of the aquatic caves by cave divers will allow park staff to track changes in the caves and assess impacts, particularly at the Manatee headspring and Catfish Hotel Sink. Research dives throughout the cave system will provide DRP staff with detailed information about cave conditions. Monitoring for signs of erosion on slopes above the sinkhole lakes will also be necessary, and the park will need to mitigate problem areas promptly to prevent movement of silt into the aquatic caves.

### **Altered Landcover Types**

#### Clearing

Desired Future Condition: There are no current plans to convert the entire clearing, which is located in an area south of the shop, to its original natural community. It has been in a cleared condition since at least 1949. It will continue to be used by the park, but with a reduced footprint.

Description and assessment: The cleared area has bare soil and is used by the park to store brush for burning. The footprint of the area should be reduced, if possible, to allow native vegetation to recolonize the edges. Prior to 2001, a variety of debris including concrete had been deposited in this area. By 2010, most of this material had been removed and disposed of, but a small amount of concrete remains.

General management measures: Park staff will keep the area free of invasive plant species (FLEPPC Category I and II species). No equipment should be parked or stored in the clearing as it is very close to the underground aquatic cave system and any fluid leaks could quickly access conduits that lead directly to the head spring. The remaining concrete should be removed and disposed of properly.

### <u>Developed</u>

Desired Future Condition: Except for portions of the headspring area, there are no current plans to convert any of the developed areas in the park back to their original natural community. At the headspring, achieving the desired future condition will entail removal of some concrete reinforcement structures and subsequent restoration of the original shoreline contour and natural community to the extent possible. Management will strive to minimize the effects that the remaining developed areas have on adjacent natural areas in the park.

Description and assessment: Manatee Springs State Park contains various developed areas including a ranger station, an administrative office, two residences, a main swimming area at the headspring with a children's swimming area nearby, a bathroom and concession building at the headspring, concrete reinforcement around the headspring, a canoe launch, a playground, pavilions, two full service campgrounds, two youth camps, a shop, a former residence site adjacent to the shop, a paved park drive, and two boat ramps located at the north and south ends of the park. For a complete list of facilities refer to the Land Use Component.

General management measures: The primary focus of resource management in developed areas will be to remove all priority invasive exotic plants (FLEPPC Category I and II species). Other management measures will include maintenance of proper storm water and waste water management facilities and the designing of future development so that it is compatible with prescribed fire management in adjacent natural areas. Standard septic systems in the park should be upgraded to advanced treatment technology, with a high emphasis placed on improving system performance and efficiency. Removal of concrete reinforcement structures at the headspring and restoration of natural shoreline will be in accordance with the

engineering plan outlined in the Manatee Springs State Park Springhead Shoreline Restoration Study (Jones Edmunds 2008).

### Restoration Natural Community

Desired future condition: The park contains a small area of restoration natural community that is embedded within a larger expanse of upland mixed woodland. The desired future condition is upland mixed woodland and it should be burned with the surrounding natural community.

General management measures: Longleaf pines should be planted in this area. Regular fire is important.

#### Spoil Area

Desired future condition: The only spoil area in the park, Red Dome, is located in zone 2Cs. The desired future condition for the site is upland mixed woodland. Apparently, the site had traditionally been used to mine or store red clay until there was a need for it locally.

Description and assessment: The site has a layer of bare reddish soil. Native vegetation is beginning to recolonize the area. Fire creeps into the site when the surrounding community is burned.

General management measures: The site needs further evaluation to determine if the red soil is spoil or an exposed deposit of red clay and what impacts it might have on the ability of the area to be restored to upland mixed woodland. It should continue to be burned as part of the surrounding upland mixed woodland community.

#### Successional Hardwood Forest

Desired future condition: The long-range plan for former upland mixed woodland, upland pine and sandhill areas that are now overgrown with off-site hardwoods is to restore them to the natural communities that originally existed there. Substantial effort will be required to restore these communities to a satisfactory level. The desired future condition, after the initial phase of hardwood treatment and prescribed fire, will be a pine community (as defined by FNAI) that contains an assortment of representative species such as longleaf pine, southern red oak, and mockernut hickory. It will have an increasingly diverse, herbaceous groundcover of native species and most of the invading off-site hardwoods (e.g., laurel oak) will have been eliminated from the restoration area. Many of these areas will need additional plantings of longleaf pine once the invading hardwoods have been removed (see the Desired Future Conditions Map in the Natural Resource Management, Natural Community Restoration section of this plan). The areas may also need restoration of groundcover species.

Description and assessment: Humans have had a significant historical and archaeological influence on Manatee Springs. The most prominent recent influences have been logging of longleaf pines and fire suppression. In some areas, longleaf pines are obscured within forests that have a mixed canopy dominated by laurel

oak, sand live oak and live oak. These species may be intermixed with southern red oak, sand post oak, or turkey oak. The amount and diversity of remnant native groundcover in these areas is unknown at this time. However, similar areas in the park have responded well to a combination of chemical treatment of off-site hardwoods and prescribed fire.

Analysis of historical aerial photographs and surveyor's notes from the 1840s reveals that pinelands once occupied many of the successional hardwood sites at Manatee. Fortunately, minimal land clearing for agriculture occurred at Manatee Springs in the past, thus many of the native groundcover species may still be present in a suppressed state. Application of prescribed fire and removal of off-site hardwoods should help in the recovery of the native groundcover.

Zones 2A, 2B, 3D, 3G, and 3H have areas mapped as successional hardwood forest. All these zones have remnant longleaf pines in a matrix of off-site hardwoods and desirable hardwoods. In zone 2A, the successional hardwood forest is adjacent to upland mixed woodland that is in fair condition.

General management measures: All zones containing successional hardwood forest (2A, 2B, 3D, 3G, and 3H as shown in the Existing Natural Communities Map), require a combination of restoration actions. Areas that still contain longleaf pines need to be mapped, and off-site hardwood species such as laurel oak, sweet gum, live oak, and sand live oak need chemical treatment. Some road edges may need to have trees mechanically removed for safety reasons, followed by the application of prescribed fire. Zones in which chemical treatment is used should be burned very soon after the hardwoods are dead. The first prescribed fire should follow within six months of tree mortality. The fire return interval should be relatively short so that large volumes of fuel do not accumulate. During the initial phase of restoration, the fire return interval should be 2 years. Later in the restoration process, the fire return interval will fall within the range listed for the target natural community.

After the first cycle of prescribed fire, restoration areas may need to be evaluated to determine whether they will need longleaf pine plantings. Two prescribed fire cycles will probably be needed before managers can determine how much groundcover restoration will be necessary. Off-site hardwood treatments will likely continue over several years.

#### Imperiled Species

Imperiled species are those that are (1) tracked by FNAI as critically imperiled (G1, S1) or imperiled (G2, S2); or (2) listed by the U.S. Fish and Wildlife Service (USFWS), Florida Fish and Wildlife Conservation Commission (FWC) or the Florida Department of Agriculture and Consumer Services (FDACS) as endangered, threatened, or of special concern.

Perhaps the most significant imperiled species at Manatee Springs State Park is the spring's namesake, the West Indian manatee. Manatee sightings in the spring run and in nearby sections of the Suwannee River have steadily increased over the past

several decades. The increase is especially noticeable during the colder winter months when the mammals often congregate either in the spring run or in the river at the mouth of the run. During the winter months, manatees are present in small numbers within or near the spring run on most days. As many as 10 to 20 manatees may use the warm waters of the spring run during periods of colder weather. Manatee Springs, and Fanning Springs to the north, are both important warm water refugia for the population of manatees that uses the Suwannee River in winter months (Taylor 2006). Park staff and volunteers currently record manatee sightings within or adjacent to the park on a daily basis.

While manatees are protected by law wherever they occur, manatees seeking refuge within the park are afforded the added benefit of enforcement of manatee protection laws by park staff and volunteers. Harassment or inadvertent disturbance of manatees by park visitors is discouraged, and visitors are given the opportunity to learn about manatee protection through educational kiosks and informal discussions with park staff. In 1992, the spring run was closed to motorized vessels to protect manatees and help preserve the spring-run community. The year-round prohibition of motorized boat traffic in the spring run adds another dimension of protection, preventing possible conflicts between boats and visiting manatees. Additional protective measures may include closure of the spring run to all watercraft during cold weather events from December 1 through March 31 to help reduce the chances of disturbing manatees within this critical warm water refuge. Canoes and kayaks would still be able to launch at the park's boat dock on the Suwannee or from the boat ramps located at the north and south ends of the park.

The headspring may be closed to scuba diving during cold weather events to reduce the possibility that the presence of divers would discourage manatees from entering the headspring. Air bubbles discharged from scuba equipment may disturb manatees (FWC 2012). Scuba divers would still be able to enter the spring system at an adjacent sinkhole known as Catfish Hotel. Both scuba divers and swimmers are asked to maintain a minimum 50-foot distance from manatees year-round within the swimming area. Division staff will work with the USFWS and FWC to assess the need for additional protective measures for manatees, such as seasonal restrictions for certain recreational uses.

In addition to the spring and spring run, the park has jurisdiction over sovereign submerged lands of the Suwannee River within 400 feet of the park boundary. This authority may be exercised to enforce park rules within that area to provide additional protection for manatees in the vicinity of the park boundary. Due to the increased use of the spring run and adjacent portions of the Suwannee River by manatees, No Entry and Idle Speed No Wake Zones were established in 2003. These are located at the mouth of the spring run and along the edge of the Suwannee River.

Another imperiled species that occurs within the Suwannee River adjacent to Manatee Springs is the Gulf sturgeon (*Acipenser oxyrinchus desotoi*), a federally threatened subspecies of the Atlantic sturgeon. At certain times of the year,

sturgeon are readily apparent in the park as they spontaneously leap from the water during their journey to and from spawning grounds in the upper Suwannee River. Interpretive materials at the park inform visitors about the life history of the Gulf sturgeon.

The Manatee Springs cave system contains three imperiled invertebrate species, the Alachua light-fleeing cave crayfish (*Procambarus lucifugus*), the North Florida spider cave crayfish (*Troglocambarus maclanei*), and the Hobbs' cave amphipod (*Crangonyx hobbsi*). While individual animals inhabiting the larger caves within the park may be subject to impacts from cave divers, these 3 species are probably widespread within areas of the Floridan aquifer that are beyond the reach of normal cave exploration. Perhaps of greater concern for these troglobitic species is the influence of groundwater quality and quantity.

To protect sensitive cave fauna, effective management of the cave systems must include regular assessments of both natural and human impacts. Research divers at Manatee regularly monitor public cave diving activities to determine if they have any negative influence on the caves. Education of the cave diving community about the vulnerability of cave fauna to human disturbance, whether deliberate or incidental, will be an essential element of cave protection. In addition, any genuine effort to preserve the cave system and its inhabitants must include long-term protection of the water sources of Manatee Springs, particularly within the spring recharge area.

The imperiled King's hairstreak (*Satyrium kingi*) was recently discovered in the park. It is found in mesic hammock and feeds on sweetleaf (*Simplocos tinctoria*). This occurence of the species is a new record for Levy County.

Other imperiled animal species in the park include the gopher tortoise (*Gopherus polyphemus*), short-tailed snake (*Lampropeltis extenuata*) and Sherman's fox squirrel (*Sciurus niger shermani*), all inhabitants of xeric fire-maintained uplands. These and other sandhill or upland pine species in the park have endured periods of fire suppression and extensive alteration of natural communities. There are also historical records of eastern indigo snakes (*Drymarchon couperi*) in the park, although none have been observed recently. All these species would benefit from increased application of prescribed fire and additional restoration of the sandhill, upland pine, and upland mixed woodland natural communities.

The Suwannee alligator snapping turtle (*Macrochelys suwanniensis*) inhabits both the spring-run stream and blackwater river communities. Like the gopher tortoise, the Suwannee alligator snapping turtle was historically harvested for meat. They are currently protected from harvest, and possession is prohibited without a permit from the FWC. Recent regulation changes have also prohibited the sale of all freshwater turtles taken from the wild.

In June 2010, the North American Freshwater Turtle Research Group (NAFTRG) began a long-term monitoring project on the freshwater turtles of Manatee Springs State Park. During the monitoring, which occurs at least twice a year, the turtles

are marked, measured and released.

Recent genetic and morphological studies have resulted in a split of the alligator snapping turtle into three species, with each species restricted to separate river systems (Thomas et al. 2014). The Suwannee River drainage population is named the Suwannee alligator snapping turtle (*Macrochelys suwanniensis*). The resulting dramatic change in range of the species has affected its listing status with FWC and FNAI.

According to anecdotal accounts, a population of Florida scrub-jays (*Aphelocoma coerulescens*) long ago occupied the scrubby flatwoods area south of the park drive (Younker 1991). There have been no recent confirmed sightings of scrub-jays in the vicinity, but park personnel monitor the scrubby flatwoods habitats, and limited call surveys were conducted at the park in 2014. A remnant population does survive further south in Levy County near Cedar Key Scrub State Reserve. The scrubby flatwoods will be managed with prescribed fire and mechanical treatments to maintain it in a suitable condition for scrub-jays and other species native to scrubby flatwoods.

Seven imperiled plant species have been recorded in the park. In general, these require minimal management other than protection from recreational or operational impacts. A floristic study that was completed in 1999 vouchered several of the imperiled species (Gulledge 1999). The two orchid species were documented by staff after completion of the floristic study. At the present time, human activities do not appear to have affected imperiled plant species within the park. To safeguard populations of imperiled plants from possible future development in the park, however, staff will regularly survey and map those populations. Proper natural systems management, including the use of prescribed fire and the maintenance of natural hydroperiods in wetland areas, should suffice to preserve the imperiled plant species.

Table 2 contains a list of all known imperiled species within the park and identifies their status as defined by various entities. It also identifies the types of management actions that are currently being taken by DRP staff or others, and identifies the current level of monitoring effort. The codes used under the column headings for management actions and monitoring level are defined following the table. Explanations for federal and state status as well as FNAI global and state rank are provided in Addendum 6.

Table 2. Imperiled Species Inventory							
Common and Scientific Name	Ir	Imperiled Species Status		Imperiled Species Status		Management Actions	Monitoring Level
	FWC	USFWS	FDACS	FNAI	Ma	Θ	
PLANTS							
Florida jointtail grass Coelorachis tuberculosa			LT	G3,S3	4,9	Tier 1	
Angularfruit milkvine Gonolobus suberosus			LT		1	Tier 1	
Cardinal flower Lobelia cardinalis			LT		4,9	Tier 1	
Florida milkvine <i>Matelea floridana</i>			LE	G2,S2	1	Tier 1	
Giant orchid Pteroglossaspis ecristata			LT	G2G3, S2	1	Tier 1	
Florida mountainmint <i>Pycnanthemum</i> <i>floridanum</i>			LT	G3,S3	1	Tier 1	
Threebirds orchid Triphora trianthophoros			LT			Tier 1	
INVERTEBRATES							
Hobbs' cave amphipod <i>Crangonyx hobbsi</i>				G2G3,S2S3	4,9,10	Tier 1	
American sand- burrowing mayfly Dolania americana				G4,S1S2	4,9	Tier 1	
Umber shadowfly Neurocordulia obsoleta				G5,S2	4,9	Tier 1	

	Table 2.	Imperile	d Species	s Inventory				
Common and Scientific Name	Imperiled Species Status			periled Species Status suoj:		anagen		Monitoring Level
Alaabaa Babt	FWC	USFWS	FDACS	FNAI	Σď	Σ		
Alachua light- fleeing cave crayfish <i>Procambarus</i> <i>lucifugu</i> s				G2G3,S2S3	4,9,10	Tier 1		
King's hairstreak <i>Satyrium kingi</i>				G3G4, S2	2, 4	Tier 1		
North Florida spider cave crayfish Troglocambarus maclanei				G2,S2	4,9,10	Tier 1		
FISH								
Gulf sturgeon Acipenser oxyrinchus desotoi	FT	LT		G3T2,S2	4,9	Tier 1		
REPTILES								
American alligator Alligator mississippiensis	FT(S/A)	SAT		G5,S4	10,13	Tier 1		
Eastern indigo snake Drymarchon couperi	FT	LT		G3, S3	1,6,10,13	Tier 1		
Gopher tortoise Gopherus polyphemus	ST	С		G3,S3	1,6,13	Tier 1		
Short-tailed snake Lampropeltis extenuata	ST			G3,S3	1,6	Tier 1		
Suwannee Alligator snapping turtle Macrochelys suwanniensis	SSC			G1G2, S1S2	4,9,10	Tier 3		
BIRDS								
פטאוט								

Table 2. Imperiled Species Inventory						
Common and Scientific Name	Ir	Imperiled Species Status  FWC USFWS FDACS FNAI			Management Actions	Monitoring Level
Florida scrub-jay Aphelocoma coerulescens	FT	LT	10403	G2,S2	1	Tier 1
Little blue heron Egretta caerulea	ST			G5,S4	4,9	Tier 1
Tricolored heron Egretta tricolor	ST			G5,S4	4,9	Tier 1
Wood stork Mycteria americana	FT	LT		G4,S2	4,9	Tier 1
MAMMALS Rafinesque's bigeared bat Corynorhinus rafinesquii				G3G4,S2	10,13	Tier 1
Sherman's fox squirrel Sciurus niger shermani	SSC			G5T3,S3	1,6	Tier 1
West Indian manatee Trichechus manatus	FT	FT		G2,S2	4,9,10,13	Tier 2
Florida black bear Ursus americanus floridanus				G5T2,S2	10,13	Tier 1

#### **Management Actions:**

- 1. Prescribed Fire
- 2. Exotic Plant Removal
- 3. Population Translocation/Augmentation/Restocking
- 4. Hydrological Maintenance/Restoration
- 5. Nest Boxes/Artificial Cavities
- 6. Hardwood Removal
- 7. Mechanical Treatment
- 8. Predator Control
- 9. Erosion Control
- 10. Protection from visitor impacts (establish buffers)/Law Enforcement
- 11. Decoys (shorebirds)
- 12. Vegetation Planting
- 13. Outreach and Education
- 14. Other

#### **Monitoring Level:**

- Tier 1. Non-Targeted Observation/Documentation: includes documentation of species presence through casual/passive observation during routine park activities (i.e. not conducting species-specific searches). Documentation may be in the form of Wildlife Observation Forms, or other district specific methods used to communicate observations.
- Tier 2. Targeted Presence/Absence: includes monitoring methods/activities that are specifically intended to document presence/absence of a particular species or suite of species.
- Tier 3. Population Estimate/Index: an approximation of the true population size or population index based on a widely accepted method of sampling.
- Tier 4. Population Census: A complete count of an entire population with demographic analysis, including mortality, reproduction, emigration, and immigration.
- Tier 5. Other: may include habitat assessments for a particular species or suite of species or any other specific methods used as indicators to gather information about a particular species.

Detailed management goals, objectives and actions for imperiled species in this park are discussed in the Resource Management Program section of this component and the Implementation Component of this plan.

#### **Exotic and Nuisance Species**

Exotic species are plants or animals not native to Florida. Invasive exotic species are able to out-compete, displace, or destroy native species and their habitats, often because they have been released from the natural controls of their native range, such as diseases, predatory insects, etc. If left unchecked, invasive exotic plants and animals alter the character, productivity, and conservation values of the natural areas they invade.

Exotic animal species include non-native wildlife species, free ranging domesticated pets or livestock, and feral animals. Because of the negative impacts to natural systems attributed to exotic animals, the DRP actively removes exotic animals from state parks, with priority being given to those species causing the greatest ecological damage.

In some cases, native wildlife may also pose management problems or nuisances within state parks. A nuisance animal is an individual native animal whose presence or activities create special management problems. Examples of animal species from which nuisance cases may arise include venomous snakes, raccoons, and alligators

that are in public areas. Nuisance animals are dealt with on a case-by-case basis in accordance with the DRP's Nuisance and Exotic Animal Removal Standard.

Detailed management goals, objectives, and actions for management of invasive exotic plants and exotic and nuisance animals are discussed in the Resource Management Program section of this component.

Manatee Springs State Park is fortunate in that it has very few invasive exotic plants. Given the low numbers of exotics and the relatively isolated location of Manatee Springs, it is possible that staff could eliminate all of the invasive plants within the park boundaries.

Since the last management plan update, the park has treated 210 acres of invasive exotic plants. The species of greatest concern within the park are Japanese climbing fern (*Lygodium japonicum*), cogongrass (*Imperata cylindrica*), and Chinese tallowtree (*Triadica sebiferum*).

It is particularly important that Manatee Springs adopt preventative measures to keep exotics from entering the park inadvertently. Those measures should include developing and putting into practice guidelines for inspecting equipment that enters the park to ensure that mowers, logging equipment, and other types of equipment are clean and free of soil, plant material, and exotics. Any fill or limerock used in the park should be derived from an exotics free site. Park staff should be aware of the locations of any exotics in the park and not spread them inadvertently when disking fire lines or mowing, or in the case of climbing fern, carry propagules on vehicles or clothing.

It is also important that staff survey the park regularly for the presence of invasive exotic plants, particularly areas that are less frequently visited. Regular surveys will enable identification of new infestations before they have a chance to spread and cover larger areas. Newly discovered infestations of exotics should be treated promptly so that the plants do not have a chance to spread.

The park should also continue its program of public outreach and education about invasive exotic plants. This may help encourage neighbors to remove exotics from their properties close to the park.

The most significant exotic animal at Manatee Springs is the feral hog. Since adoption of the previous management plan, at least 403 feral hogs have been removed from the park. Feral hogs are damaging and killing adult and young longleaf pines, destroying native groundcover, and sometimes damaging sinkholes in the park. The severity of their impact is increasing, and control efforts should be increased proportionately.

The grass carp is an invasive exotic species present in the Suwannee River and the Manatee spring-run stream. The carp are removed when opportunity arises. Nuisance animals that are removed occasionally by park staff include nine-banded

armadillos and raccoons. Occasionally, feral dogs and cats or other companion animals appear in the park and are removed as needed.

In 2002, the red bay ambrosia beetle (*Xyloborus glabratus*) was first detected in the United States in southeast Georgia. The beetle carries the fungal pathogen (*Raffaelea lauricola*) which it transmits to red bay trees (*Persea borbonia*) and other species in the Lauraceae family, causing laurel wilt disease and death. The beetle and its associated pathogen spread rapidly, and by 2005 it had appeared in Duval County, Florida. In 2010, the disease was discovered in Levy County and at Manatee Springs State Park. Since that time, many of the adult red bays in the park have died. The beetle (and laurel wilt) has now spread throughout most of Florida and into many of the neighboring states. At Manatee Springs, although most of the adult red bays have been top-killed, the trees continue to resprout from their roots. It may be that members of the Lauraceae family will continue to survive in shrub form as the remnant tree root systems continue to resprout. At this point, much remains unknown about the long-term impacts of this disease on red bays and other Lauraceae. The park should continue to restrict the movement of firewood into and out of the park and educate visitors about the issue.

Table 3 contains a list of the Florida Exotic Pest Plant Council (FLEPPC) Category I and II invasive exotic plant species found within the park (FLEPPC 2017). The table also identifies relative distribution for each species and the management zones in which they are known to occur. An explanation of the codes is provided following the table. For an inventory of all exotic species found within the park, see Addendum 5.

Table 3. Inventory of FLEPPC Category I and II Exotic Plant Species				
Common and Scientific Name	FLEPPC Category	Distribution	Management Zone (s)	
PLANTS				
Mimosa <i>Albizia julibrissin</i>	I	2	MS-1A	
Camphor-tree Cinnamomum camphora	I	2	MS-1E	
Cogongrass		2	MS-1C	
Imperata cylindrica	I	3	MS-1D	
Lantana Lantana camara	I	2	MS-5A	
Japanese climbing fern Lygodium japonicum	I	2	MS-2D	
Water-lettuce Pistia stratiotes	I	3	MS-3F	
Chinese tallowtree Triadica sebiferum	1	2	MS-1B, MS-3G, MS-3H	

### **Distribution Categories:**

- 0 No current infestation: All known sites have been treated and no plants are currently evident.
- 1 Single plant or clump: One individual plant or one small clump of a single species.
- 2 Scattered plants or clumps: Multiple individual plants or small clumps of a single species scattered within the gross area infested.
- 3 Scattered dense patches: Dense patches of a single species scattered within the gross area infested.
- 4 Dominant cover: Multiple plants or clumps of a single species that occupy a majority of the gross area infested
- Dense monoculture: Generally, a dense stand of a single dominant species that not only occupies more than a majority of the gross area infested, but also covers/excludes other plants.
- 6 Linearly scattered: Plants or clumps of a single species generally scattered along a linear feature, such as a road, trail, property line, ditch, ridge, slough, etc. within the gross area infested.

#### **Special Natural Features**

With an average flow of 189 cfs, Manatee Spring is one of the larger first magnitude springs in Florida. The main spring is approximately 30 feet deep and has a circumference of nearly 100 feet. The water temperature is approximately 72 degrees Fahrenheit year-round. Because of the quality and volume of its flow and its appealing natural setting, the spring has been designated a National Natural Landmark by the United States Department of the Interior (DOI).

The aquatic cave system associated with Manatee Spring extends to the northeast and southeast of the main boil and reaches depths of 90 feet. In addition to Manatee Spring, 3 sinkholes permit entry into the cave complex. The largest of these is Catfish Hotel, a sinkhole 40 feet deep and 125 feet in circumference. Somewhat farther away is Sue Sink, and beyond that is Friedman Sink. In 1994, a world record dive was completed that covered a distance of 11,074 feet within the cave system, beginning at Friedman Sink (Jablonski 1995). To date, divers have mapped more than 33,000 feet of passage in the Manatee Springs cave complex. Additional information about the Manatee Spring system is described above in the Hydrology section.

#### **Cultural Resources**

This section addresses the cultural resources present in the park that may include archaeological sites, historic buildings and structures, cultural landscapes, and collections. The Florida Department of State (FDOS) maintains the master inventory of such resources through the Florida Master Site File (FMSF). State law requires that all state agencies locate, inventory, and evaluate cultural resources that appear to be eligible for listing in the National Register of Historic Places. Addendum 7 contains the FDOS, Division of Historical Resources (DHR) management procedures for archaeological and historical sites and properties on state-owned or controlled properties; the criteria used for evaluating eligibility for listing in the National Register of Historic Places, and the Secretary of Interior's definitions for the various preservation treatments (restoration, rehabilitation, stabilization, and preservation). For the purposes of this plan, significant archaeological site, significant structure, and significant landscape means those cultural resources listed or eligible for listing in the National Register of Historic

Places. The terms archaeological site, historic structure, or historic landscape refer to all resources that will become 50 years old during the term of this plan.

#### **Condition Assessment**

Evaluating the condition of cultural resources is accomplished using a three-part evaluation scale, expressed as good, fair, and poor. These terms describe the present condition, rather than comparing what exists to the ideal condition. Good describes a condition of structural stability and physical wholeness, where no obvious deterioration other than normal occurs. Fair describes a condition in which there is a discernible decline in condition between inspections, and the wholeness or physical integrity is and continues to be threatened by factors other than normal wear. A fair assessment is usually a cause for concern. Poor describes an unstable condition where there is palpable, accelerating decline, and physical integrity is being compromised quickly. A resource in poor condition suffers obvious declines in physical integrity from year to year. A poor condition suggests immediate action is needed to reestablish physical stability.

### Level of Significance

Applying the criteria for listing in the National Register of Historic Places involves the use of contexts as well as an evaluation of integrity of the site. A cultural resource's significance derives from its historical, architectural, ethnographic, or archaeological context. Evaluation of cultural resources will result in a designation of NRL (National Register or National Landmark Listed or located in an NR district), NR (National Register eligible), NE (not evaluated), or NS (not significant) as indicated in the table at the end of this section.

There are no criteria for determining the significance of collections or archival material. Usually, significance of a collection is based on what or whom it may represent. For instance, a collection of furniture from a single family and a particular era in connection with a significant historic site would be considered highly significant. In the same way, a high-quality collection of artifacts from a significant archaeological site would be of important significance. A large herbarium collected from a specific park over many decades could be valuable to resource management efforts. Archival records are most significant as a research source. Any records depicting critical events in the park's history, including construction and resource management efforts, would all be significant.

The following is a summary of the FMSF inventory for Manatee Springs State Park. This inventory contains an evaluation of significance of the sites.

#### Prehistoric and Historic Archaeological Sites

Desired future condition: All significant archaeological sites within the park that represent Florida's cultural periods or significant historic events or persons are preserved in good condition in perpetuity, protected from physical threats and interpreted to the public.

Description: Manatee Springs has 21 archaeological sites and 2 resource groups recorded with the FMSF. Because it contains a first magnitude spring and borders the Suwannee River, an important transportation corridor and productive resource, the Manatee Springs area has long been occupied by humans.

Archaeological sites within the park belong primarily to three broad eras: (1) the pre-Colombian era, (2) early period of European contact and (3) the frontier period of European settlement in Florida during the 1800s. Very little information is available for many of the archaeological sites, either because they do not contain diagnostic artifacts or because they have not yet been studied.

When William Bartram visited the area in 1774, he described Seminoles living at a village called Talahasochte near what is now Clay Landing (Bartram 1928). Earlier native peoples inhabited the area around the head spring as well as other areas along the river.

Bullen and Goggin studied several Native American sites (LV32 and LV37) in the park during the 1950s (Bullen, 1953). They found evidence of human habitation from several periods including the Archaic, Deptford and Weeden Island periods. One site appeared to have been inhabited intermittently for more than 1,000 years. At least two, and probably three, village sites covering multiple eras and two possible mounds (LV112 and LV139) are located within the park. A number of sites represent isolated finds (LV626) or low density lithic scatters (LV33 and LV624), or have sparse information provided by the site recorders (LV85 and LV86). This makes it very difficult to interpret them. Several sites have not been excavated, but were recorded based on local informants' long-term knowledge of past conditions and artifact occurrences (LV776 and LV777).

Site excavations in the 1950s indicate that the native peoples' diet consisted of animals and plants that still occur in the area today. Artifacts found in one site show that the inhabitants' diet included deer, black bear, possum, striped skunk, rabbit, coot, wild turkey, box turtle, gopher tortoise, sea turtle, alligator, various fishes, freshwater mussels, oysters, and others. Charred remains of pignut hickory nuts indicate that these were also consumed.

The period of territorial European settlement at Manatee Springs began in the early 1800s. The area was surveyed as early as 1829. The General Land Office (GLO) Early Records are available from the Land Boundary Information System (LABINS 2003). The survey of 1849 by surveyor A. H. Jones shows settlers' homesteads and fields (Verrill 1976). Several of these homestead properties were granted to men who had served in the Florida Indian Wars (Park Ranger Andy Moody, pers. comm.).

The Bryant and Hardee families were listed in the 1867 census of Levy County (Verrill 1976). The locations of their historic homesteads (LV754, LV755, and LV757) within what is now Manatee Springs State Park has been determined by park ranger Andy Moody and recorded with the FMSF. In addition, Ranger Moody

has found and recorded the location of an agricultural field used by Bryant (LV820) and a clay pit (LV812) used for chinking the chimney at the Hardee Homestead. He is also the discoverer of the Shackleford Homestead (LV756) and the Military Homesteader Trail (LV819).

An interesting resource group, also discovered by Andy Moody, is LV693 (Fat Lighter Survey Markers). These consist of fat lighter posts carved and used to mark surveyed sections and quarter sections Knetsch (2006). They may date from the homesteader period in the 1800s when the park was originally surveyed.

Mock Field (LV892) is on property homesteaded by Redden Mock beginning about 1870 (Andy Moody, pers. comm.). The field is visible but somewhat overgrown in a 1940 aerial. The homesite has not been found but is thought to be within the park boundary. Descendants of the family believe Redden Mock and his wife are buried on the property along with some of their children. The location of the gravesites on the property is unknown.

The rich natural resources of Manatee Springs and its prime location along the Suwannee River make it likely that there are other historic and prehistoric sites remaining to be discovered in the park.

Six archaeological surveys and monitoring projects have been conducted in the park and submitted to the FMSF (Hughes 2004; Moody 1998, 2003; Roberson 2005a, b; Smith and Price 2012). These surveys covered specific areas within the park and did not constitute a comprehensive archaeological survey. A predictive model for the park was also completed in 2012 (Collins et al.) If Phase 1 surveys occur at the park in the future, they should focus on high sensitivity areas identified by the predictive model.

Condition Assessment: All the archaeological sites except LV112 are currently in good condition. The eastern slope of LV112 was disturbed by heavy equipment at some point in its history and a woods road currently passes close by the site, so its condition is only fair. At least two sites in the park have been looted in the past. Sites LV37 (Old Clay Landing) and LV777 (Usher Landing) should be checked regularly for evidence of looting. The portion of LV37 on private property adjacent to the park has been looted in recent years. Site LV112 in the southern part of the park is located close to a woods road that may also serve as a firebreak. The road/firebreak at LV112 should be moved farther away from the site to better protect it from disturbance. LV32, LV85, and LV86 are located in areas that receive heavy use from day visitors or campers. While these sites are in good condition, intensive recreational development has the potential to affect them negatively. LV776, which is adjacent to a public road, could be impacted by any repaving or road widening projects that take place near the site.

General Management Measures: Park management will develop and implement procedures for regular monitoring of all the cultural sites. Those sites that have been looted in the past should receive more frequent visitation to ensure that no further looting occurs. Any disturbances should be documented. As the park

continues its prescribed fire and ecological restoration programs, more cultural sites may become visible. Park staff should check zones periodically for evidence of new archaeological sites so that they can be recorded promptly with the FMSF and protected from ground disturbance and looting. The firebreak/woods road near the mound at LV112 should be rerouted a sufficient distance from the mound to protect it from inadvertent damage that might occur during routine road or firebreak maintenance.

#### **Historic Structures**

Desired future condition: All significant historic structures and landscapes that represent Florida's cultural periods or significant historic events or persons are preserved in good condition in perpetuity, protected from physical threats and interpreted to the public.

*Description:* Manatee Springs State Park has seven historic structures recorded with the Florida Master Site File. They were all build between 1955 and 1967 to serve the needs of the park.

Condition Assessment: The condition of the historic structures is mostly fair. The condition of the Concession/Bath Bldg. (LV896) is poor. It should be upgraded or replaced. None of these buildings are currently slated for demolition. All need ongoing maintenance.

Recent repairs to the park manager's residence (LV898) include a new roof, replacement of interior water lines, and removal of asbestos on electrical lines. Pending repairs include brickwork repair and an electrical upgrade. The assistant park manager's residence needs a new roof, an electrical upgrade, and tile replacement. The concessionaire building needs a new roof and new decking for the picnic deck. Repairs to the concession building are the responsibility of the current concessionaire. Septic systems at the manager's and assistant manager's residences need upgrading.

General Management Measures: Periodic maintenance should be a continual endeavor to keep the structures from deteriorating. New roofs and the other repairs outlined above are needed to bring the structures to good condition.

#### Collections

Desired future condition: All historic, natural history and archaeological objects within the park that represent Florida's cultural periods, significant historic events or persons, or natural history specimens are preserved in good condition in perpetuity, protected from physical threats and interpreted to the public.

Description: Manatee Springs does not have a collection and no collection materials are currently deemed appropriate for the park. However, in the future it may be desirable to consider archiving some significant park operations materials to be maintained by the park for future reference.

Condition Assessment: The park does not maintain any collections.

General Management Measures: Park staff should prepare a brief statement of collections indicating that no collection items are deemed appropriate for the park.

Detailed management goals, objectives, and actions for the management of cultural resources in this park are discussed in the Cultural Resource Management Program section of this component. Table 4 contains the name, reference number, culture or period, and brief description of all the cultural sites within the park that are listed in the Florida Master Site File. The table also summarizes each site's level of significance, existing condition, and recommended management treatment. An explanation of the codes is provided following the table.

Table 4. Cultural Sites Listed in the Florida Master Site File					
Site Name and FMSF #	Culture/Period	Description	Significance	Condition	Treatment
LV32 Manatee Springs	Historic/Prehistoric	Archaeological Site	NE	G	Р
LV33 New Clay Landing	Prehistoric	Archaeological Site	NE	G	Р
LV37 Old Clay Landing	Prehistoric	Archaeological Site	NE	G	Р
LV85 Manatee Springs A	Unknown	Archaeological Site	NE	G	Р
LV86 Manatee Springs B	Unknown	Archaeological Site	NE	G	Р
LV112 No Name	Prehistoric	Archaeological Site	NE	F	Р
LV139 Shacklefoot Pond Mound	Prehistoric	Archaeological Site	NE	G	Р
LV624 Magnolia Campground	Prehistoric	Archaeological Site	NS	G	Р
LV626 Manatee Springs State Park Isolated Find	Prehistoric	Archaeological Site	NE	G	Р
LV754 Bryant Homestead	19 <sup>th</sup> Century	Archaeological Site	NE	G	Р

Table 4. Cult	ural Sites Listed in th	e Florida Master	Site	File	
Site Name and FMSF #	Culture/Period	Description	Significance	Condition	Treatment
LV755 Bryant Homestead 2	19 <sup>th</sup> Century	Archaeological Site	NE	G	Р
LV756 Shackleford Homestead	19 <sup>th</sup> Century	Archaeological Site	NE	G	Р
LV757 Hardee Homestead	19 <sup>th</sup> Century	Archaeological Site	NE	G	Р
LV776 Roberson	Prehistoric	Archaeological Site	NE	G	Р
LV777 Usher Landing	Prehistoric	Archaeological Site	NE	G	Р
LV785 Springside	Early to Mid-20 <sup>th</sup> Century	Archaeological Site	NE	G	Р
LV812 Hardee Clay Chinking Pit	19 <sup>th</sup> Century	Archaeological Site	NE	G	Р
LV817 Manatee Springs S.P. Magnolia 1 Bathroom Survey	Prehistoric Historic Unidentified	Archaeological Site	NE	G	Р
LV819 Military Homesteader Trail	1839 or earlier	Resource Group	NE	G	Р
LV820 Bryant Agricultural Field	1850 or earlier	Archaeological Site	NE	G	Р
LV825 Manatee Springs Flat	Unknown	Archaeological Site	NE	G	Р
LV892 Mock Field	Late 19 <sup>th</sup> & early 20 <sup>th</sup> Century	Archaeological Site	NE	G	Р
LV893 Fat Lighter Survey Markers	Early 19 <sup>th</sup> Century	Resource Group	NE	G	Р
LV896 Concession/Bath Building #053003	1961	Historic Structure	NE	Р	RH

Table 4. Cult	Table 4. Cultural Sites Listed in the Florida Master Site File				
Site Name and FMSF #	Culture/Period	Description	Significance	Condition	Treatment
LV897 Assistant Manager Residence Bldg. #53007	1961	Historic Structure	NE	F	RH
LV898 Park Manager Residence Bldg. #053004	1961	Historic Structure	NE	F	RH
LV899 Picnic Pavilion Bldg. # 53006	1955	Historic Structure	NE	F	RH
LV900 Garage Utility Bldg. # 053010	1961	Historic Structure	NE	G	RH
LV901 Shop Bldg. #053012	1965	Historic Structure	NE	F	RH
LV902 Magnolia 2 Bathhouse Bldg. # 053015	1967	Historic Structure	NE	F	RH

Significance:		<u>Con</u>	<u>Condition</u>		<u>Recommended</u>	
NRL	National Register listed	G	Good	<u>Treat</u>	tment:	
NR	National Register	F	Fair	RS	Restoration	
	eligible	Р	Poor	RH	Rehabilitation	
NE	Not Evaluated	NA	Not accessible	ST	Stabilization	
NS	Not Significant	NE	Not Evaluated	Р	Preservation	
				R	Removal	
				N/A	Not Applicable	

#### RESOURCE MANAGEMENT PROGRAM

### Management Goals, Objectives and Actions

Measurable objectives and actions have been identified for each of the DRP's management goals for Manatee Springs State Park. Please refer to the Implementation Schedule and Cost Estimates in the Implementation Component of this plan for a consolidated spreadsheet of the recommended actions, measures of progress, target year for completion, and estimated costs to fulfill the management goals and objectives of this park.

While the DRP utilizes the 10-year management plan to serve as the basic statement of policy and future direction for each park, several annual work plans provide more specific guidance for DRP staff to accomplish many of the resource management goals and objectives of the park. Where such detailed planning is appropriate to the character and scale of the park's natural resources, annual work plans are developed for prescribed fire management, exotic plant management, and imperiled species management. Annual or longer-term work plans are developed for natural community restoration and hydrological restoration. The work plans provide the DRP with crucial flexibility in its efforts to generate and implement adaptive resource management practices in the state park system.

Work plans are reviewed and updated annually. Through this process, the DRP's resource management strategies are systematically evaluated to determine their effectiveness. The process and the information collected is used to refine techniques, methodologies, and strategies, and ensures that each park's prescribed management actions are monitored and reported as required by Sections 253.034 and 259.037, Florida Statutes.

Goals, objectives, and actions identified in this management plan will serve as the basis for developing annual work plans for the park. The 10-year management plan is based on existing conditions at the time of plan development. Annual work plans provide flexibility needed to adapt to future conditions as changes occur during the 10-year management planning cycle. As the park's annual work plans are implemented through the 10-year cycle, it may become necessary to adjust the management plan's priority schedule and cost estimates to reflect new conditions.

### **Natural Resource Management**

#### Hydrological Management

Goal: Protect water quality and quantity in the park, restore hydrology to the extent feasible, and maintain the restored condition.

The natural hydrology of most state parks has been impaired prior to acquisition to one degree or another. Florida's native habitats are precisely adapted to natural drainage patterns and seasonal water level fluctuations, and variations in these factors frequently determine the types of natural communities that occur on a

particular site. Even minor changes to natural hydrology can result in the loss of plant and animal species from a landscape. Restoring state park lands to original natural conditions often depends on returning natural hydrological processes and conditions to the park. This is done primarily by filling or plugging ditches, removing obstructions to surface water "sheet flow," installing culverts or low-water crossings on roads, and installing water control structures to manage water levels.

### Objective A: Conduct/obtain an assessment of the park's hydrological restoration needs.

Action 1	Continue to cooperate with other agencies and independent researchers in hydrological research and monitoring programs.
Action 2	Continue to monitor surface and groundwater quality at Manatee Spring and track water quality changes.
Action 3	Continue to monitor all onsite sewage treatment and disposal systems (OSTDSs) in the park for evidence of detrimental impacts to water quality in the aquatic cave system.
Action 4	Continue to monitor land use or zoning changes in the region and offer comments as appropriate.
Action 5	Continue to cooperate with the SRWMD in monitoring Manatee Spring for compliance with established MFLs in order to ensure maintenance of historic flows.
Action 6	Perform dye trace studies within the Manatee springshed to further understand karst connections and determine groundwater sources for the spring and for other karst features in the park.

Three significant hydrological features in the park include the first magnitude Manatee Spring, its associated aquatic cave system, and the Suwannee River. The aquatic cave system at Manatee is world famous and has been extensively mapped by the cave diving community. Numerous research and monitoring efforts by the SRWMD, FDEP, USGS, and experts in the cave diving community have produced an abundance of information documenting the Manatee system (see details in the Hydrology section above).

Since 1997, multiple factors, including non-native submerged aquatic vegetation (SAV), extreme drought, saltwater encroachment, and increased groundwater consumption, have combined to cause a rapid deterioration in ecological health of Manatee Spring. Regulatory agencies have determined that the waters of Manatee Spring are impaired because of high levels of nitrogen and mercury and low levels of oxygen. SAV, once dominant in the spring and spring run, now covers only small sections of the spring bottom, with the remaining area either bare or blanketed with nuisance filamentous algae. Mitigation of onsite sewage treatment and disposal systems (OSTDSs) and storm water runoff in the park, restoration of the spring ecosystem, and protection of the Manatee Springshed should remain top priorities for the DRP. Although the water quantity and quality issues at Manatee Spring are complex, improvements are still achievable. The following hydrological assessment actions are recommended for the park.

The DRP will continue its tradition of close cooperation with state and federal agencies and independent researchers engaged in hydrological research and monitoring in the park and on the Suwannee River, and it will encourage and facilitate additional research in those areas. The DRP will rely upon agencies such as the SRWMD, USGS, and FDEP to keep it apprised of any declines in surface water quality or any suspected contamination of groundwater in the region. District staff will continue to monitor Environmental Resource Permit and Water Use Permit requests for the region in order to provide timely and constructive comments that promote protection of the park's water resources. Additional cooperative efforts may include facilitating the review and approval of research permits and providing researchers with assistance in the field, including orientation to park resources. Recommendations derived from these monitoring and research activities will be essential to the decision-making process during management planning. One activity worthy of DRP support is continued brownout monitoring and clarity tracking in the head spring as part of the documentation of ecological responses to decreased spring discharge, Suwannee River flooding, and tidal fluctuations.

The advanced treatment provided by the OSTDSs that were installed at the Hickory and Magnolia Campgrounds appears to have largely mitigated nutrient contamination of the groundwater within the aquatic cave system. The DRP should continue to support continuous water quality monitoring of the aquatic cave system to ensure that the park's OSTDSs do not cause detrimental impacts. A long-term goal of the DRP should be to replace all in-ground septic systems in the park with a modern wastewater treatment facility located well away from significant karst features.

Even though the Manatee/Fanning Springshed has already been delineated, there are still gaps in our understanding about the proximal sources of groundwater flow from the Floridan aquifer to the Manatee head spring. In order for water managers to be able to protect water quality and potentially restore spring flows to their historic levels, they will need to know the extent of the springshed. To facilitate that process, the DRP should seek expertise and funding opportunities for dye trace studies to determine the groundwater sources for the spring and karst systems in the park. Previous dye trace studies in the region (e.g., delineation of the Chiefland Sink connection to Manatee Spring) have provided park management with invaluable information about the various sources of spring water and the timing of surface water/groundwater interactions that potentially affect spring water quality.

Staff will continue to monitor land use or zoning changes within lands bordering the park. Major ground disturbances on neighboring properties or inadequate treatment of runoff into local streams could ultimately cause significant degradation of park resources. When appropriate, DRP District 2 staff will provide comments to other agencies regarding proposed changes in land use or zoning that may affect the park. In addition, District 2 staff will closely monitor mining operations or large consumptive use permits in the Suwannee Basin or Manatee Springshed for significant changes that may adversely affect park resources.

The DRP will continue to work closely with the SRWMD to ensure that MFLs developed for the Lower Suwannee River, including Manatee Springs, are monitored conscientiously and that historic river flows are protected, or restored if there is noncompliance with the MFL.

Objective B: Restore natural hydrological conditions and functions to approximately 3.17 acres of spring-run stream, 33,000 feet of aquatic cave passages, and 7 acres of floodplain swamp, alluvial forest, and basin swamp natural communities.

Action 1	Continue to coordinate with agencies responsible for the protection and improvement of hydrological resources within the Manatee Springshed.
Action 2	Examine the feasibility of conducting experimental plantings of submerged aquatic vegetation in the spring and spring-run stream.
Action 3	Annually survey the spring-run stream for submerged aquatic vegetation (SAV).
Action 4	Seek necessary approvals and funding opportunities to implement the Manatee Springs Shoreline Restoration Project.
Action 5	Pursue outreach opportunities and develop programming to educate the public about anthropogenic impacts to the Manatee/Fanning Springshed.
Action 6	Maintain semi-regular monitoring of historic locations within the Manatee cave system to track physical and biological changes.
Action 7	Continue to coordinate with and assist FDEP, SRWMD, and independent researchers in the monitoring of water quality and quantity in open-water karst features in the park.
Action 8	Seek funding to upgrade all remaining park septic systems to advanced treatment technology.
Action 9	Determine if the culverts on the Scenic Trail and along the north boundary of the park are adequate in size, number, and height above grade to allow necessary water flow between wetlands.

Research has already indicated that the 3.17-acre spring-run stream within Manatee Springs State Park is experiencing major anthropogenic impacts because of increased nutrients, reductions in groundwater flow, and a near collapse of the submerged aquatic vegetation. At this time, it is unknown if these changes are permanent in nature, but they have been occurring for at least the past 10 years.

Also, there are several sensitive karst features in the immediate area of the Manatee headspring, namely Catfish Hotel, Sue Sink, and Friedman Sink, which deserve close attention since they are situated near known sources of storm water runoff and areas with a history of leaching from OSTDSs. However, every karst feature in the park is critical in that each one could conceivably funnel runoff directly into the 33,000-foot aquatic cave system and degrade the hydrological condition and function of the system. In that regard, the DRP will investigate best management options to continue to improve public access to the park's 2 most

popular visitor access points, Manatee headspring and Catfish Hotel Sink, while limiting access to other more sensitive karst areas. The following hydrological restoration actions are recommended for the park.

DRP staff will continue to coordinate with and assist FDEP, SRWMD, and independent researchers in monitoring water quality and quantity in the spring system and in numerous park monitoring wells as well as other open-water karst features within the park. DRP staff will seek to increase the frequency of monitoring if changes in water quality or abnormal fluctuations in discharge are noted.

Restoration of the Manatee Springs ecosystem is critically important for maintaining the site as a warm water refugium for the federally endangered West Indian manatee. In that respect, DRP staff over the next 10 years will examine the feasibility of conducting experimental plantings of key species of SAV within Manatee Spring and its spring-run stream to replenish stocks that have severely declined since 2000.

The FDEP has historically funded several projects at Manatee that were closely tied to restoring natural shoreline features around the perimeter of the spring and spring-run stream. The DRP should implement the Manatee Spring Shoreline Restoration Project that has been designed to remove hardened bulkhead structures around the spring perimeter and restore the natural contours and slopes along the existing altered shoreline. This project is integral to spring ecosystem restoration and will help stabilize areas of soil erosion along the bank that have gradually undermined the structure at main public access points.

Although the DRP has made significant progress in rectifying key erosion issues at Manatee, additional boardwalks, stairs, and parking area improvements may still be needed in trouble spots. Parking lot and service road runoff will be diverted away from sensitive karst features and into surrounding woodlands as much as possible to encourage natural infiltration. Water bars, broad-based dips, or other best management practices may be used strategically to slow down moving water and to minimize erosion during strong storm events.

DRP staff will regularly monitor areas of the park that are prone to erosion, including the more sensitive karst features such as Sue Sink, to ensure that they are not negatively affected by storm water contamination. Unfortunately, in some areas such as near Hickory Camping Loop, very little soil overlies the often-exposed limestone bedrock, and engineered storm water retention will continue to be challenging. Human-related disturbances such as unauthorized foot traffic around sensitive features will also exacerbate soil erosion.

As of 2014, several OSTDSs associated with residences and administrative offices on park property had still not been upgraded to advanced treatment technology. Given that the entire park is underlain by unconfined Floridan aquifer and the most vulnerable portion of the Manatee aquatic cave system, the DRP should make it a top priority to upgrade all remaining septic systems to advanced treatment.

Two areas in the park have culverts that need evaluation. In zone 2A, Scenic Trail crosses a low area of alluvial forest. The culvert in this area may be restricting water flow to some degree because it is placed slightly above grade. The second area in need of evaluation is at the north end of the park in zone 1F where the park boundary crosses a basin swamp. A berm was constructed many years ago to faciliate access to this area. Staff should determine if additional culverts are needed and if existing culverts are on correct grade. A potential long-range solution would be to acquire the undeveloped property north of the basin swamp so that the park road could be placed outside the wetland, allowing for basin swamp restoration.

Park staff will continue to identify and eliminate visitor access to unauthorized trails that breach floodplain wetlands or sensitive karst features. In addition, the park will continue to remove feral hogs from wetlands and significant karst openings in an effort to decrease the amount of soil disturbance they cause there.

### Objective C: Monitor impacts of visitor use on the aquatic cave system.

- Action 1 Continue to monitor cave diving activities to determine the relationship between intensity of visitor use and ecological health of the aquatic cave system.
- Action 2 Seek the expertise of cave experts in instituting a semi-annual monitoring program for tracking troglobite populations and diver impacts within the Manatee aquatic cave system.

District 2 and park staff will continue to coordinate with cave experts in monitoring disturbance issues, and will pursue the initiation of semiannual cave assessments. Cave assessment sites should include the Manatee headspring and Catfish Hotel entry points, two entrances that endure higher levels of recreational use than the rest of the system. The DRP will work with an existing Springs Management Team that has already provided numerous recommendations regarding use and management of the Manatee cave system. The team consists of certified cave divers from the National Speleological Society Cave Diving Section as well as professionals with relevant expertise in aquatic cave biology and representatives from FDEP. The DRP will investigate all reports of vandalism discovered within the cave system.

With assistance from the Springs Management Team, the DRP will continue to develop and implement baseline survey and monitoring programs that assess biological and physical conditions in the Manatee cave system. DRP staff will work closely with the team to establish standardized photo points in certain passages and rooms that are popular with cave divers and to monitor the points on a regular basis to track cave conditions. In order to protect sensitive cave fauna, assessments of the cave system must consider both natural and human impacts. If necessary, the DRP will modify public access and establish science-based carrying capacities at the primary and secondary dive access points to the cave system. Hydrologic events will also be monitored to determine possible side effects on troglobite populations within the cave system.

The park will continue to use a diver check-in system to track daily cave use. Unauthorized access to the cave system by non-cave certified divers will be prevented for resource as well as safety concerns. The DRP will consult with cave diving organizations when making decisions about cave access.

DRP staff will coordinate with members of the National Speleological Society Cave Diving Section and the North Florida Springs Alliance in developing interpretive programs to educate cave divers about cave preservation and proper cave-diving etiquette. One objective should be the adoption of a series of guidelines for cave divers that identify detrimental activities within cave systems that should be forbidden or discouraged.

### **Natural Communities Management**

#### Goal: Restore and maintain the natural communities/habitats of the park.

The DRP practices natural systems management. In most cases, this entails returning fire to its natural role in fire-dependent natural communities. Other methods to implement this goal include large-scale restoration projects as well as smaller scale natural community improvements. Following are the natural community management objectives and actions recommended for Manatee Springs State Park.

Prescribed Fire Management: Prescribed fire is used to mimic natural lightning-set fires, which are one of the primary natural forces that shaped Florida's ecosystem. Prescribed burning increases the abundance and health of many wildlife species. A large number of Florida's imperiled species of plants and animals are dependent on periodic fire for their continued existence. Fire-dependent natural communities gradually accumulate flammable vegetation; therefore, prescribed fire reduces wildfire hazards by reducing these wild land fuels.

All prescribed burns in the Florida state park system are conducted with authorization from the FDACS, Florida Forest Service (FFS). Wildfire suppression activities in the park are coordinated with the FFS.

# Objective A: Within 10 years, have 1,107 acres of the park maintained within the optimum fire return interval.

Action 1 Develop/update an annual burn plan.

Action 2 Manage fire-dependent communities by burning between 278 - 520 acres annually.

Table 5 contains a list of all fire-dependent natural communities found within the park, their associated acreage and optimal fire return interval, and the annual average target for acres to be burned.

Table 5. Prescribed Fire Management				
Natural Community	Acres	Optimal Fire Return Interval (Years)		
Upland Mixed Woodland	562	2 - 4		
Scrubby Flatwoods	218	3 - 5		
Sandhill	61	2 - 3		
Successional Hardwood Forest	133	2 - 3		
Depression Marsh	30	2 - 10		
Xeric Hammock	101	2 - 4		
Upland Pine	1	2 - 3		
Restoration Natural Community	1	2 - 4		
Annual Target Acreage	278 - 520			

Prescribed fire is planned for each burn zone at the appropriate return interval. The park's burn plan is updated annually because fire management is a dynamic process. To provide adaptive responses to changing conditions, fire management requires careful planning based on annual and very specific burn objectives. Each annual burn plan is developed to support and implement the broader objectives and actions outlined in this 10-year management plan.

Six fire-dependent natural community types occur within the park: sandhill, upland mixed woodland, scrubby flatwoods, xeric hammock, upland pine, and depression marsh. Other natural communities may also be affected to some extent by fire, particularly when they border a fire-maintained community type. Successional hardwood forest is an altered landcover type within the park that has a desired future condition of either upland mixed woodland, upland pine, or sandhill, depending on location. A fire return interval of 2 to 3 years is recommended for these areas. The park contains a small area of restoration natural community that is imbedded within a larger expanse of upland mixed woodland; it should be burned with the surrounding natural community. The xeric hammock natural community in the park is likely derived from advanced successional scrubby flatwoods and sandhill. The recommended fire return interval is 2 to 4 years so that it can be burned with adjacent fire type communities until full restoration to sandhill or scrubby flatwoods is attained. The annual targeted burn acreage for the park is 278 to 520 acres.

The eastern half of the park is dominated by upland mixed woodland, a rare natural community which typically has both longleaf pine and hardwood species as codominants in the canopy. Upland mixed woodland occurs on richer soils than sandhill, and typically has a much richer groundcover. However, upland mixed woodland can quickly become dominated by off-site hardwoods in the absence of fire. Restoration of a natural fire regime to the park's upland mixed woodlands is a high priority.

The scrubby flatwoods community occurs mainly in the southern end of the park. Previous attempts to burn this community have met with varying degrees of

success; however, recent mowing of parts of the scrubby flatwoods has allowed increased penetration by prescribed fires. Additional hardwood removal and mowing will likely be necessary to continue reestablishment of a natural fire regime.

Many species of wildlife and plants within the park are dependent on periodic fires to maintain their natural habitats. Species such as the gopher tortoise have suffered due to past land uses and lack of adequate fire in much of the upland mixed woodland and sandhill areas. As prescribed fire in these areas becomes more frequent, conditions should improve for gopher tortoises and all the species that shelter within gopher tortoise burrows. Other species such as the Sherman's fox squirrel and eastern indigo snake are very rare or absent in the park. Rehabilitation of the fire dependent natural communities will improve conditions for these imperiled species as well. There are many imperiled plant species associated with the upland mixed woodland natural community. Additional imperiled plant species may be discovered during the course of restoration efforts as the groundcover is burned and the canopy opens up.

Park staff will coordinate with local FFS staff in development of a plan that addresses wildfire suppression within the park boundaries. The wildfire suppression plan may contain an element regarding rehabilitation of fire plow lines or other similar impacts of fire suppression.

In order to track fire management activities, the DRP maintains a statewide burn database. The database allows staff to track various aspects of each park's fire management program including individual burn zone histories and fire return intervals, staff training and experience, backlog, etc. The database is also used for burn planning which allows the DRP to document fire management goals and objectives on an annual basis. Each quarter, the database is updated and reports are produced that track progress towards meeting annual burn objectives.

Natural Community Restoration: In some cases, reintroduction and maintenance of natural processes is not enough to reach the desired future conditions for natural communities in the park, and active restoration programs are required. Restoration of altered natural communities to healthy, fully functioning natural landscapes often requires substantial efforts that may include mechanical treatment of vegetation or soils and reintroduction or augmentation of native plants and animals. For the purposes of this management plan, restoration is defined as the process of assisting the recovery and natural functioning of degraded natural communities to desired future condition, including the re-establishment of biodiversity, ecological processes, vegetation structure, and physical characters.

Examples that would qualify as natural community restoration, requiring annual restoration plans, include large mitigation projects, large-scale hardwood removal and timbering activities, roller-chopping, and other large-scale vegetative modifications. The key concept is that restoration projects will go beyond management activities routinely conducted as standard operating procedures such as routine mowing, the reintroduction of fire as a natural process, spot treatments of exotic plants, and small-scale vegetation management.

Following are the natural community/habitat restoration and maintenance actions recommended to create the desired future conditions in the upland mixed woodland, upland pine, sandhill, scrubby flatwoods, depression marsh, and xeric hammock communities (see Desired Future Conditions Map).

# Objective B: Conduct habitat/natural community restoration activities on 68 acres of upland mixed woodland, upland pine, and sandhill natural communities.

Action 1	Develop a restoration plan.
Action 2	Begin to implement the restoration plan.
Action 3	Conduct hardwood treatments, prescribed burns, groundcover
	restoration, and longleaf pine plantings as identified in the
	restoration plan.

Successional hardwood forest occurs in zones 1F, 2A, 2B, 3D, 3G, and 3H. All successional hardwood areas have off-site or overly dense hardwood species mixed with longleaf pines and desirable hardwoods such as southern red oak, turkey oak, sand post oak, and mockernut hickory. Invading hardwood species include sand live oak, live oak, laurel oak, and sweet gum. In some areas, the groundcover is either very suppressed or possibly absent.

The density of offsite or invading hardwood species needs to be reduced while preserving desirable hardwoods and longleaf pines. All hardwood treatments need initial follow-up with prescribed fire within 6 months. Thereafter fire should occur on the shorter end of the fire return interval during the early years of the restoration activities. Longleaf pines will need to be planted in some of the restoration areas. At this time, it is not known if it will be necessary to plant groundcover species. DRP biologists will develop a plan for restoration actions.

Natural Community Improvement: Improvements are similar to restoration but on a smaller, less intense scale. This typically includes small-scale vegetative management activities or minor habitat manipulation. Following are the natural community/habitat improvement actions recommended at the park.

# Objective C: Conduct natural community/habitat improvement activities on 250 acres of upland mixed woodland and upland pine natural communities.

Action 1	Continue habitat improvement activities in the upland mixed
	woodland/upland pine communities in zones 1B, 1C, 1D, and 2A
	including chemical treatment of offsite hardwoods and planting
	longleaf pines as needed.
Action 2	Evaluate zones 1E, 1F, 2B, and 3D and develop and implement
	a plan to chemically or mechanically remove selected offsite

species. Follow up with prescribed fire as soon as the hardwoods

are dead, or within 6 months.

Action 3 Monitor habitat improvement sites for native groundcover recovery, longleaf pine seedling survival, and reappearance of invasive hardwoods.

Action 4 Plant longleaf pines in areas that lack sufficient numbers.

Continue to work with other agencies to develop more detailed soils descriptions relative to natural communities found in the

The upland mixed woodland and upland pine communities are the highest priority for a habitat improvement project at Manatee Springs. An initial community restoration treatment has already been completed in zones 1B, 1D, and part of 1C. Natural community improvement actions are now needed. These zones contain upland pine and upland mixed woodland natural communities with intact, diverse, native groundcover. Treatment of offsite hardwoods in the zones occurred in 2005, and the park subsequently burned the zones several times. Follow-up treatment of remaining offsite hardwoods is needed. The park also needs to plant longleaf pines, particularly where offsite loblolly pines now dominate. It may also be necessary to remove some loblolly pines from these areas. Because of years of fire suppression, the true boundary between upland pine and upland mixed woodland can be difficult to determine. The different community types in the zones will become more clearly delineated as restoration progresses.

park.

Additional selective chemical and mechanical treatment of offsite hardwoods such as laurel oak, sweet gum, sand live oak and live oak is needed in in zones 1C, 1E, 1F, 2A, 2B, and 3D to continue restoration of the upland mixed woodland and upland pine communities.

Prescribed fire is an especially important maintenance and restoration activity for these zones. During the active phase of habitat improvement, the zones should be burned on the shorter end of the fire return interval. After the initial hardwood treatment, zones should be burned within 6 months of treatment, preferably during the winter so that heavy fuel loads do not accumulate and resprouting hardwoods are killed. Once zones have been burned several times after hardwood treatments, the prescribed fire emphasis should be on growing season burns to aid in the control of hardwood sprouts and encourage diversification of groundcover species.

Chemical and mechanical retreatment of hardwood sprouts, particularly where they have a tendency to create fire shadows, will also be a critical part of the maintenance aspect of this habitat improvement project. Monitoring requirements for the project will include checking for the reappearance of hardwood sprouts, tracking the survival of longleaf pine tubelings, and observing the natural regeneration and recovery of the groundcover. In some areas, it may be necessary to replant some groundcover species. This will be determined after evaluating the responses of the upland mixed woodland and upland pine communities to hardwood treatments and fire.

# Objective D: Conduct natural community/habitat improvement activities on 55 acres of sandhill natural community.

- Action 1 Chemically and mechanically treat selected invasive hardwoods such as sand live oak, laurel oak, live oak, and sweetgum.

  Action 2 Burn treated areas in the winter within 6 months after the treatments. Continue to burn these areas on the shorter end of the fire return interval during initial stages of restoration so that large fuel loads do not accumulate.
- Action 3 Monitor the recovery of native groundcover species and determine if areas need supplemental plantings of native groundcover. Plant native groundcover if necessary.
- Action 4 Plant longleaf pines as needed.

Some areas of sandhill in zones 3C and 3H are suppressed by encroaching laurel oaks and other offsite hardwoods due to infrequent fire. These areas need selective treatment of offsite hardwoods including either chemical or mechanical methods followed by more frequent fire. Groundcover species recovery should be monitored after hardwood treatment and fire. It may be necessary to plant additional longleaf pines and/or native groundcover.

# Objective E: Conduct natural community/habitat improvement activities on 107 acres of scrubby flatwoods natural community.

Action 1 Mechanically treat scrubby flatwoods in zones 3A and 3B.

Follow mechanical treatment with prescribed fire within 6 months of the treatment.

Action 3 Evaluate methods to improve the scrubby flatwoods in the Meade Scott tract, including the potential removal of windrows and offsite hardwoods.

The scrubby flatwoods in zones 3A and 3B are overgrown with scrubby oak species, which makes the zone very difficult to burn except under extreme conditions. Mechanical treatment is needed to reduce the stature of scrub oaks and enhance the ability to use fire effectively in the zones and return this community to good condition. Mowing/mechanical treatment should be followed by burning within 6 months. Longleaf pines will be planted in areas that respond well to the treatment. DRP staff will monitor longleaf pine survival. After the mowing and initial prescribed burn treatments, the fire return interval for the scrubby flatwoods at Manatee should be 3 to 5 years (unless scrub-jays recolonize the area, in which case the return interval should be adjusted to fit their ecological needs). The scrubby flatwoods in the Mead-Scott tract (zones 5A and 5B) may also need removal of offsite hardwoods and windrows to improve the effects of prescribed fire.

# Objective F: Conduct natural community/habitat improvement activities on 18 acres of depression marsh natural community.

Action 1 Remove loblolly pines encroaching on depression marshes.

Loblolly pines are invading depression marshes in zones 1D and 1F. In many cases, they have reached a size where prescribed fires will no longer kill them. Water uptake by the invading pines is modifying the natural hydrology of the marshes. The loblolly pines should be felled to prevent further growth. Treatment should be followed by prescribed fire within 6 months.

# Objective G: Conduct natural community/habitat improvement activities on 30 acres of xeric hammock natural community.

Action 1	Evaluate the xeric hammock in zone 2A to determine its original
	natural community.
Action 2	Evaluate xeric hammock in zone 3C and 3E for selective offsite
	hardwood treatment.
Action 3	Develop guidelines for restoring xeric hammock to the original
	natural community where appropriate.

Several areas of xeric hammock occur in the park. Some zones, including 3C and 3E, are indicative of years of fire suppression in a mix of sandhill and upland pine. Other areas that appear to be xeric hammock (part of zone 2A) are less clear in their origin.

In zones 3C and 3E, laurel oak, sand live oak, and other offsite species have encroached into the sandhill habitat in the absence of fire. These areas require selective treatment of offsite hardwoods to allow fire to more effectively penetrate the zone.

Zone 2A needs further evaluation of the xeric hammock before any actions are taken. Aerial photos from the 1930s indicate the habitat appears to be scrubby flatwoods. Guidelines for restoration of this area should be developed, if appropriate, after further evaluation of the zone.

#### Imperiled Species Management

# Goal: Maintain, improve, or restore imperiled species populations and habitats in the park.

The DRP strives to maintain and restore viable populations of imperiled plant and animal species primarily by implementing effective management of natural systems. Single species management is appropriate in state parks when the maintenance, recovery, or restoration of a species or population is complicated due to constraints associated with long-term restoration efforts, unnaturally high mortality, or insufficient habitat. Single species management should be compatible

with the maintenance and restoration of natural processes, and should not imperil other native species or seriously compromise park values.

In the preparation of this management plan, DRP staff consulted with staff of the FWC's Imperiled Species Management or that agency's Regional Biologist and other appropriate federal, state, and local agencies for assistance in developing imperiled animal species management objectives and actions. Likewise, for imperiled plant species, DRP staff consulted with FDACS. Data collected by the USFWS, FWC, FDACS, and FNAI as part of their ongoing research and monitoring programs will be reviewed by park staff periodically to inform management of decisions that may have an impact on imperiled species at the park.

Ongoing inventory and monitoring of imperiled species in the state park system is necessary to meet the DRP's mission. Long-term monitoring is also essential to ensure the effectiveness of resource management programs. Monitoring efforts must be prioritized so that the data collected provides information that can be used to improve or confirm the effectiveness of management actions on conservation priorities. Monitoring intensity must at least be at a level that provides the minimum data needed to make informed decisions to meet conservation goals. Not all imperiled species require intensive monitoring efforts on a regular interval. Priority must be given to those species that can provide valuable data to guide adaptive management practices. Those species selected for specific management action and those that will provide management guidance through regular monitoring are addressed in the objectives below.

# Objective A: Update baseline imperiled species occurrence inventory lists for plants and animals.

Action 1 Continue to inventory the park to update imperiled species lists.

# Objective B: Monitor and document 7 selected imperiled animal species in the park.

- Action 1 Utilize existing monitoring protocols or develop if needed, for 4 selected imperiled animal species, including 3 troglobite species and the Sherman's fox squirrel.
- Action 2 Implement monitoring protocols for 7 imperiled animal species, including those listed in Action 1 above and the Suwannee alligator snapping turtle, Florida scrub-jay and West Indian manatee.

As described in Hydrological Management Objective C, Action 3, DRP staff will work with research divers and the North Florida Springs Alliance to develop and implement monitoring protocols for the Hobbs' cave amphipod, Alachua light-fleeing cave crayfish, and North Florida spider cave crayfish. A protocol will also be developed to record observations of Sherman's fox squirrels and other significant species within or near the park.

The park will continue to assist the North American Freshwater Turtle Research Group with survey and monitoring of freshwater turtles in the park, particularly the Suwannee cooter and Suwannee alligator snapping turtle. Daily monitoring of manatees within the spring run and adjacent Suwannee River will continue. This will allow the park to document seasonal use patterns and continue providing onsite enforcement of manatee protection measures. Data will continue to be shared with other agencies involved in manatee conservation. Staff will also continue to monitor for any signs of Florida scrub-jays within the park, and will inform FWC of any positive survey results.

# Objective C: Monitor and document 2 selected imperiled plant species in the park.

Action 1	Develop monitoring protocols for 2 selected imperiled plant
	species, including Florida milkvine and Florida mountainmint.
Action 2	Implement monitoring protocols for the 2 imperiled plant

species listed in Action 1 above.

Florida milkvine and Florida mountainmint are fire-adapted species native to upland mixed woodland, a rare natural community in north Florida. These plant species will be monitored to document their responses during ongoing restoration efforts in the upland mixed woodlands at Manatee. Monitoring protocols will be developed and implemented using GPS technology to document locations and to estimate population numbers.

### **Exotic Species Management**

Goal: Remove exotic and invasive plants and animals from the park and conduct needed maintenance control.

The DRP actively removes invasive exotic species from state parks, with priority being given to those causing the greatest ecological damage. Removal techniques may include mechanical treatment, herbicides, or biocontrol agents.

# Objective A: Annually treat 1.5 infested acres of exotic plant species in the park.

Action 1	Annually develop/update the exotic plant management work
	plan.

Action 2 Implement the annual work plan by treating 1.5 infested acres in the park annually and continue maintenance and follow-up treatments as needed.

Manatee Springs State Park is fortunate to have very few acres infested with invasive exotic plants. It is possible that staff could completely eradicate invasive exotic plants from the park. All known infestations should be treated every year.

# Objective B: Prevent the introduction and spread of invasive exotic plants into the park.

Action 1 Develop and adopt preventative measures to avoid introduction and spread of invasive exotic plants into the park.

Invasive exotic plants are often introduced or spread to natural areas on equipment, in fill dirt or mulch, and in ornamental plantings. The park should develop and implement a protocol to inspect equipment and fill dirt and ensure that any equipment or materials entering the park is free of exotics.

# Objective C: Survey the entire park for invasive exotics at least 2 times over 10 years.

Action 1 Develop and implement a method to survey the entire park for invasive exotic plants 2 times over the course of 10 years.

In parks such as Manatee Springs where few invasive exotic plants occur, early detection of exotics through vigilant surveying becomes especially important. Park surveys should be conducted with the goal of finding any new infestations quickly so that they can be treated promptly.

# Objective D: Implement control measures on 2 exotic animal species in the park.

- Action 1 Continue to remove feral hogs from the park.
- Action 2 Develop and implement a plan to remove grass carp from the park.

The feral hog rooting that has caused observable damage to native groundcover species and pine trees in the park is increasing. The park should evaluate its current methods of controlling hogs and implement additional methods to increase the number of hogs removed. Efforts should focus on finding methods that capture the entire sounder.

### <u>Cultural Resource Management</u>

Cultural resources are individually unique, and collectively, very challenging for the public land manager whose goal is to preserve and protect them in perpetuity. The DRP will implement the following goals, objectives, and actions, as funding becomes available, to preserve the cultural resources found in Manatee Springs State Park.

### Goal: Protect, preserve and maintain the cultural resources of the park.

The management of cultural resources is often complicated because these resources are irreplaceable and extremely vulnerable to disturbances. The advice of historical and archaeological experts is required in this effort. All activities related to land clearing, ground disturbing activities, major repairs, or additions to historic

structures listed or eligible for listing in the National Register of Historic Places must be submitted to the FDOS, Division of Historical Resources (DHR) for review and comment prior to undertaking the proposed project. Recommendations may include, but are not limited to concurrence with the project as submitted, pretesting of the project site by a certified archaeological monitor, cultural resource assessment survey by a qualified professional archaeologist, and modifications to the proposed project to avoid or mitigate potential adverse effect. In addition, any demolition or substantial alteration to any historic structure or resource must be submitted to the DHR for consultation and the DRP must demonstrate that there is no feasible alternative to removal and must provide a strategy for documentation or salvage of the resource. Florida law further requires that DRP consider the reuse of historic buildings in the park in lieu of new construction and must undertake a cost comparison of new development versus rehabilitation of a building before electing to construct a new or replacement building. This comparison must be accomplished with the assistance of the DHR.

# Objective A: Assess and evaluate 23 of 23 recorded cultural resources in the park.

Action 1 Complete 23 assessments/evaluations of archaeological sites.

Park staff should be familiar with the location of and potential threats to the cultural resources within the park. As part of the assessment process, the park should have records for each site in the park, a plan to visit the sites regularly to check for looting or other damage, and a methodology to record the condition and any changes to the sites.

The DRP will develop and implement a protocol to monitor archaeological sites at Manatee Springs State Park. Frequency of visitation should be based in part on existing threats to the site such as looting, fire line maintenance, and feral hog activity.

No HSRs are recommended for the 3 unrecorded historic structures in the park. No stabilization of historic or archaeological sites is needed at this time.

# Objective B: Compile reliable documentation for all recorded historic and archaeological resources.

- Action 1 Ensure all known sites are recorded or updated in the Florida Master Site File.
- Action 2 Conduct Phase 1 archaeological survey for at least one priority area identified by the predictive model or other previous studies.

Park staff will record the 3 historic structures identified in the Cultural Resources Historic Structures section with the FMSF. Any additional archaeological sites identified within the park will be recorded with the FMSF as well.

The predictive model for Manatee Springs State Park has identified 42 percent of the park as within high sensitivity areas for archaeological sites. If any significant ground disturbance is planned for these areas, a Level 1 survey should be conducted before disturbance begins. Alternatively, if funding is available, a Level 1 survey could be conducted in high sensitivity areas of the park that have not been previously surveyed. Additional knowledge of early homestead sites as well as Native American sites will increase our understanding of both the cultural and natural resources of the park.

# Objective C: Bring 23 of 23 recorded cultural resources into good condition.

- Action 1 Design and implement regular monitoring programs for all cultural sites in the park.
- Action 2 Create and implement a cyclical maintenance program for each cultural resource.

The park should monitor all cultural resources on a regular basis. If a protocol and schedule does not yet exist, park staff will develop and implement one. Staff will develop and implement a maintenance protocol for the historic structures so that their condition does not deteriorate. No restoration is needed for any of the park's archaeological resources at this time.

# **Special Management Considerations**

# **Timber Management Analysis**

Chapters 253 and 259, Florida Statutes, require an assessment of the feasibility of managing timber in land management plans for parcels greater than 1,000 acres if the lead agency determines that timber management is not in conflict with the primary management objectives of the land. Feasibility of harvesting timber at this park during the period covered by this plan was considered in context of the DRP's statutory responsibilities and an analysis of the park's resource needs and values. The long-term management goal for forest communities in the state park system is to maintain or re-establish old-growth characteristics to the degree practicable, with the exception of those communities specifically managed as early successional.

A timber assessment was conducted for Manatee Springs State Park by the FFS in August 2013 (see Addendum 8, Timber Management Assessment).

According to the FFS forester, management zones MS-5A, MS-5B, and MS-5D contain offsite planted slash pines that are 38 years old. The area was site-prepped at the time of planting and the windrows that remain throughout the area contain merchantable offsite hardwoods.

The pines do not need to be thinned at this time. Future restoration will require removal of windrows and slash pines before planting of longleaf pines. Prior to

restoration, a timber harvest plan will be finalized which might include patch clearcuts of slash pine and windrow removal before planting of longleaf pines.

# **Arthropod Control Plan**

Manatee Springs has a current mosquito management plan.

All DRP lands are designated as "environmentally sensitive and biologically highly productive" in accordance with Ch. 388 and Ch. 388.4111 Florida Statutes. If a local mosquito control district proposes a treatment plan, the DRP works with the local mosquito control district to achieve consensus. By policy of DEP since 1987, aerial adulticiding is not allowed, but larviciding and ground adulticiding (truck spraying in public use areas) is typically allowed. The DRP does not authorize new physical alterations of marshes through ditching or water control structures. Mosquito control plans temporarily may be set aside under declared threats to public or animal health, or during a Governor's Emergency Proclamation.

### **Additional Considerations**

DRP has management authority over a 400-foot zone from the edge of mean high water along the Suwannee River where it passes alongside the park. Where emergent wetland vegetation exists, the zone extends waterward 400 feet beyond the vegetation. Within this zone, the park staff may enforce DRP regulations. All wildlife within this zone, with the exception of fish, is protected from harvest, as stated in the Imperiled Species section, above. In addition, pre-cut timber harvesting (deadhead logging) is prohibited within this zone.

### **Resource Management Schedule**

A priority schedule for conducting all management activities that is based on the purposes for which these lands were acquired, and to enhance the resource values, is located in the Implementation Component of this management plan.

### Land Management Review

Section 259.036, Florida Statutes, established land management review teams to determine whether conservation, preservation, and recreation lands titled in the name of the Board of Trustees are being managed for the purposes for which they were acquired and in accordance with their approved land management plans. The DRP considered recommendations of the land management review team and updated this plan accordingly.

Manatee Springs State Park was subject to a land management review on November 7, 2013. The review team made the following determinations:

- The land is being managed for the purpose for which it was acquired.
- The actual management practices, including public access, complied with the management plan for this site.

### LAND USE COMPONENT

#### Introduction

Land use planning and park development decisions for the state park system are based on the dual responsibilities of the Florida Department of Environmental Protection (DEP), Division of Recreation and Parks (DRP). These responsibilities are to preserve representative examples of original natural Florida and its cultural resources, and to provide outdoor recreation opportunities for Florida's citizens and visitors.

The general planning and design process begins with an analysis of the natural and cultural resources of the unit, and then proceeds through the creation of a conceptual land use plan that culminates in the actual design and construction of park facilities. Input to the plan is provided by experts in environmental sciences, cultural resources, park operation and management. Additional input is received through public workshops, and through environmental and recreational-user groups. With this approach, the DRP objective is to provide quality development for resource-based recreation throughout the state with a high level of sensitivity to the natural and cultural resources at each park.

This component of the unit plan includes a brief inventory of the external conditions and the recreational potential of the unit. Existing uses, facilities, special conditions on use, and specific areas within the park that will be given special protection, are identified. The land use component then summarizes the current conceptual land use plan for the park, identifying the existing or proposed activities suited to the resource base of the park. Any new facilities needed to support the proposed activities are expressed in general terms.

### **External Conditions**

An assessment of the conditions that exist beyond the boundaries of the unit can identify any special development problems or opportunities that exist because of the unit's unique setting or environment. This also provides an opportunity to deal systematically with various planning issues such as location, regional demographics, adjacent land uses and park interaction with other facilities. Manatee Springs State Park is located within Levy County on the border of Dixie County about 16 miles west of Trenton and 7 miles west of Chiefland, 13 miles south of Fanning Springs in the north central part of the state. Approximately 96,000 people live within 30 miles of the park (U.S. Census 2010).

According to the U.S. Census Data (2013), approximately 21 percent of residents in Levy County and 15 percent in Dixie County identify as black, Hispanic or Latino, or another minority group. Nearly half of residents in Levy County (48 percent) and Dixie (46 percent) can be described as youth or seniors (U.S. Census 2010). 63 percent of the population in Levy County and 65 percent in Dixie County are of working age (16 to 65) (U.S. Census Bureau

2010). Levy County's per capita personal income was \$29,002 in 2013. Dixie County ranked 64<sup>th</sup> statewide in per capita personal income at \$23,333 (below the statewide average of \$41,497) (U.S. Bureau of Economic Analysis 2013).

The table below identifies significant resource-based recreation opportunities within 15 miles of Manatee Springs State Park.

Table 6. Resource-Based Recreational Opportunities Near Manatee Springs State Park									
Name	Biking	Hiking	Swim/ Beach Access	Boating/ Paddling	Fishing	Wildlife Viewing	Overnight Stay	Hunting	Equestrian Facilities
Fanning Springs State Park (FDEP)	<b>✓</b>	✓	✓	✓	✓	✓	✓		
Nature Coast State Trail	✓	✓				✓			✓
Lower Suwannee National Wildlife Refuge (USFWS)		✓		✓	✓	✓		✓	
Andrews Wildlife Management Area (FWC)		✓		✓	✓	✓		✓	
Devil's Hammock Wildlife Management Area (FWC)		✓		✓	✓			✓	
Log Landing Conservation Area (SRWMD)	✓	✓		✓	✓	✓		<b>✓</b>	✓
Hart Springs Park (Gilchrist County)		✓	<b>✓</b>	<b>✓</b>		<b>✓</b>	<b>√</b>		

The park is located in the North Central Vacation Region, which includes Alachua, Bradford, Columbia, Dixie, Gadsden, Gilchrist, Hamilton, Jefferson, Lafayette, Leon, Levy, Madison, Suwanee, Taylor, Union, and Wakulla counties (Visit Florida 2013). According to the 2013 Florida Visitor Survey, approximately 2 percent of domestic visitors to Florida visited this region. Roughly 95 percent visitors to the region traveled to the North Central Region for leisure purposes. The top activities for domestic visitors were visiting friends or relatives and shopping. Summer was the most popular travel season, but visitation was generally spread throughout the year. Most visitors traveled by non-air (85 percent), reporting an average of 3 nights and spending an average of \$79 per person per day (Visit Florida 2013).

Florida's Statewide Comprehensive Outdoor Recreation Plan (SCORP) indicates that participation rates in this region for freshwater beach activities, saltwater

boat fishing, saltwater and freshwater boat ramp use, freshwater fishing, canoeing/kayaking, visiting archaeological and historic sites, wildlife viewing, picnicking, hiking, camping, off-highway vehicle riding, horseback riding, and hunting are higher than the state average with demand for additional facilities increasing through 2020 (FDEP 2013).

### **Existing Use of Adjacent Lands**

The Suwannee River is the park's west boundary and is also the Dixie-Levy County line. Land in Dixie County is zoned for recreation. A parcel to the southwest is identified for conservation purposes. In Levy County, surrounding properties are used for agriculture and rural residential development. Most of the adjacent property to Manatee Springs State Park consists of low density residential development. A Golf Course and Country Club and a trailer park are located directly east of the state park entrance. The public land directly south of the park boundaries is the Mead-Scott tract, which is owned by the Suwannee River Water Management District but leased and managed by the DRP. The Big Bend Wildlife Management Area lies to the north and south of the park. Currently, the area protects wildlife habitats and serves public outdoor recreation purposes. Prescribed burning, habitat restoration, and invasive exotic species control are all conducted throughout the property.

# Planned Use of Adjacent Lands

Levy and Dixie County lie within Florida's Nature Coast, which also includes Wakulla, Jefferson, Taylor, Citrus, Hernando, and Pasco counties. In 2010, the region had a population of approximately 900,000 people (U.S. Census 2010). The Nature Coast is distinguished by the abundance of outdoor recreational opportunities and scenic beauty. A majority of the coastal area is designated for conservation (NCFRPC 2010). Historically, North Central Florida is one of the least populous regions in the state and has experienced some of the lowest absolute growth in Florida. In 2010, Dixie, Levy, and the six adjacent counties had a population over 820,000 people, of which Dixie and Levy made up 57,201 of that total (U.S. Census 2010). The regional population makes up only 4% of the state's population in 2010.

Residential and commercial development in the City of Chiefland continues to grow proportionately to the region's moderate population growth. In 2016, a private RV campground was developed in Chiefland. Potential impacts from future development include declines in local surface and subsurface water quality, an increase in local traffic, and loss of any remnant natural areas that are not in public ownership. The Suwannee River Watershed has experienced water quality decline as a result of septic waste systems, however, local government conversions to central package and sewer systems will improve water quality. Dominant land uses along the river are silvicultural and agricultural. The Suwannee River Water Management District (SRWMD) is working in cooperation with the Natural Resource Conservation Service (NRCS) to provide incentives and easements to private agricultural landowners to

encourage low impact agricultural and silvicultural practices. Incentives will be focused on the vulnerable high recharge karst landscapes in the Fanning and Manatee springshed (SRWMD 2015).

Land in Dixie County is designated as environmentally sensitive, requiring special planning and treatment regarding land development. Designation as environmentally sensitive land is not a preservation designation, but requires a higher standard of mitigation and protection for proposed land uses as the county's natural areas are deemed regionally significant. For Dixie County, the sensitive natural resources of regional interest are the surrounding springshed and adjacent Suwannee River Corridor. Dixie County has also delineated land along the river within a Category 1 Storm Surge boundary. Adjacent lands in Levy County are identified for agricultural and rural residential future use. Land is focused on agriculture and development is permitted for related accessory and supportive uses. Resource-based recreation, conservation, and very low rural density development are included in this category.

# Florida Greenways and Trails System (FGTS)

The Florida Greenways and Trails System (FGTS) is made up of existing, planned and conceptual non-motorized trails and ecological greenways that form a connected, integrated statewide network. The FGTS serves as a green infrastructure plan for Florida, tying together the greenways and trails plans and planning activities of communities, agencies and non-profit organizations throughout Florida. Trails include paddling, hiking, biking, multi-use and equestrian trails. The Office of Greenways and Trails maintains a priority trails map and gap analysis for the FGTS to focus attention and resources on closing key gaps in the system.

In some cases, existing or planned priority trails run through or are adjacent to state parks, or they may be in close proximity and can be connected by a spur trail. State parks can often serve as trailheads, points-of-interest, and offer amenities such as camping, showers and laundry, providing valuable services for trail users while increasing state park visitation.

Nature Coast State Trail is a 32-mile paved trail providing opportunities for biking, hiking, birding, picnicking and equestrian use running near Fanning Springs. The Suwannee River Wilderness Trail follows the river offering paddling and five river camps along the way.

### **Property Analysis**

Effective planning requires a thorough understanding of the unit's natural and cultural resources. This section describes the resource characteristics and existing uses of the property. The unit's recreation resource elements are examined to identify the opportunities and constraints they present for recreational development. Past and present uses are assessed for their effects on the property, compatibility with the site, and relation to the unit's classification.

### **Recreational Resource Elements**

This section assesses the park's recreational resource elements, those physical qualities that, either singly or in certain combinations, can support various resource-based recreation activities. Breaking down the property into such elements provides a means for measuring the property's capability to support potential recreational activities. This process also analyzes the existing spatial factors that either favor or limit the provision of each activity.

#### Land Area

Within Manatee Springs State Park's 2,455 acres, exists an array of Florida's native natural communities. These natural communities include bottomland forest, floodplain forest, floodplain swamp and sinkholes. These communities are particularly sensitive to recreation activities. The sinkhole community is an excellent feature for interpretation, but the steep slopes associated with this community must be protected from inappropriate use. Most of the present development in the park is concentrated in areas around Manatee Springs, occupied by mesic hammock, upland hardwood forest, and xeric hammock. These natural land areas provide scenic and shaded locations for numerous recreational activities.

### **Water Area**

The two most important water features of the unit are Manatee Springs, a first magnitude spring, and the Suwannee River. Recreational activities are centered on the developed swimming area in the spring, boating, and fishing activities along the spring run and the Suwannee River. SCUBA diving is permitted in the Manatee Headspring as well as Catfish Hotel Sink and Friedman Sink. A boardwalk along the 1,240-linear foot spring run provides visitor access through the floodplain area to the east shoreline of the Suwannee River.

### **Shoreline**

The shoreline along both sides of the run flowing from Manatee Spring totals 2,500 linear feet and is a significant recreational resource for the park. The shoreline of the Suwannee River within the park boundary totals another 18,200 linear feet and is primarily accessed by motor boat or paddling.

# **Natural Scenery**

Manatee Springs, the spring run, and the Suwannee River are the primary visual resources of the park. The boardwalk along the spring run provides access to the run and the river as well as the adjacent floodplain swamp for nature study and observation. Hardwood forest and xeric hammock communities that house the existing recreational development also provide scenic attractions.

### Significant Habitat

The waters of this unit are an important resource for the endangered Florida Manatee. The upland communities are critical for the various species identified in the resource component of this plan.

#### **Natural Features**

The outstanding natural features of the park are the main spring, the adjacent sinkholes, and extensive subterranean aquatic cave system. Interpretation of this area's karst topography is an important aspect of the visitor experience at the park. Based on water quality and flow volume as well as aesthetic value, the spring has been designated a National Natural Landmark by the United States Department of the Interior.

# **Archaeological and Historic Features**

The Florida Master Site File lists 23 archaeological sites and resource groups located within the park. As the site of a first magnitude spring and bordering the historically important transportation corridor of the Suwannee River, Manatee Springs State Park is likely to contain additional archaeological and historic sites. The park's historic resources provide important opportunities for interpreting the cultural inheritance of the park and surrounding region.

### **Assessment of Use**

All legal boundaries, significant natural features, structures, facilities, roads and trails existing in the unit are delineated on the base map (see Base Map). Specific uses made of the unit are briefly described in the following sections.

### Past Uses

Artifacts found at Manatee Springs indicate that the site was occupied by humans as early as 9,000 years ago. Early accounts of the spring site were documented by William Bartram, an early American naturalist who explored Florida in the later 1700s. Homesteaders and their fields occupied the area in the early 1800s and an old military road of the same era traversed what is now the park. Turpentine and logging later likely became prominent uses on the surrounding property and there are indications that cypress was logged from the floodplain swamps along the Suwannee River.

### **Future Land Use and Zoning**

The DRP works with local governments to establish designations that provide both consistency between comprehensive plans and zoning codes and allow typical state park uses and facilities necessary for the provision of resourcebased recreation.

The current future land use designation for the park property is natural reservation, which is designated for conservation purposes for land managed by federal, state, or local government. Park facilities, agricultural activities, forestry uses, and passive recreation are allowed within the district. There are no expected conflicts between the future land use or zoning designations and typical state park land uses.

### **Current Recreational Use and Visitor Programs**

Resource-based outdoor recreation in Florida continually increases in popularity. The growth of Florida's resident and tourist populations brings increasing pressure for access that is more widespread and for denser levels of public use in the natural areas available to the public. Consequently, one of the greatest challenges for public land management today is the balancing of reasonable levels of public access with the need to preserve and enhance the natural and cultural resources of the protected landscapes.

Manatee Springs State Park recorded 308,175 visitors in FY 2016/2017. By DRP estimates, the FY 2016/2017 visitors contributed \$28,990,250 in direct economic impact, the equivalent of adding 464 jobs to the local economy (FDEP 2017). Manatee Springs State Park is part of the Great Florida Birding and Wildlife Trail.

### Other Uses

Clay Landing boat ramp located within the northern part of the park is located on an easement from the Trustees to Levy County, and managed by Levy County for recreation.

### **Protected Zones**

A protected zone is an area of high sensitivity or outstanding character from which most types of development are excluded as a protective measure. Generally, facilities requiring extensive land alteration or resulting in intensive resource use, such as parking lots, camping areas, shops or maintenance areas, are not permitted in protected zones. Facilities with minimal resource impacts, such as trails, interpretive signs and boardwalks are generally allowed. All decisions involving the use of protected zones are made on a case-by-case basis after careful site planning and analysis.

At Manatee Springs State Park, all wetlands and floodplain have been designated as protected zones. Specific community types found within the park's protected zones include: sandhill, upland mixed woodland, alluvial forest, bottomland forest, floodplain swamp, depression marsh, basin swamp, swamp lake, blackwater stream and spring-run stream.

# **Existing Facilities**

The primary use area of Manatee Springs State Park provides access to the park's primary special natural feature – Manatee Spring and spring-run. A boardwalk and hardscape extend parallel along the south bank of the spring run, with designated water entry points. Adjacent to the walkway is a combined restroom-concession building, which features a patio for seating and picnicking. Two medium picnic shelters and a playground are located in the tree-canopied upland area directly south of the spring access. A trail and boardwalk wrap around the east side of the springhead for access to the north bank of the spring run, where a shallow-water swimming area is located. An additional recreational and interpretive asset to the park is a boardwalk between the

Springhead Day Use Area and Suwannee River. The boardwalk leads to a covered overlook and boat docks for visitor and concession use. Two camping areas, Hickory and Magnolia, include 85 standard facility sites throughout three loops. The park also offers one semi-primitive group camp northeast of the support area. Approximately 9 miles of hiking trails extend throughout the park. Boat ramps are available for motorized vessels at Usher Landing, on the south end of the park, and Clay Landing, on the north end of the park. Paddlers can launch from a designated non-motorized ramp on the spring run. Support facilities, including the entrance station, residences, shop, and volunteer camping sites, are located east and northeast of the Springhead Day Use Area (see Base Map).

# **Recreation Facilities**

Springhead Day Use Area

Walkway/Swimming access Paddling launch Concession building Restrooms

Picnic pavilions (2)

Suwannee River Access

Boardwalk (800 feet) Floating boat docks

**Usher and Clay Landings** 

Boat ramps (2)

Support Facilities

Entrance station Staff residences (3) Shop

Volunteer campsites (4)

**Hickory and Magnolia Camping Loops** 

Standard facility campsites (85) Bathhouses (3)

Dump station

**Group Camp Area** 

Outdoor shower Potable water Portable toilet

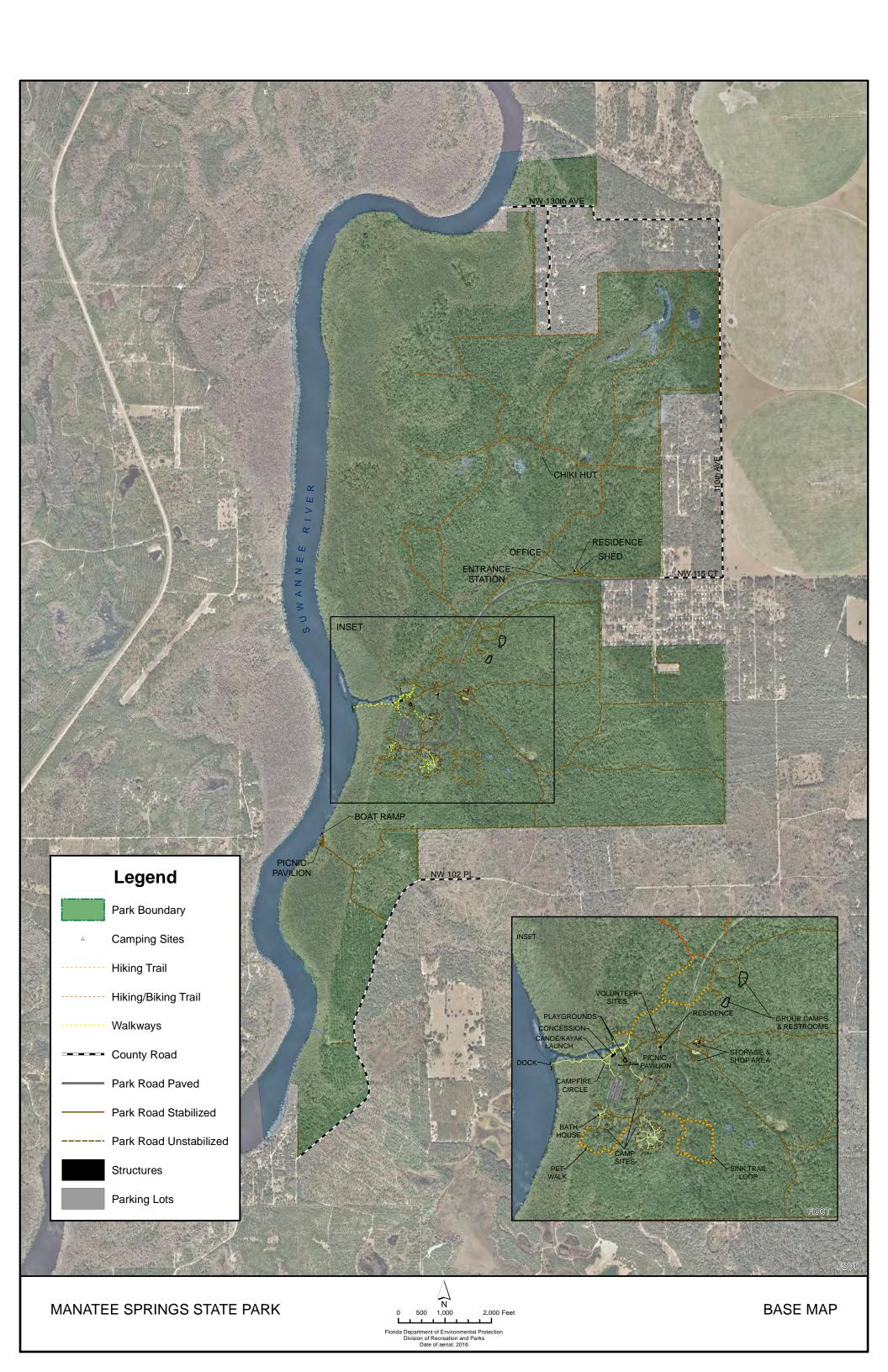
Hiking/Nature Trails

Scenic Trail (9.1 miles)

**Catfish Hotel & Friedman Sinkholes** 

Access steps

Interpretive kiosks (2)



# **Conceptual Land Use Plan**

The following narrative represents the current conceptual land use proposal for this park. The conceptual land use plan is the long-term, optimal development plan for the park, based on current conditions and knowledge of the park's resources, landscape and social setting (see Conceptual Land Use Plan). The conceptual land use plan is modified or amended, as new information becomes available regarding the park's natural and cultural resources or trends in recreational uses, in order to adapt to changing conditions. Additionally, the acquisition of new parkland may provide opportunities for alternative or expanded land uses. The DRP develops a detailed development plan for the park and a site plan for specific facilities based on this conceptual land use plan, as funding becomes available.

During the development of the conceptual land use plan, the DRP assessed the potential impact of proposed uses or development on the park resources and applied that analysis to determine the future physical plan of the park as well as the scale and character of proposed development. Potential resource impacts are also identified and assessed as part of the site planning process once funding is available for facility development. At that stage, design elements (such as existing topography and vegetation, sewage disposal and stormwater management) and design constraints (such as imperiled species or cultural site locations) are investigated in greater detail. Municipal sewer connections, advanced wastewater treatment or best available technology systems are applied for on-site sewage disposal. Creation of impervious surfaces is minimized to the greatest extent feasible to limit the need for stormwater management systems, and all facilities are designed and constructed using best management practices to limit and avoid resource impacts. Federal, state and local permit and regulatory requirements are addressed during facility development. This includes the design of all new park facilities consistent with the universal access requirements of the Americans with Disabilities Act (ADA). After new facilities are constructed, park staff monitors conditions to ensure that impacts remain within acceptable levels.

### **Potential Uses**

# **Public Access and Recreational Opportunities**

Goal: Provide public access and recreational opportunities in the park.

The existing recreational activities and programs of this state park are appropriate to the natural and cultural resources contained in the park and should be continued. New and/or improved activities and programs are also recommended and discussed below.

Objective: Maintain the park's current recreational carrying capacity of 2,521 users per day.

The park consistently maintains a high rate of visitation throughout the year. Visitor activities are most popularly swimming and snorkeling over the main

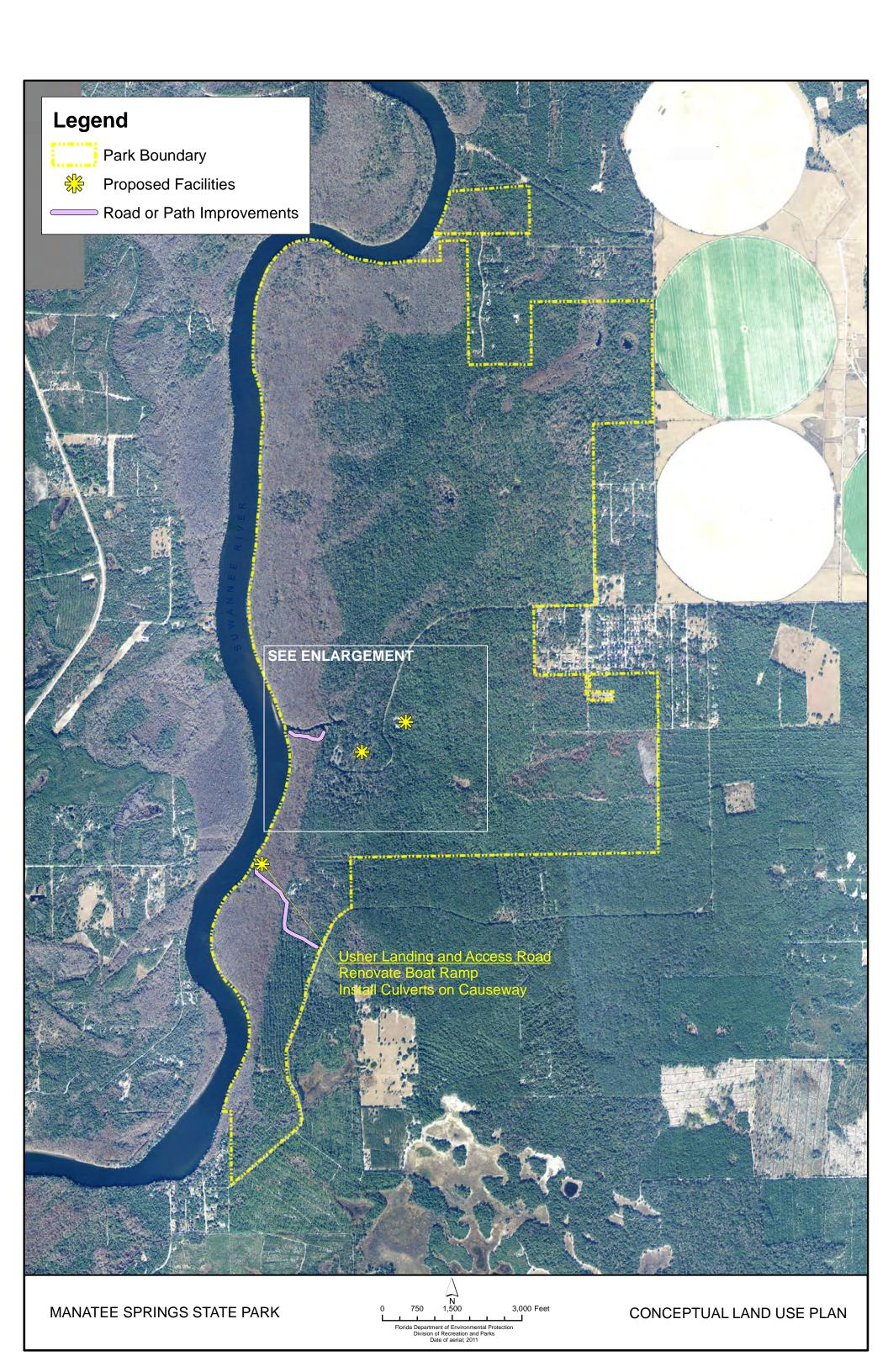
spring and throughout the spring run from the Springhead Day Use Area. SCUBA diving is also popular in the main springhead and Catfish Hotel and Friedman sinkholes. Many visitors enjoy picnicking and hiking in the park's upland areas. Boaters frequently arrive by way of the floating dock on the Suwannee River or launch on the Suwannee River from Usher Landing. Paddlers also access the Suwannee River by a launch on the spring run. The park additionally maintains a high capacity for overnight visitors in the three standard facility camping loops and one semi-primitive group camp.

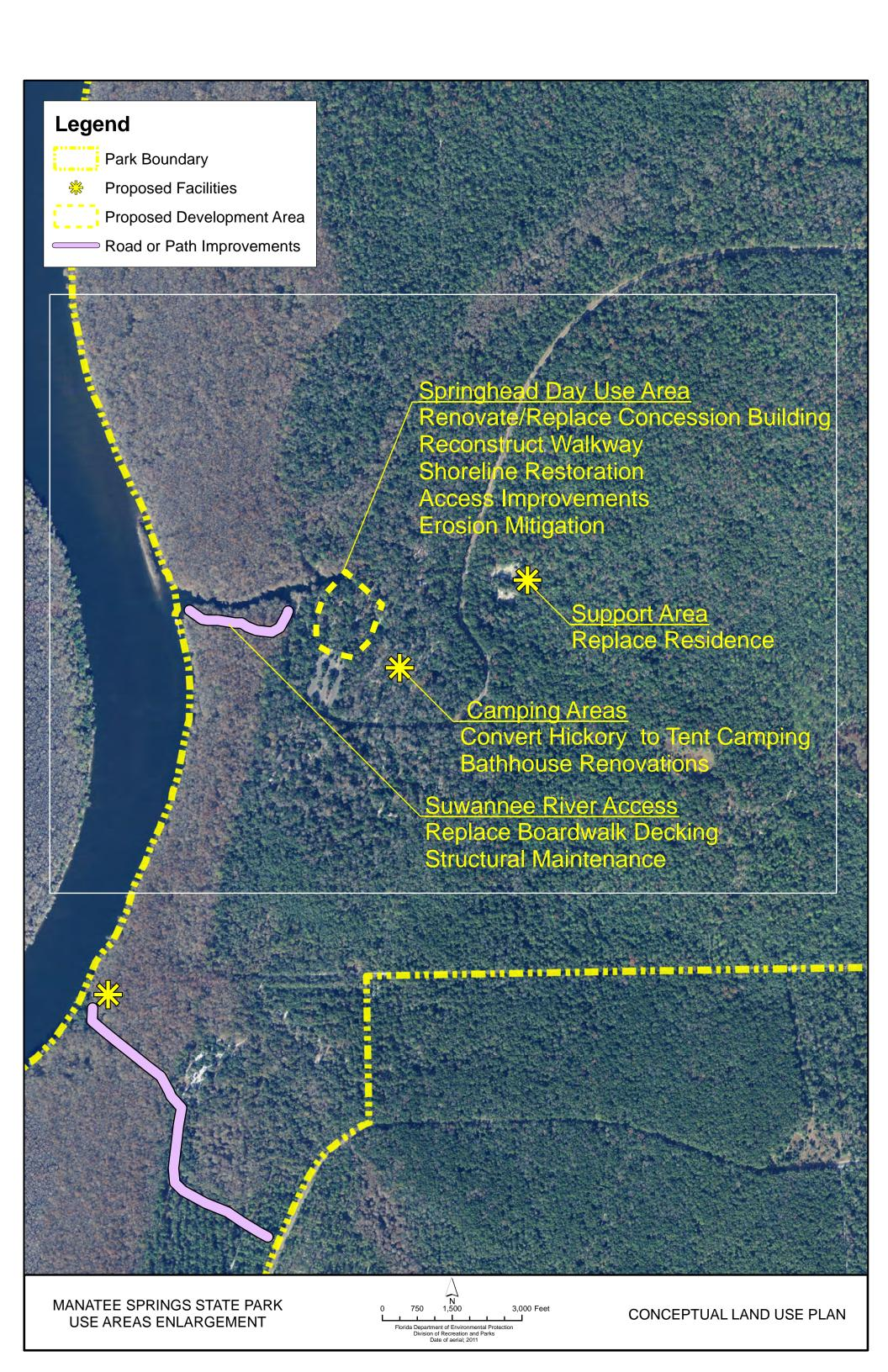
# Objective: Expand the park's recreational carrying capacity by 0 users per day.

All proposed facility improvements for this ten-year planning period are intended to maintain existing levels of service and improve the quality of the visitor experience. New use areas or recreational opportunities are not proposed at this time.

# Objective: Continue to provide the current repertoire of 12 interpretive, educational and recreational programs on a regular basis.

The Birding Walk is an interpretive program to introduce visitors to bird watching. Camping 101 is an educational workshop to teach camping skills to current and prospective campers. During manatee season, Manatee Q & A, is a roving interpretive program on manatees. Active interpretation is provided by park staff at the headspring and on the Suwannee River docks where manatees can be viewed. A staffed interpretive table at the Springhead Day Use Area regularly provides information on the park's natural and cultural resources. The Natural Community Restoration Interpretive Program is a hands-on field program, allowing visitors to work in the field with DRP staff to learn about natural community restoration. Similarly, the Prescribed Fire Interpretive Program introduces visitors to principles of fire ecology and prescribed burning. The Nature Photography Walk is a guided walk to provide education on techniques of nature photography. The North Trail Wagon Ride is a rangerguided interpretive tram ride around the 2.2-mile loop of the North Trail, focusing on natural communities of the North Trail Area of the park. The North Trail Walk-n-Talk is a ranger guided walk around the 2.2-mile loop of the North Trail, also educating visitors on natural communities along the North Trail. The Spring System Walk is a guided tour of the headspring and spring run, with interpretation of the park's karst geology. Build a Manatee is an artistic craft program for children to learn about the species. The Scavenger Hunt is a family-oriented activity centered around the Springhead Day Use Area. Offered by the concession, guided paddling and boat tours are lead along the Suwannee River to interpret the park's extensive floodplain swamp and alluvial forest communities. The park also celebrates Clay Landing Days which interprets early European settler and Seminole history along the Suwannee River.





# Objective: Develop 1 new interpretive, educational and recreational program.

The park offers significant opportunities for interpretation and outreach. In order to coordinate and focus interpretive programming at the park, development of an interpretive master plan is recommended. One additional visitor program should be developed. Program topics could include an expanded spring hydrology and ecosystems program that informs residents about the underlying karst geology of the entire park, and biota of springs and sinks, using an interpretive parkwide walk that traces the mapped cave system from the surface. Such a program would expand passive recreational activities and contribute to the opportunities for wildlife viewing and nature study that are offered at the park.

# Proposed Facilities

# **Capital Facilities and Infrastructure**

Goal: Develop and maintain the capital facilities and infrastructure necessary to implement the recommendations of the management plan.

The existing facilities of this state park are appropriate to the natural and cultural resources contained in the park and should be maintained. New construction, as discussed further below, is recommended to improve the quality and safety of the recreational opportunities, to improve the protection of park resources, and to streamline the efficiency of park operations. The following is a summary of improved and renovated facilities needed to implement the conceptual land use plan for Manatee Springs State Park:

### Objective: Maintain all public and support facilities in the park.

All capital facilities, trails and roads within the park will be kept in proper condition through the daily or regular work of park staff and/or contracted help.

# Objective: Improve/repair 8 existing facilities and a .5-mile road.

Major repair projects for park facilities may be accomplished within the ten-year term of this management plan, if funding is made available. These include the modification of existing park facilities to bring them into compliance with the Americans with Disabilities Act (a top priority for all facilities maintained by DRP). The following discussions of other recommended improvements and repairs are organized by use area within the park.

### Springhead Day Use Area

Restrooms and Concession Building

Repairs, renovations, or replacement of the day use restroom-concession building are recommended. The restrooms are significantly aged, poor condition and do not meet the level of service required for the use area's high visitor

volume. The concession building annex is in fair condition, but should be upgraded to better accommodate concessionaire and visitor use. Paved walkways along the spring run and adjacent to the restroom-concession building require upgrades for ADA compliance. If the building is replaced, structure should retain approximately the same footprint area and additional setback from the spring run should be considered.

### Spring Run Walkway and Swimming Access

Walls and walkways along the south bank of the spring run need repair/renovation due to erosion and structural degradation. Design elements should prioritize protection and restoration of the spring run's sensitive resources and facilitate safe water access. Previous engineering studies (Jones Edmunds and Associates 2007) have been conducted for reconstruction of the walkway and restoration of the natural shoreline along the spring run.

Shallow-water swimming access, located on the north bank of the spring run, is eroded and requires access and safety improvements. Accessibility and safety improvements at this site are recommended, potentially including installation of mobi-mat. Restoration of cypress and aquatic vegetation at this site is recommended, which will mitigate erosion and enhance the appearance of the viewshed. An alternative shallow-water access point on the south bank of the spring run should be evaluated during reconstruction of the walkway.

### **Suwannee River Access**

As a significant recreational and interpretive asset of the park, maintenance of the Suwannee River Boardwalk's support structure and decking should be prioritized. Decking on the boardwalk will require replacement within this tenyear planning period.

# **Camping Areas**

### Hickory Loop

The Hickory loop of the park's campground requires modification to address ongoing erosion and runoff into the Manatee Springshed. As a sensitive karst area, large vehicular traffic for RVs and camper trailers risk impacts to spring conduits and the adjacent sinkhole features, Sue Sink and Catfish Hotel. To reduce impacts to the karst area, conversion of the 20-site Hickory Loop to tent-only is recommended. Conversion to tent-only camping would allow vegetative buffers between sites to regenerate and provide a unique recreational opportunity for Florida's Central West Region. Replacement of the bathhouse in the Hickory Loop and connection to Levy County sewer are recommended.

# Magnolia Loops

Replacement of the bathhouse in Magnolia Loop 2 and connection to Levy County sewer are recommended for the next ten-year planning period.

### Group Camp

The group camp is currently served by a portable toilet. This amenity should be replaced with a small permanent restroom.

# **Usher Landing**

The park road that leads to Usher Landing is a low-profile unpaved causeway that traverses approximately a half-mile of floodplain swamp and alluvial forest. The causeway interrupts the natural hydrology of these communities, and during high-water events, the causeway becomes impassable for visitors. Installations of additional culverts or alternative methods of improving water flow are recommended to minimize the hydrological impediment and frequency of washouts. Segments of other roads leading to the causeway, located between the park's south boundary and the landing, may require installation of low water crossings. At Usher Landing, the paved boat ramp has subsided and fractured. Replacement of the boat ramp with improved accessibility is recommended.

# **Support Facilities**

The park manager's residence has aged significantly and is considered in fair condition. It was built in 1961 and shows structural integrity. Improvements are needed to bring the structure into good condition and to provide optimal staff support. Renovation of the park manager's residence is recommended. The volunteer campsites located adjacent to the residence should be relocated to the cleared site of a former residence trailer.

# **Facilities Development**

Preliminary cost estimates for these recommended facilities and improvements are provided in the Ten-Year Implementation Schedule and Cost Estimates (Table 7) located in the Implementation Component of this plan. These cost estimates are based on the most cost-effective construction standards available at this time. The preliminary estimates are provided to assist DRP in budgeting future park improvements, and may be revised as more information is collected through the planning and design processes. New facilities and improvements to existing facilities recommended by the plan include:

# **Springhead Day Use Area**

Upgrade restrooms and concession building Replace spring run walkway and swimming access

#### **Suwannee River Access**

Replace boardwalk decking

**Camping Areas** 

Hickory Loop
Convert to tent camping

Replace bathhouse

Magnolia Loops
Replace bathhouse

Group Camp

Construct small permanent restroom

### **Usher Landing**

Install culverts and low water crossings on access roads Replace paved boat ramp

# **Support Facilities**

Renovate park manager's residence

#### **Parkwide**

Connect restrooms/bathhouses to Levy County sewer

# **Recreational Carrying Capacity**

Carrying capacity is an estimate of the number of users a recreation resource or facility can accommodate and still provide a high quality recreational experience and preserve the natural values of the site. The carrying capacity of a unit is determined by identifying the land and water requirements for each recreation activity at the unit, and then applying these requirements to the unit's land and water base. Next, guidelines are applied which estimate the physical capacity of the unit's natural communities to withstand recreational uses without significant degradation. This analysis identifies a range within which the carrying capacity most appropriate to the specific activity, the activity site and the unit's classification is selected (see Table 7).

The recreational carrying capacity for this park is a preliminary estimate of the number of users the unit could accommodate after the current conceptual development program has been implemented. When developed, the proposed new facilities would approximately increase the unit's carrying capacity as shown in Table 7.

Table 7.	Recreat	ional Ca	arrying (	Capacity	у		
Use Area/ Activity	Existing Capacity		Propos Addition	Proposed Additional Capacity		Estimated Total Recreational Capacity	
	One	Daily	One	Daily	One	Daily	
	Time	Daily	Time	Dany	Time	Daily	
	Time		111110		Tillio		
Springhead Use Area							
Swimming/Snorkeling	50	300			50	300	
Open Water/Cavern Diving	18	36			18	36	
Manatee/Catfish Cave	16	48			16	48	
Diving							
Paddling (River)	40	120			40	120	
Picnicking	220	440			220	440	
Suwannee River Access							
Boardwalk	40	440			40	440	
Boat Docking	5	20			5	20	
Friedman Sink							
Cave Diving	4	12			4	12	
Trails							
Parkwide Hiking/Cycling	60	240			60	240	
Camping Areas							
Hickory and Magnolia	680	680			680	680	
Loops							
Group Camp	35	35			35	35	
Usher Landing							
Boating	30	150			30	150	
Total	1,198	2,521			1,198	2,521	

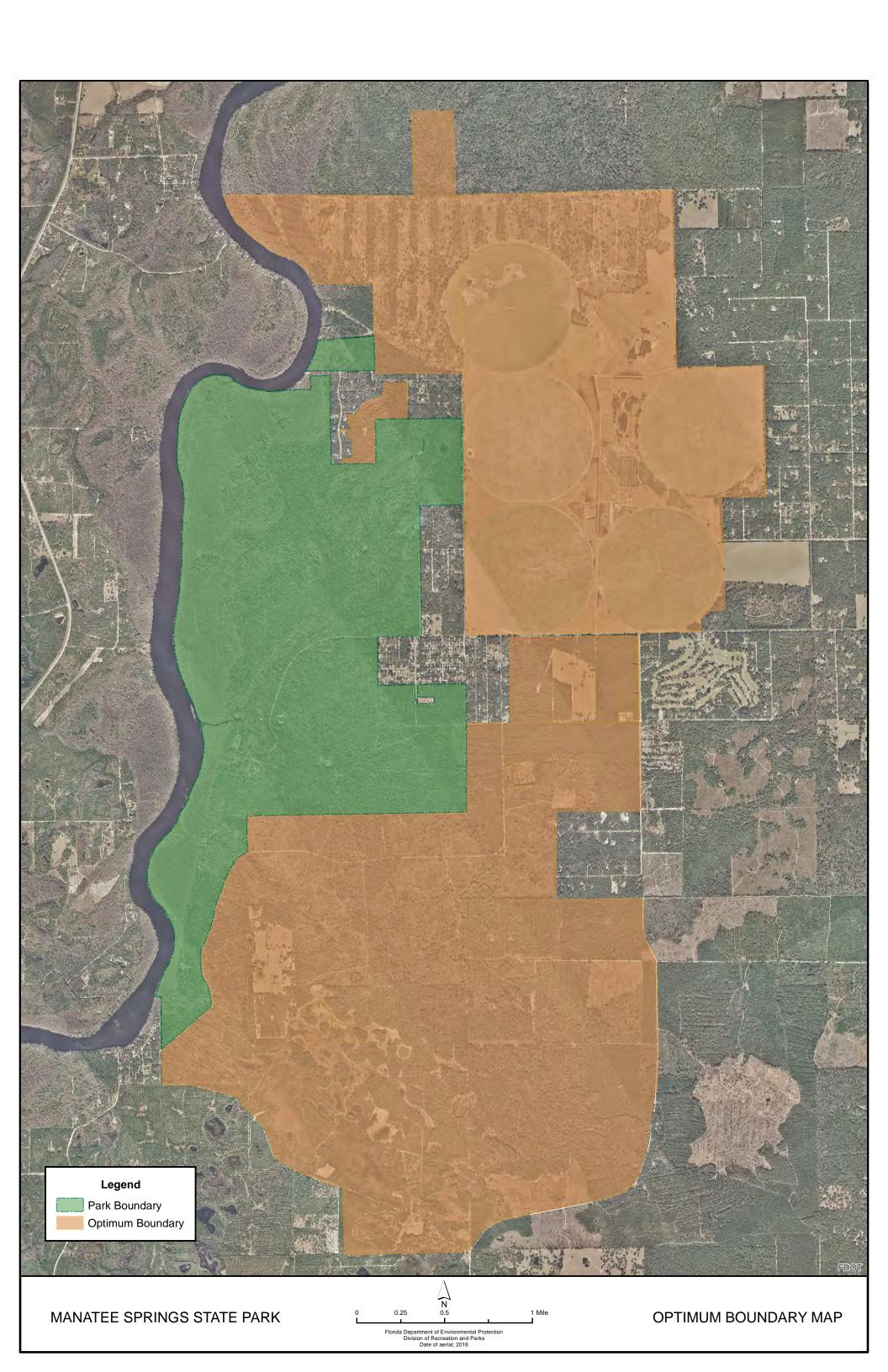
# **Optimum Boundary**

The optimum boundary map reflects lands considered desirable for direct management by the DRP as part of the state park. These parcels may include public or privately-owned land that would improve the continuity of existing parklands, provide the most efficient boundary configuration, improve access to the park, provide additional natural and cultural resource protection or allow for future expansion of recreational activities. Parklands that are potentially surplus to the management needs of DRP are also identified. As additional needs are identified through park use, development, and research, and as land use changes on adjacent property, modification of the park's optimum boundary may be necessary.

Identification of parcels on the optimum boundary map is intended solely for planning purposes. It is not to be used in connection with any regulatory purposes. Any party or governmental entity should not use a property's identification on the optimum boundary map to reduce or restrict the lawful rights of private landowners. Identification on the map does not empower or suggest that any government entity should impose additional or more restrictive environmental land use or zoning regulations. Identification should not be used as the basis for permit denial or imposition of permit conditions.

Approximately 3,750 acres southeast of the park are recommended for addition to the park to enhance management and resource conservation. Known conduits of the spring system extend between the Manatee headspring within the park and the identified lands southeast of the park boundary. Approximately 2,850 acres of agricultural fields adjacent to the park's northeast boundary and extending to the Suwannee River are also recommended for inclusion within the park's optimum boundary. The cleared landscape of this agricultural area has high potential for longleaf pine restoration and would provide water quality protection for a large portion of the Manatee Springs recharge area. These lands also contain wetlands that are hydrologically linked to the Manatee spring system and Suwannee River. Acquisition of this area would additionally connect Manatee Springs State Park to the south boundary of the FWC Andrews Wildlife Management Area.

For the purpose of incorporating and protecting submerged resources, the park boundary should be extended to an area of the Suwannee River within a 50-foot radius of the existing park boundary at the terminus of the spring-run stream. Management of this site would also facilitate operation of the park's boat docks and protection of manatees. At this time, no lands are considered surplus to the needs of the park.



### IMPLEMENTATION COMPONENT

The resource management and land use components of this management plan provide a thorough inventory of the park's natural, cultural and recreational resources. They outline the park's management needs and problems, and recommend both short and long-term objectives and actions to meet those needs. The implementation component addresses the administrative goal for the park and reports on the Division of Recreation and Parks (DRP) progress toward achieving resource management, operational and capital improvement goals and objectives since approval of the previous management plan for this park. This component also compiles the management goals, objectives and actions expressed in the separate parts of this management plan for easy review. Estimated costs for the ten-year period of this plan are provided for each action and objective, and the costs are summarized under standard categories of land management activities.

### MANAGEMENT PROGRESS

Since the approval of the last management plan for Manatee Springs State Park in 2004, significant work has been accomplished and progress made towards meeting the DRP's management objectives for the park. These accomplishments fall within four of the five general categories that encompass the mission of the park and the DRP.

# **Park Administration and Operations**

- Consolidation of Fanning Springs State Park and Manatee Springs State Park administrative positions into one position has streamlined administrative functions and reduced budget expenditures.
- Since 2009, more than 48,000 volunteer hours have been contributed to assist the park with maintenance, visitor services, administration, interpretation, protection and resource management activities.
- The Manatee/Fanning Springs Ambassador, an educational outreach coordinator, was funded by FDEP Springs Initiative funded (\$17,000/year) from 2003-2010.
- From 2007-2011, FWC and FDEP provided funds for a coordinator to facilitate the Manatee and Fanning Springs Working Group.

### **Resource Management**

### **Natural Resources**

- The park burned 3,878 acres and 97% of fire type acreage is in rotation.
- Treated 305 acres of invasive exotic plants.
- Removed 358 feral hogs.
- Surveyed all management zones of the park for invasive exotic plants.
- Tracked all prescribed fire, mechanical treatment, and invasive-exotic plant treatment and surveys in a statewide database.
- Planted 143 acres of longleaf pine trees.
- Planted 6.25 acres of wiregrass.
- Treated 40 acres of off-site hardwoods.
- Initiated a contract to mow 143 acres of scrubby flatwoods.

- King's hairstreak (*Satyrium kingi*), an imperiled species of skipper, was documented within the park.
- The North American Freshwater Turtle Research Group (NAFTRG) initiated a long-term monitoring project of fresh water turtles in the park with FPS support.
- Ongoing surveys of the aquatic cave system have provided more accurate data and new exploration mapped more than 2,529 additional feet of the cave system.
- Since 1998, park and district staff and volunteers have cooperated with FWC and USFWS to document manatee sightings at the park.
- From 2000-2007, FDEP conducted eco-summary studies to monitor water quality and several ecological health parameters of Manatee Springs.
- From 2001 to present, SRWMD and USGS have monitored daily spring discharge at a permanent satellite telemetry station at Manatee Springs.
- Minimum Flows and Levels were established for Manatee Springs.
- In 2005, FDEP Springs Initiative funded Florida Geological Survey to conduct a bathymetric study of Manatee Springs and its spring-run stream.
- In 2006, FDEP Florida Geological Survey funded and implemented a geophysical study to further delineate and understand the Manatee Springshed.
- In 2008, FDEP Springs Initiative funded an ecosystem level study at 12 major Florida Springs including Manatee.
- From 2009 to present, park staff have monitored daily spring water clarity in Manatee Springs.
- In 2010, FDEP conducted rapid periphyton surveys (RPS) to monitor and characterize algae loads at Manatee Springs.

# **Cultural Resources**

- Completed a predictive model for the park in 2011.
- Submitted 10 new sites to the FMSF.
- In addition to documenting many of the park's new cultural sites, park staff provided historic information to aid interpretation and development of new interpretive signs.

### **Recreation and Visitor Services**

- Constructed an RV pull-off area on the entrance road to improve traffic flow into the park.
- Improved access to the children's beach and controlled erosion through planting of native vegetation.
- Added sidewalks to connect the parking area to the concessionaire building.
- Developed interpretive signs about the aquatic cave system at Sue Sink and other areas.
- In 2009, FDEP Springs Initiative funded a reprint of "Let's Protect Manatee Springs" brochure.

#### Park Facilities

- Exterior of concession building was renovated with a new roof and stucco siding.
- Road to paddling launch was rerouted and landscaped to reduce runoff into the spring run.
- Magnolia 2 Campground bathhouse and waterfront bathhouse septic systems were converted to aerobic treatment and the drainfield was relocated away from cave system conduits.
- Magnolia 1 Campground loop was renovated with a new sewer system, bathhouse, waterless urinals and site power and sewer hookups.
- Installed a new roof on APM residence and interior renovations to PM residence.
- Upgraded electric panel at the shop.
- In 2006, FDEP Springs Initiative funded Manatee Springs Basin road signs.
- In 2007, FDEP Springs Initiative funded visitor area erosion stabilization.
- In 2008, FDEP Springs Initiative funded a Manatee Spring shoreline restoration engineering study.

### MANAGEMENT PLAN IMPLEMENTATION

This management plan is written for a timeframe of ten years, as required by Section 253.034, Florida Statutes. The Ten-Year Implementation Schedule and Cost Estimates (Table 8) summarizes the management goals, objectives and actions that are recommended for implementation over this period, and beyond. Measures are identified for assessing progress toward completing each objective and action. A time frame for completing each objective and action is provided. Preliminary cost estimates for each action are provided and the estimated total costs to complete each objective are computed. Finally, all costs are consolidated under the following five standard land management categories: Resource Management, Administration and Support, Capital Improvements, Recreation Visitor Services and Law Enforcement.

Many of the actions identified in the plan can be implemented using existing staff and funding. However, a number of continuing activities and new activities with measurable quantity targets and projected completion dates are identified that cannot be completed during the life of this plan unless additional resources for these purposes are provided. The plan's recommended actions, time frames and cost estimates will guide the DRP's planning and budgeting activities over the period of this plan. It must be noted that these recommendations are based on the information that exists at the time the plan was prepared. A high degree of adaptability and flexibility must be built into this process to ensure that the DRP can adjust to changes in the availability of funds, improved understanding of the park's natural and cultural resources, and changes in statewide land management issues, priorities and policies.

Statewide priorities for all aspects of land management are evaluated each year as part of the process for developing the DRP's annual legislative budget requests. When preparing these annual requests, the DRP considers the needs and priorities

of the entire state park system and the projected availability of funding from all sources during the upcoming fiscal year. In addition to annual legislative appropriations, the DRP pursues supplemental sources of funds and staff resources wherever possible, including grants, volunteers and partnerships with other entities. The DRP's ability to accomplish the specific actions identified in the plan will be determined largely by the availability of funds and staff for these purposes, which may vary from year to year. Consequently, the target schedules and estimated costs identified in Table 8 may need to be adjusted during the ten-year management planning cycle.

# Table 8 Manatee Springs State Park Ten-Year Implementation Schedule and Cost Estimates Sheet 1 of 8

# NOTE: THE DIVISION'S ABILITY TO COMPLETE THE OBJECTIVES OUTLINED BY THE MANAGEMENT PLAN IS CONTINGENT ON THE AVAILABILITY OF FUNDING AND OTHER RESOURCES FOR THESE PURPOSES.

Goal I: Provi	de administrative support for all park functions.	Measure	Planning Period	Estimated Manpower and Expense Cost* (10-years)
Objective A	Continue day-to-day administrative support at current levels.	Administrative support ongoing	С	\$128,905
Objective B	Expand administrative support as new lands are acquired, new facilities are developed, or as other needs arise.	Administrative support expanded	С	\$170,200
	ect water quality and quantity in the park, restore hydrology to the extent feasible, and restored condition.	Measure	Planning Period	Estimated Manpower and Expense Cost* (10-years)
Objective A	Conduct/obtain an assessment of the park's hydrological needs.	Assessment conducted	С	\$44,000
Action 1	Continue to cooperate with other agencies and independent researchers in hydrological research and monitoring programs.		С	\$3,500
Action 2	Continue to monitor surface and groundwater quality at Manatee Springs and track water quality changes.		С	\$1,000
Action 3	Continue to monitor all onsite sewage treatment and disposal systems (OSTDS) in the park for evidence of detrimental impacts to water quality in the aquatic cave system.		С	\$5,500
Action 4	Continue to monitor land use or zoning changes in the region and offer comments as appropriate.		С	\$2,000
Action 5	Continue to cooperate with the SRWMD in monitoring Manatee Spring for compliance with established MFLs in order to ensure maintenance of historic flows.		С	\$2,000
Action 6	Perform dye trace studies within the Manatee springshed to further understand karst connections and determine groundwater sources for the spring and for other karst features in the park.		UFN	\$30,000

# Table 8 Manatee Springs State Park Ten-Year Implementation Schedule and Cost Estimates Sheet 2 of 8

CONTINGENT ON THE AVAILABILITY OF FUNDING AND OTHER RESOURCES FOR THESE PURPOSES.  Objective B Restore natural hydrological conditions and function to approximately 3.17 acres of spring-run stream, 33,000 feet of aquatic cave passages, and 7 acres of floodplain restoration underway swamp. alluvial forest and basin swamp natural communities.  Action 1 Continue to coordinate with agencies responsible for the protection and improvement of hydrological resources within the Manatee springshed.  Action 2 Examine the feasibility of conducting experimental plantings of submerged aquatic vegetation in the spring and spring-run stream.  Action 3 Annually survey the spring-run stream for submerged aquatic vegetation.  C Action 4 Seek necessary approvals and funding opportunities to implement the Manatee Springs Shoreline Restoration Project.
spring-run stream, 33,000 feet of aquatic cave passages, and 7 acres of floodplain swamp. alluvial forest and basin swamp natural communities.  Action 1 Continue to coordinate with agencies responsible for the protection and improvement of hydrological resources within the Manatee springshed.  Action 2 Examine the feasibility of conducting experimental plantings of submerged aquatic vegetation in the spring and spring-run stream.  Action 3 Annually survey the spring-run stream for submerged aquatic vegetation.  C Action 4 Seek necessary approvals and funding opportunities to implement the Manatee Springs Shoreline Restoration Project.
swamp, alluvial forest and basin swamp natural communities.  Action 1 Continue to coordinate with agencies responsible for the protection and improvement of hydrological resources within the Manatee springshed.  Action 2 Examine the feasibility of conducting experimental plantings of submerged aquatic vegetation in the spring and spring-run stream.  Action 3 Annually survey the spring-run stream for submerged aquatic vegetation.  Action 4 Seek necessary approvals and funding opportunities to implement the Manatee Springs Shoreline Restoration Project.
Action 1 Continue to coordinate with agencies responsible for the protection and improvement of hydrological resources within the Manatee springshed.  Action 2 Examine the feasibility of conducting experimental plantings of submerged aquatic vegetation in the spring and spring-run stream.  Action 3 Annually survey the spring-run stream for submerged aquatic vegetation.  Action 4 Seek necessary approvals and funding opportunities to implement the Manatee Springs Shoreline Restoration Project.
resources within the Manatee springshed.  Action 2 Examine the feasibility of conducting experimental plantings of submerged aquatic vegetation in the spring and spring-run stream.  Action 3 Annually survey the spring-run stream for submerged aquatic vegetation.  Action 4 Seek necessary approvals and funding opportunities to implement the Manatee Springs Shoreline Restoration Project.
Action 2 Examine the feasibility of conducting experimental plantings of submerged aquatic vegetation in the spring and spring-run stream.  Action 3 Annually survey the spring-run stream for submerged aqautic vegetation.  Action 4 Seek necessary approvals and funding opportunities to implement the Manatee Springs Shoreline Restoration Project.  LT  UFN
spring and spring-run stream.  Action 3 Annually survey the spring-run stream for submerged aqautic vegetation.  Action 4 Seek necessary approvals and funding opportunities to implement the Manatee Springs Shoreline  Restoration Project.  C  UFN
Action 3 Annually survey the spring-run stream for submerged aqautic vegetation.  Action 4 Seek necessary approvals and funding opportunities to implement the Manatee Springs Shoreline Restoration Project.  C UFN
Action 4 Seek necessary approvals and funding opportunities to implement the Manatee Springs Shoreline  Restoration Project.  UFN
Restoration Project.
A.C
Action 5 Pursue outreach opportunities and develop programming to educate the public about anthropogenic LT
impacts to the Manatee/Fanning springshed.
Action 6 Maintain semi-regular monitoring of historic locations within the Manatee cave system to track
physical and biological changes.
Action 7 Continue to coordinate with and assist FDEP, SRWMD and independent researchers in the monitoring
of water quality and quantity in open water karst features in the park.
Action 8 Seek funding to upgrade all remaining park septic systems to advanced treatment technology.  UFN \$2
Action 9 Determine if the culverts on the Scenic Trail and along the north boundary of the park are adequate
in size, number and height above grad to allow necessary water flow between wetlands.
Objective C Monitor impacts of visitor use on the aquatic cave system.
Action 1 Continue to monitor cave diving activities to determine the relationship between intensity of visitor C
use and ecological health of the aquatic cave system.
Action 2 Seek the expertise of cave experts in instituting a semi-annual monitoring program for tracking
troglobite populations and diver impacts within the Manatee aquatic cave system.

# Table 8 Manatee Springs State Park Ten-Year Implementation Schedule and Cost Estimates Sheet 3 of 8

## NOTE: THE DIVISION'S ABILITY TO COMPLETE THE OBJECTIVES OUTLINED BY THE MANAGEMENT PLAN IS CONTINGENT ON THE AVAILABILITY OF FUNDING AND OTHER RESOURCES FOR THESE PURPOSES.

Goal III: Res	tore and maintain the natural communities/habitats of the park.	Measure	Planning Period	Estimated Manpower and Expense Cost* (10-years)
Objective A	Within 10 years have 1,107 acres of the park maintained within optimal fire return interval.	# Acres within fire return interval target	LT	\$71,350
Action 1	Develop/update annual burn plan.	Plan updated	С	\$16,000
Action 2	Manage fire-dependent communities for ecosystem function, structure and processes by burning between 278-520 acres annually, as identified by the annual burn plan.	Average # acres burned annually	С	\$55,350
Objective B	Conduct habitat/natural community restoration activities on 68 acres of upland mixed woodland, upland pine and sandhill natural communities.	# Acres restored or with restoration underway	LT	\$22,600
Action 1	Develop a site specific restoration plan.	Plan developed/updated	ST	\$1,600
	Implement the restoration plan.	# Acres with restoration underway	ST	\$1,000
Action 3	Conduct hardwood treatments, prescribed burns, groundcover restoration and longleaf pine plantings as identified in the restoration plan.		LT	\$20,000
Objective C	Conduct natural community/habitat improvement activities on 250 acres of upland mixed woodland and upland pine natural communities.	# Acres improved or with improvements underway	LT	\$65,000
Action 1	Continue habitat improvement activities in the upland mixed woodland/upland pine communities in zones 1B, 1D, 1C and 2A.		ST	\$5,000
Action 2	Evaluate zones 1E, 1F, 2B and 3D and develop and implement a plan to chemically or mechanically remove selected off-site hardwoods. Follow-up with prescribed fire as soon as the hardwoods are dead, or within 6 months.		LT	\$25,000
Action 3	Monitor habitat improvement sites for native groundcover recovery, longleaf pine seedling survival, and reappearance of invasive hardwoods.		LT	\$5,000
Action 4	Plant longleaf pines in areas that lack sufficient numbers.		LT	\$28,000
	Continue to work with other agencies to develop more detailed soils descriptions relative to natural communities found in the park		LT	\$2,000

# Table 8 Manatee Springs State Park Ten-Year Implementation Schedule and Cost Estimates Sheet 4 of 8

	E DIVISION'S ABILITY TO COMPLETE THE OBJECTIVES OUTLINED BY ENT ON THE AVAILABILITY OF FUNDING AND OTHER RESOURCES FOR		
Objective D	Conduct natural community/habitat improvement activities on 55 acres of sandhill	LT	\$13,500
	natural community.		
Action 1	Chemically and mechanically treat selected invasive hardwoods such as sand live oak, laurel oak and sweetgum.	LT	\$5,500
Action 2	Burn treated areas in the winter within 6 months after the treatments. Continue to burn these areas on the shorter end of the fire return interval during initial stages of restoration so that large fuel loads do not accumulate.	LT	\$2,000
Action 3	Monitor the recovery of native groundcover species and determine if areas need supplemental plantings of native groundcover.	LT	\$1,000
Action 4	Plant longleaf pines as needed.	LT	\$5,000
Objective E	Conduct natural community/habitat improvement activities on 107 acres of scrubby flatwoods natural community.	LT	\$42,000
Action 1	Mechanically treat scrubby flatwoods in zones 3A and 3B.		\$35,000
Action 2	Follow mechanical treatment with prescribed fire within 6 months of the treatment.		\$6,000
Action 3	Evaluate methods to improve the scrubby flatwoods in the Meade Scott tract, including the potential removal of windrows and off-site hardwoods.		\$1,000
Objective F	Conduct natural community/habitat improvement activities on 18 acres of depression marsh natural community.	ST	\$638
Action 1	Remove loblolly pines that are encroaching on depression marshes.	ST	\$638
Objective G	Conduct natural community/habitat improvement activities on 18 acres of xeric hammock natural community.	ST	\$9,000
Action 1	Evaluate the xeric hammock in zone 2A to determine its orginal natural community.	ST	\$2,000
Action 2	Evaluate xeric hammock in zone 3C and 3E for selective off-site hardwood treatment.	ST	\$4,000
Action 3	Develop guidelines for restoring xeric hammock to the original natural community where appropriate.	LT	\$3,000

# Table 8 Manatee Springs State Park Ten-Year Implementation Schedule and Cost Estimates Sheet 5 of 8

## NOTE: THE DIVISION'S ABILITY TO COMPLETE THE OBJECTIVES OUTLINED BY THE MANAGEMENT PLAN IS CONTINGENT ON THE AVAILABILITY OF FUNDING AND OTHER RESOURCES FOR THESE PURPOSES.

Goal IV: Mair	tain, improve or restore imperiled species populations and habitats in the park.	Measure	Planning Period	Estimated Manpower and Expense Cost* (10-years)
Objective A	Update baseline imperiled species occurrence inventory lists for plants and animals.	List updated	С	\$2,000
	Continue to inventory the park to update imperiled species lists.	Inventory continuing	С	\$2,000
Objective B	Monitor and document 7 selected imperiled animal species in the park.	# Species monitored	С	\$5,700
	Utilize existing monitoring protocols, or develop if needed, for 4 selected imperiled animal species including 3 troglobite species and the Sherman's fox squirrel.	# Protocols developed	LT	\$2,500
Action 2	Implement monitoring protocols for 7 imperiled animal species including those listed in Action 1 above and the Suwannee cooter, alligator snapping turtle, Florida scrub jay, and West Indian manatee.	# Species monitored	LT	\$3,200
Objective C	Monitor and document 2 selected imperiled plant species in the park.	# Species monitored	LT	\$1,400
	Develop monitoring protocols for 2 selected imperiled plant species including Florida milkvine and Florida mountainmint.	# Protocols developed	ST	\$600
Action 2	Implement monitoring protocols for the 2 imperiled plant species listed in Action 1 above.	# Species monitored	LT	\$800
Goal V: Remo	ve exotic and invasive plants and animals from the park and conduct needed maintenance-	Measure	Planning Period	Estimated Manpower and Expense Cost* (10-years)
Objective A	Annually treat 1.5 infested acres of exotic plant species in the park.	# Acres treated	С	\$28,902
Action 1	Annually develop/update exotic plant management work plan.	Plan developed/updated	С	\$16,000
Action 2	Implement annual work plan by treating 1.5 infested acres in park annually, and continuing maintenance and follow-up treatments, as needed.	Plan implemented		\$12,902
Objective B	Prevent the introduction and spread of invasive exotic plants into the park.	# Species for which control measures implemented	С	\$1,600
Action 1	Develop and adopt preventative measures to avoid the introduction and spread of invasive exotic plants into the park.	Measures adopted	С	\$1,600

# Table 8 Manatee Springs State Park Ten-Year Implementation Schedule and Cost Estimates Sheet 6 of 8

	E DIVISION'S ABILITY TO COMPLETE THE OBJECTIVES OUTLINED BY			
CONTINGE Objective C	NT ON THE AVAILABILITY OF FUNDING AND OTHER RESOURCES FO Survey the entire park for invasive exotics at least 2 times over 10 years.	R THESE PURPOSES Survey completed	ST	\$12,740
Objective C	Survey the entire park for invasive exotics at least 2 times over 10 years.	Survey completed	31	\$12,740
Action 1	Develop and implement a method to survey the entire park for invasive exotic plants 2 times over the cource of 10 years.	Survey method implemented	ST	\$12,740
Objective D	Implement control measures on 2 exotic animal species in the park.	Measures implemented	LT	\$27,000
Action 1	Continue to remove feral hogs from the park.	Removal continuing	С	\$25,000
Action 2	Develop and implement a plan to remove grass carp from the park.	Removal continuing	LT	\$2,000
Goal VI: Prote	ct, preserve and maintain the cultural resources of the park.	Measure	Planning Period	Estimated Manpower and Expense Cost* (10-years)
Goal VI: Prote Objective A	ct, preserve and maintain the cultural resources of the park.  Assess and evaluate 23 of 23 recorded cultural resources in the park.	Measure  Documentation complete	•	Manpower and Expense Cost*
Objective A			Period	Manpower and Expense Cost* (10-years)
Objective A	Assess and evaluate 23 of 23 recorded cultural resources in the park.  Complete 23 assessments/evaluations of archaeological sites. Prioritize preservation and	Documentation complete	Period LT	Manpower and Expense Cost* (10-years) \$500
Objective A  Action 1  Objective B	Assess and evaluate 23 of 23 recorded cultural resources in the park.  Complete 23 assessments/evaluations of archaeological sites. Prioritize preservation and stabilization projects.	Documentation complete Assessments complete	Period  LT  LT, ST	Manpower and Expense Cost* (10-years) \$500
Objective A Action 1 Objective B Action 1	Assess and evaluate 23 of 23 recorded cultural resources in the park.  Complete 23 assessments/evaluations of archaeological sites. Prioritize preservation and stabilization projects.  Compile reliable documentation for all recorded historic and archaeological sites.	Documentation complete Assessments complete  Documentation complete  # Sites recorded or updated	Period  LT  LT, ST  LT	Manpower and Expense Cost* (10-years) \$500 \$500
Objective A Action 1 Objective B Action 1	Assess and evaluate 23 of 23 recorded cultural resources in the park.  Complete 23 assessments/evaluations of archaeological sites. Prioritize preservation and stabilization projects.  Compile reliable documentation for all recorded historic and archaeological sites.  Ensure all known sites are recorded or updated in the Florida Master Site File.  Conduct Phase 1 archaeological survey for at least 1 priority area identified by the predictive model	Documentation complete Assessments complete  Documentation complete  # Sites recorded or updated	Period  LT  LT, ST  LT  ST	Manpower and Expense Cost* (10-years) \$500 \$500 \$1,600
Objective A Action 1  Objective B Action 1  Action 2  Objective C	Assess and evaluate 23 of 23 recorded cultural resources in the park.  Complete 23 assessments/evaluations of archaeological sites. Prioritize preservation and stabilization projects.  Compile reliable documentation for all recorded historic and archaeological sites.  Ensure all known sites are recorded or updated in the Florida Master Site File.  Conduct Phase 1 archaeological survey for at least 1 priority area identified by the predictive model or other previous studies.	Documentation complete Assessments complete  Documentation complete  # Sites recorded or updated  Survey completed	Period  LT  LT, ST  LT  ST  UFN	Manpower and Expense Cost* (10-years) \$500 \$500 \$1,600 \$22,000

# Table 8 Manatee Springs State Park Ten-Year Implementation Schedule and Cost Estimates Sheet 7 of 8

## NOTE: THE DIVISION'S ABILITY TO COMPLETE THE OBJECTIVES OUTLINED BY THE MANAGEMENT PLAN IS CONTINGENT ON THE AVAILABILITY OF FUNDING AND OTHER RESOURCES FOR THESE PURPOSES.

Goal VII: Pro	vide public access and recreational opportunities in the park.	Measure	Planning Period	Estimated Manpower and Expense Cost* (10-years)
Objective A	Maintain the park's current recreational carrying capacity of 2,521 users per day.	# Recreation/visitor	С	\$800,000
Objective C	Continue to provide the current repertoire of 12 interpretive, educational and recreational programs on a regular basis.	# Interpretive/education programs	С	\$370,000
Objective D	Develop 1 new interpretive, educational and recreational program.	# Interpretive/education programs	ST or LT	\$1,700
Action 1	Develop and implement Interpretive Master Plan.	Plan implemented	LT	\$500
Action 2	Develop and implement an expanded springs interpretive program	Programs implemented	ST or LT	\$1,200
	evelop and maintain the capital facilities and infrastructure necessary to meet the goals and this management plan.	Measure	Planning Period	Estimated Manpower and Expense Cost* (10-years)
Objective A	Maintain all public and support facilities in the park.	Facilities maintained	С	\$435,000
Objective B	Continue to implement the park's transition plan to ensure facilities are accessible in accordance with the American with Disabilities Act of 1990.	Plan implemented	ST or LT	\$42,000
Objective C	Improve and/or repair 8 existing facilities and a .5-mile road as identified in the Land Use Component.	# Facilities/Miles of Trail/Miles of Road	UFN	\$4,500,000

# Table 8 Manatee Springs State Park Ten-Year Implementation Schedule and Cost Estimates Sheet 8 of 8

#### NOTE: THE DIVISION'S ABILITY TO COMPLETE THE OBJECTIVES OUTLINED BY THE MANAGEMENT PLAN IS CONTINGENT ON THE AVAILABILITY OF FUNDING AND OTHER RESOURCES FOR THESE PURPOSES. **Summary of Estimated Costs Total Estimated Management Categories** Manpower and **Expense Cost\*** (10-years) Resource Management \$44,010 Administration and Support \$298,000 Capital Improvements 4,977,000 **Recreation Visitor Services** \$1,171,700 Law Enforcement Activities<sup>1</sup> n.a. 1Law enforcement activities in Florida State Parks are

conducted by the FWC Division of Law Enforcement and by

local law enforcement agencies.



LAND ACQUI	SITION HIST	ORY REPORT			
Park Name	Manatee Springs State Park				
Date Updated	12/15/2016				
County	Levy County,	Florida			
Trustees Lease Number	Original is Lea	ase No. 2324; t	he current Leas	se No. 3634	ļ
Legal Description	A legal descri Environmenta		le upon request	to the Dep	partment of
Current Park Size	2,454.48 acre	es			
Purpose of Acquisition	establish and	The State of Florida acquired Manatee Springs State Park to establish and develop public park and recreation in Manatee Springs on Suwannee River in Levy County, Florida.			
Acquisition H	listory				
Parcel Name or Parcel DM- ID	Date Acquired	Initial Seller	Initial Purchaser	Size in acres	Instrumen t Type
DMID 4416	1/6/19/194 9	Robinson Land & Lumber Company	The Florida Board of Parks and Historic Memorials	1141.64 4	Warranty Deed
DMID 4416	9/28/1967	The Florida Board of Parks and Historic Memorials	The Trustees of the internal Improvemen t Fund of the State of Florida	1141.64 4	Deed
DMID4415	6/19/1973	The Cummer Company	The Board of Trustees of the Internal Improvemen t Trust Fund of the State of Florida	283.457	Warranty Deed
DMID 366068	11/2/1951	Levy County Land Company and The M &	State of Florida for the use and benefit of	156.124	Warranty Deed

#### **Manatee Springs State Park Acquisition History**

DMID 366069	10/10/1956	M Turpentine, Co.  The M & M Turpentine, Co.	the Florida Board of Parks and Historic Memorials The State of Florida for the use and	161.947	Indenture
			benefit of the Florida Board of Parks and Historic Memorials		
DMID 366066	4/16/1955	The M & M Turpentine, Co.	The State of Florida for the use and benefit of the Florida Board of Parks and Historic Memorials	82.416	Indenture
DMID 365414	6/21/1960	White Construction Company, inc.	The Florida Board of Parks and Historic Memorials	80.853	Deed
DMID366067	10/14/1953	The M & M Turpentine, Co.	The State of Florida for the use and benefit of the Florida Board of Parks and Historic Memorials	80.037	Indenture
DMID366064	6/16/1952	Lucy A. Gregory and her husband Leo Gregory	The State of Florida for the use and benefit of the Florida Board of Parks and Historic Memorials	78.977	Warranty Deed

#### **Manatee Springs State Park Acquisition History**

DMID 312218	10/26/2000	Springside at Manatee Ltd.	Board of Trustees of the Internal Improvemen t Trust Fund of the State of Florida	70.816	Warranty Deed
DMID 366061	10/24/1960	Luther W. Drummond	The Board of Trustees of the Internal Improvemen t Trust Fund of the State of Florida	41.365	Deed
Management	Lease				
Parcel Name or Lease	Date Leased	Initial Lessor	Initial Lessee	Current Term	Expiration Date
Number Trustees Lease No. 3634 (original Lease No. 2324)	1/23/1968	Trustees of the Internal Improvemen t Fund of the State of Florida	The Florida Board of Parks and Historic Memorials	99 years	1/22/2067
Outstandin g Issue	Type of Instrumen t	Brief Descrip Outstanding		Term of t Outstand	he ing Issue
There is no known deed-related restriction or reservation on use of Manatee Springs State Park.					



#### **Advisory Group Meeting Report**

The advisory group meeting to review the proposed unit management plans (UMP) for Manatee Springs State Park was held in the city of Chiefland at the Chiefland Women's Club on Wednesday, January 10, 2018, at 9:00 AM.

Representatives of the City of Chiefland, Levy County Visitors Bureau, and Florida Paddling Trails Association were not in attendance. Cheryl Doran and Whitey Markle submitted written comments for the National Speleological Society Cave Diving Section and Sierra Club in advance of the meeting. All other appointed advisory group members were present. Members of Save the Manatee and International Dark Sky Association submitted public comments addressed to the DRP and advisory group.

Attending Division of Recreation and Parks (DRP) staff members were Brian Fugate, Mark Abrizenski, Joleen Dudley, Anne Barkdoll, and Daniel Alsentzer.

Mr. Alsentzer began the meeting by explaining the purpose of the advisory group and reviewing the meeting agenda. He provided a brief overview of the DRP's planning process and summarized public comments received during the public meeting as well as the written comments received from members not in attendance. Mr. Alsentzer then asked each member of the advisory group to introduce themselves and express his or her comments on the draft plan.

Mark Abrizenski provided an overview of Manatee Springs State Park, including day use recreational opportunities, camping, significant upland and aquatic resources, and manatee refuge provided by the spring run. Mr. Abrizenski noted the park's ongoing public and stakeholder outreach efforts to engage the community in environmental stewardship and promoting park visitation.

Anne Barkdoll provided an overview of the resources and management proposals in the unit management plan, including the prescribed fire program, cave impacts studies, water quality, upland restoration, and plantings/habitat augmentation. She explained the history of logging and fire suppression prior to acquisition as a park. She identified natural communities and imperiled species of particular focus under the resource management goals. She also referenced the statewide database for logging management accomplishments and species occurrences. Daniel Alsentzer then provided a brief overview of the conceptual land use plan for the park's developed areas.

After all comments were shared, Mr. Alsentzer described the next steps of the management plan process. The advisory group meeting was adjourned at 11:15 AM.

#### **Summary of Advisory Group Comments**

**Robert Knight** (Florida Springs Institute) provided a brief background on The Florida Springs Institute, research and restoration plans and noted that there is a full restoration plan for the Manatee Springs Basin. Mr. Knight stated several observations of concern regarding water quality, water clarity and algae growth. He stated that Manatee Springs was one of the first springs documented in Florida by

#### **Advisory Group Meeting Report**

William Bartram and was historically famed for its clarity and exceptionally strong flow. Mr. Knight stated that the nitrate pollution in Manatee Springs today has reached one of the highest levels in the state and that its flow rate is diminished. He urged that DRP should not look only within its own park boundaries to solve the water issues affecting the spring. Mr. Knight further explained that flow reduction also harms the quality of the spring and spring run. Mr. Knight specified that both reduced nitrate content and increased flow are needed for reduction of the filamentous algae growing in the run. Mr. Knight described region-wide pollution, noting that 85% of nitrogen is introduced to the Manatee system from anthropogenic sources, e.g., fertilized and/or irrigated crop agriculture. He encouraged the long-term return to forestry as an economically viable agricultural alternative, noting that the region's economy was previously based largely on timber. Mr. Knight quoted the discharge data through 2013 indicating that Manatee Springs flow reductions are below the levels intended by the MFL (30 % decline vs. an allowable 10% decline). He stated that Manatee Springs needs to be placed in a recovery status and groundwater pumping in the springshed needs to be reduced, on average by up to 50 million gallons per day. Mr. Knight referred to analysis by FDEP as part of the 2017 Lower Suwannee River BMAP, estimating that about 10.5 million pounds of nitrogen are applied to the land surface within the combined Fanning-Manatee Springshed. Mr. Knight stated that about 1.7 million pounds of this excess nitrogen is reaching the groundwater that enters the Lower Suwannee River through Fanning and Manatee springs. He urged that existing nitrogen loads need to be reduced by 86% to achieve the Total Maximum Daily Load.

Merrillee Malwitz-Jipson (Sierra Club, Suwannee-St. Johns Chapter) noted her own history with her family in the region. She stated that Manatee's water features have gradually become less enjoyable for swimming due to algae growth. She inquired whether there are funding programs available for rapid conversion to advanced wastewater treatment. She further inquired whether a facility that treats park and nearby community wastewater could be constructed near the park.

James Martin (adjacent resident) stated that "people don't come here to see the cows" and noted significant reduction of wildlife along the Suwannee River. Mr. Martin stated the Suwannee River and Manatee Springs used to be rich with abundant wildlife and has observed that even Catfish Hotel no longer has catfish. He described algae tangles on the lime rock and sand bottom of the Suwannee River. Mr. Martin urges planting pine as an alternative form of agriculture in the vicinity, which would reduce agricultural pollution. Mr. Martin shared an anecdotal story about a boater and his family from St. Petersburg being discouraged by the water quality in this Suwannee River Basin. Mr. Martin stated that the cattle are causing significant pollution, particularly nitrates, in the spring, which he stated is linked to forms of urological cancer. Mr. Martin stated that river water intrusion in the aquifer contaminates drinking water.

#### **Advisory Group Meeting Report**

Tom Mirti (Suwannee River Water Management District) inquired about daily monitoring of manatees. He noted that this is critical data to Minimum Flows and Levels research and recommended that the resource management component of the unit management plan specifically state the details of the monitoring program. Mr. Mirti recommended placing emphasis on conversion from septic tanks to centralized sewer, stating that planning terms such as "long-term" and "potential" do not adequately convey the urgency of these infrastructural needs. Regarding the optimum boundary, Mr. Mirti asked if whether the maps should propose acquisition or addition of lands already under public conservation, as this may dilute the value of the optimum boundary section for proposing new acquisitions. Mr. Mirti offered recommendations on various considerations for improving access and walkway facilities at the park, consistent with land use proposals in the draft UMP. He mentioned the defunct phone line that runs under the boardwalk, which is no longer needed. Mr. Mirti also discussed funding programs related to water consumption and quality.

**David Carter** (Florida Forest Service (FFS)) described the FFS role in managing prescribed fire and burn advisories in the park vicinity, stating that FFS coordinates closely with DRP on burning. As a forester, Mr. Carter is involved in scrub jay habitat restoration in the region. He added that he also has a long history as a resident of Levy County and visitor to Manatee Springs. Mr. Carter noted that he even learned to swim at Manatee Springs and knows of many other youths who learned to swim in Manatee Springs, as a testament to the community values of the park.

Jess Rodriguez (Florida Fish and Wildlife Conservation Commission (FWC)) stated that the state-listed species have changed again. She provided a list of species, which occur at Manatee Springs State Park, indicating updated state statuses as of May 2017, including Suwannee cooter, limpkin, little blue heron, snowy egret, tricolored heron, and white ibis. She stated that two federal listings have also changed – wood stork and West Indian manatee. Both were updated from federally endangered to federally threatened. She stated that as of a 2018 FWC commission meeting, Suwannee alligator snapping turtle will be uplisted and that Sherman's fox squirrel will be delisted. Ms. Rodriguez stated that the "species of special concern" list is dissolving as the biological status research has been conducted. Ms. Rodriguez inquired about monitoring protocols and encouraged DRP to utilize FWC's species action plans. She inquired whether, in addition to the eight-imperiled species identified in the plan, monitoring of additional imperiled species occur within the park boundaries is planned. Ms. Rodriguez listed focal/significant species to also consider monitoring in the park if resources permit, including southern hognose, eastern diamondback rattlesnake, and Rafinesque big-eared bat. She stated that it is important for adaptive resource management to monitor wildlife, especially imperiled species, responses to habitat restoration, and management. She encouraged control of offsite oaks and increased post-burn restoration/augmentation efforts. She noted that the plan only calls for monitoring

#### **Advisory Group Meeting Report**

of eight imperiled species, but she encouraged monitoring of several additional species, while recognizing potential time and staffing constraints to expanding monitoring. She complimented the completeness of the upland restoration plans and inquired further about plans to restore submerged aquatic vegetation in the spring and spring run.

Jacqui Sulek (Four Rivers Audubon) stated that she studied springs ecology in a course offered by Dr. Knight and learned the extent to which Manatee Spring is "poster child for imperiled springs". Ms. Sulek strongly supports reducing hardened or otherwise impermeable surfaces in the park, i.e., along spring run and adjacent to surface conduits. She urged septic tank conversion to central sewer as a funding priority. Ms. Sulek complimented the plan and overall management direction of the park.

Jenny Welch (Florida Native Plant Society) recommended that shoreline restoration should imply native species plantings. Ms. Welch also noted that the optimum boundary for the park does not describe wildlife corridor linkages, although formation of wildlife corridors is an essential benefit of state-level land acquisition programs. Ms. Welch added that wetlands are effective natural resources for treating agricultural and stormwater runoff; capturing and utilizing excess nutrients prior to entering the aquifer.

Commissioner John Meeks (Levy County Commission) commended the plan for its thorough discussion of natural resources and environmentally responsible tourism. He stated that he trusts the integrity and well-intentioned science of the unit management plan. Commissioner Meeks noted Levy County's lesser access to certain resources, but emphasizes the significance of the county's natural resources, particularly the springs, which add eco-tourism value to the economy. Addressing previous advisory group comments on springshed water quality and basin management, he identified Florida's rapid population growth as a primary impact and fundamental root. He supports cooperation with entities outside of the park boundary to address water quality issues, but recognized the rights of private landowners and farmers to operate businesses and manage their land as needed for viable agricultural production. Commissioner Meeks recognizes septic tanks as an incidental, but increasing source of the nitrate problem and described the challenges to Florida's environmental health as a "people problem". He advised that agriculture is a food source and a staple of the county and statewide economy. He acknowledged regional examples of nutrient pollution in Cedar Key and Crystal River. Commissioner Meeks described the county's funds to convert septic to sewer, including 15-year funding programs, stating the short-term four-year funding outlook is not adequate to complete major projects of this nature. Commissioner Meeks referenced Restore Act Funding that may support wastewater and stormwater treatment and conveyance systems as well as wetland restoration and enhancement.

#### **Advisory Group Meeting Report**

Paige Brookins (Friends of Manatee Springs State Park) stated that the she is a fifth-generation resident of the area and has a long history observing the health of the Mantatee Spring. She stated that she sees the negative changes and wants to see improvements to water quality and quantity. Ms. Brookins affirmed the citizen support organization's agreement with resource management and land use concepts proposed in the draft plan, but noted that most of the impacts to the park's springs and sinkholes originate externally.

**Arthur Robinson** (Springside Homeowners Association) supported spring protection practices discussed by other advisory group members and resource management and land use concepts as proposed in the draft plan. He stated that he is interested in informational and funding resources for his homeowners association to participate in best management practices for protection of the Manatee springshed.

**Tara Maillard** (Levy County Soil and Water Conservation District) explained the role of the Levy County Soil and Water Conservation District in agricultural and environmental affairs. Ms. Maillard described programs to reduce water consumption such as through new technology in irrigation. She explained that much of what can be done to mitigate impacts to the springshed amounts to implementing best management practices.

#### **Summary of Written Advisory Group Comments**

Cheryl Doran (National Speleological Society, Cave Diving Section (NSS-CDS)) stated that the NSS-CDS remains committed to its tenants of conservation and safety in cave diving and will continue to participate in and support the efforts of park management. Ms. Doran appreciated the efforts directed at maintaining cave diving access to the cave system and the opportunity to participate in public education of the karst systems. She stated that Manatee Springs Day is an enjoyable opportunity for the NSS-CDS to provide hands-on person-to-person education and the organization will continue to participate. Ms. Doran noted one concern pertaining to the daily diver limits on cave diving and open water diving at the site. She explained that since each type of diver stresses a different area of the system, the park's carrying capacity table should not combine the two specialized types of diving.

Whitey Markle (Sierra Club, Suwannee-St. Johns Chapter) stated that it is important to maintain authority in the area surrounding Manatee Springs regarding land use planning. He stated that intensive agricultural operations dominate regional economic activity and that preservation of the park's natural resources will be directly affected by nutrient loading. Mr. Markle added that the Sierra Club recommends pursuing a "Dark Sky" classification for Manatee Springs State Park as the park is located in an ideal place for star-gazing.

## Manatee Springs State Park Advisory Group Meeting Report

#### **Summary of Public Comments**

**Katie Tripp** (Save the Manatee) stated that the organization had reviewed the subject draft and wanted to thank the DRP for including stewardship of manatees among its many goals. She stated her appreciation of the measures taken to help manatees rest undisturbed within the park and to educate park visitors about properly observing manatees both inside and outside park boundaries. She stated her support for the plan to work with the USFWS and FWC to study the need for additional protective measures, including seasonal restrictions, noting that springs that offer sanctuary protections are preferred by manatees, as seen in the St. Johns River springs system, as well as in Citrus County's Kings Bay. Ms. Tripp also shared resources to assist with education of park visitors and community members about the importance of Florida springs.

Diana Umpierre (International Dark-Sky Association) submitted comments behalf of the International Dark-Sky Association Florida Chapter for consideration in the update of the park's 10-year unit management plan. She stated that the draft management plan does not mention the night sky resource, which is so valuable at this particular state park, noting that the terms "night sky" or "nocturnal" are not used in the plan document. Ms. Umpierre recommended that the DRP acknowledge this important resource in the plan and look for ways to protect it, including information that recognizes the night sky/ nocturnal environment as an important natural resource that is enjoyed by park visitors and vital to the well-being of the park's diverse wildlife. She recommended adding a section for the night sky or nightscape. Ms. Umpierre shared links to related National Park Service management language. Ms. Umpierre stated that Manatee Springs State Park is located in one of the last remaining dark sky areas in Florida, meriting designation as an International Dark Sky Park, in addition to Kissimmee Prairie Preserve State Park. She added that Manatee Spring State Park experiences a darker nightscape than Kissimmee Prairie. Ms. Umpierre stated that if any improvements are planned that may add artificial lighting to the park, FWC guidelines, and other relevant guidance on preservation of night sky visibility, should be followed. She specified that the list of proposed improvements mentioned in the draft plan does not include mention of any outdoor lighting. She supports encouraging stargazing as park activity for campers or special events and adding points to park maps to identify ideal stargazing locations. Lastly, be proud of your night skies and protect them with the same fervor as clean water and air. She noted that in February 2018, an annual stargazing event was held in Chiefland instead of the Florida Keys, only a few miles south of the state park.

## Manatee Springs State Park Advisory Group Meeting Report

#### **Staff Recommendations**

- Language in the Imperiled Species section of the Manatee Springs State Park UMP was revised to include current designations and monitoring protocols for Suwannee cooter, limpkin, little blue heron, snowy egret, tricolored heron, and white ibis, wood stork and West Indian manatee, Suwannee alligator snapping turtle, and Sherman's fox squirrel. Implementation of additional monitoring protocols will be considered for southern hognose, eastern diamondback rattlesnake, and Rafinesque big-eared bat.
- The DRP will continue to work with the Suwannee River Water Management District, DEP's Northeast District, local governments, farmers, and homeowners to conserve water and improve water quality within the Suwannee River Basin and Manatee Springshed. Stakeholder engagement on water quantity and quality for Manatee Springs and other springs parks will be an ongoing priority for the DRP.
- Carrying capacities for enjoyable, safe, and sustainable recreational open water, cavern, and cave diving will continue to be evaluated over the course of the next planning period. The DRP will maintain dialogue with the diving community to understand resource impacts and best management practices for conservation of the park's aquatic karst environments and facilitation of responsible diving.
- Future developments and improvements to park facilities will continue to account for impacts of artificial lighting on wildlife and opportunities for interpretation of the night sky.
- Additional revisions were made throughout the documents to address editorial corrections, consistency of spelling and notations, and other minor corrections.

#### Notes on Composition of the Advisory Group

Florida Statutes Chapter 259.032 Paragraph 10(b) establishes a requirement that all state land management plans for properties greater than 160 acres will be reviewed by an advisory group:

"Individual management plans required by s. 253.034(5), for parcels over 160 acres, shall be developed with input from an advisory group. Members of this advisory group shall include, at a minimum, representatives of the lead land managing agency, co-managing entities, local private property owners, the appropriate soil and water conservation district, a local conservation organization, and a local elected official."

#### **Advisory Group Meeting Report**

Advisory groups that are composed in compliance with these requirements complete the review of State park management plans. Additional members may be appointed to the groups, such as a representative of the park's Citizen Support Organization (if one exists), representatives of the recreational activities that exist in or are planned for the park, or representatives of any agency with an ownership interest in the property. Special issues or conditions that require a broader representation for adequate review of the management plan may require the appointment of additional members. The DRP's intent in making these appointments is to create a group that represents a balanced cross-section of the park's stakeholders. Decisions on appointments are made on a case-by-case basis by Division of Recreation and Parks staff.



- Albertin, A., J. Sickman, A. Pinowska, R. J. Stevenson, and M. Anderson. 2007. Stable isotope compositions of macroalgae, sediment and nitrate in Florida Springs. Unpublished Task 1 final report to Florida Department of Environmental Protection, Tallahassee, Florida. 33 pp.
- Aley, T. 1999. Groundwater tracing handbook. Ozark Underground Laboratory, Protem, Missouri. 35 pp.
- Anastasiou, C. 2006. An Investigation of the Special and Temporal Trends in Water Clarity: Rainbow River, Florida. Report by Florida Department of Environmental Protection, Tallahassee, Florida. 63 pp.
- Bartram, W. 1928. Travels of William Bartram. ed. Mark Van Doren. Dover Publications, Inc., New York.
- Berndt M. P., H. H. Hatzell, C. A. Crandall, M. Tutora, J. R. Pittman, and E. T. Oaksford. 1998. Water quality in the Georgia-Florida coastal plain, Georgia, and Florida, 1992-96: A contribution of the National Water Quality Assessment (NAWQA) Program. United States Geological Survey Circular 1151. United States Geological Survey, Denver, Colorado. 34 pp.
- Brown, M., K. Reiss, M. Cohen, J. Evans, P. Inglett, K. Inglett, K. Reddy, T. Frazer, C. Jacoby, E. Phillips, R. Knight, and S. Notestein. 2008. Summary and synthesis of available literature on the effects of nutrients on spring organisms and systems. University of Florida Water Institute, Gainesville Florida. 376 pp.
- Bullen, R. P. 1953. Excavations at Manatee Spring, Florida. Florida Anthropologist 4:53-67.
- Bush, P. W. and R. H. Johnston. 1988. Groundwater hydraulics, regional flow, and groundwater development of the Floridan aquifer system in Florida and in parts of Georgia, South Carolina, and Alabama. United States Geological Survey Professional Paper 1403-C. 80 pp.
- Butt, P. L. 2005. Dye trace: Potential infrastructure impact to Ichetucknee Springs State Park. Florida Department of Environmental Protection. Tallahassee, Florida. 23 pp.
- Butt, P. L. and G. J. Murphy. 2003. Dyal and Black Sinks dye trace Columbia County, Florida May-September, 2003. Florida Department of Environmental Protection Tallahassee, Florida. 47 pp. + appendices.
- Butt, P., S. Boyes and T. Morris. 2006. Mill Creek and Lee Sinks dye trace Alachua County, Florida July-December, 2005. Alachua County Environmental Protection Department. Gainesville, Florida. 171 pp.

- Champion, K. and R. Starks 2001. The hydrology and water quality of springs in west-central Florida. Southwest Florida Water Management District.

  Brooksville, Florida. 164 pp.
- Champion K. M and S. B. Upchurch 2003. Delineation of spring-water source areas in the Ichetucknee Springshed. Department of Environmental Protection, Division of State Lands. Tallahassee, Florida 41 pp.
- Chanton, J. P. 2009. Nutrient Removal in Onsite Sewage Treatment and Disposal Systems in Karst Areas: Manatee Springs OSTDS, Phase II. Report to Florida Department of Health. Florida State University, Tallahassee Florida. 25 pp.
- Cichon, J. A., B. Wood, and J. Arthur. 2004. Application of geologic mapping and geographic information systems to delineate sensitive karst areas for land use decisions. American Geological Institute website.

  <a href="http://www.agiweb.org/environment/publications/mapping/graphics/florida.pdf">http://www.agiweb.org/environment/publications/mapping/graphics/florida.pdf</a>. Retrieved April 2014.
- Clark, M. W. and W. F. DeBusk. 2008. Florida's total maximum daily load program after seven years of implementation. University of Florida Institute of Food and Agricultural Science Extension Office, SL270. Gainesville, Florida. 3 pp.
- Cohen, M. J., S. Lamsal, and L. V. Korhnak. 2007. Sources, transport and transformations of nitrate-N in the Florida environment. St. Johns River Water Management District SJ2007-SP10. 125 pp.
- Collins, L. D., S. Fernandez, J. P. Du Vernay, K.A. Driscoll and T. Doering. 2012. Archaeological Resource Sensitivity Modeling in Florida State Parks District 2: the Northeast Florida Region. Alliance for Integrated Spatial Technologies, University of South Florida. 1063 pp.
- Copeland, R. 2003. Florida Spring Classification System and Spring Glossary. Florida Geological Survey, Special Publication No. 52 Tallahassee, Florida. 17 pp. (http://www.dep.state.fl.us/geology/publications/index.htm)
- Copeland, R., J. Davis, and P. Hansard. 1999. Nitrate source impacts on private well waters in northwest Lafayette County, Florida. Ambient Newsletter article Volume 3 (3). Florida ambient water quality monitoring network, Florida Department of Environmental Protection, Tallahassee, Florida. 16 pp.
- Copeland, R., N. Duran, A. White, and S. Upchurch. 2011. Regional and statewide trends in Florida spring and well groundwater quality (1991-2003). Bulletin number 69 (revised). Florida Geological Survey, Florida Department of Environmental Protection, Tallahassee, Florida. 417 pp.

- Crane, J. J. 1986. An investigation of the geology, hydrogeology, and hydrochemistry of the Lower Suwannee River Basin. Report of Investigation No. 96, Bureau of Geology, Division of Resource Management, Florida Department of Natural Resources, Tallahassee. 205 pp.
- Diehl, T. H. 2000. Shoals and valley plugs in the Hatchie River Watershed. United States Geological Survey Water Resources Investigations Report 00-4279. 8 pp.
- Dixie County. 1990. Dixie County Comprehensive Plan (Amended 2009). Dixie County, Florida.
- Environmental Protection Agency (EPA). 2006. Establishing treatment system performance requirements. National Risk Management Research Laboratory (Chapter 3).
- Exley, S. 1994. Caverns measureless to man. Cave Books, St. Louis Missouri. 326 pp.
- Fernald, E. A. and E. D. Purdum, eds. 1998. Water Resources Atlas of Florida. Florida State University Institute of Science and Public Affairs. 312 pp.
- Florida Department of Environmental Protection (FDEP) 2001. Basin status report: Suwannee, including Aucilla, Coastal, Suwannee, and Waccasassa Basins in Florida. Division of Water Resource Management, Technical Report November 2001. Tallahassee, Florida. 193 pp.
- Florida Department of Environmental Protection. 2003. Water quality assessment report: Suwannee, including Aucilla, Coastal, Suwannee, and Waccasassa Basins in Florida. Division of Water Resource Management, Technical Report September 2003. Tallahassee, Florida. 362 pp.
- Florida Department of Environmental Protection. 2008. Monitoring report for eighteen state and federally managed spring systems in Florida year 2000-2007. Technical report completed in February 2008 to Florida Department Environmental Protection Environmental Assessment Section, Tallahassee, Florida. 156 pp.
- Florida Department of Environmental Protection. 2009. Elements of Florida's water monitoring and assessment program. Florida Department Environmental Protection Watershed Monitoring Program. Tallahassee, Florida. 110 pp.
- Florida Department of Environmental Protection. 2013. *Outdoor Recreation in Florida 2013*. Tallahassee, Florida.

- Florida Department of Environmental Protection. 2014a. Big Bend Seagrasses Aquatic Preserve (June 2012 draft). Florida Department Environmental Protection, Coastal and Aquatic Managed Areas, Tallahassee, Florida.154 pp. <a href="http://www.dep.state.fl.us/coastal/sites/bigbend/plan.htm">http://www.dep.state.fl.us/coastal/sites/bigbend/plan.htm</a>. Retrieved April 2014.
- Florida Department of Environmental Protection . 2014b. Florida Department Environmental Protection STORET database: Web-based water quality data. <a href="http://storet.dep.state.fl.us/DearSpa/">http://storet.dep.state.fl.us/DearSpa/</a>. Retrieved April 2014.
- Florida Department of Environmental Protection . 2014c. Florida Department Environmental Protection Map direct: Geographic Information Systems. <a href="http://www.dep.state.fl.us/gis/">http://www.dep.state.fl.us/gis/</a>. Retrieved April 2014.
- Florida Department of Environmental Protection. 2014d. Temporal Variability (Trend) Network. Florida Department Environmental Protection. <a href="http://www.dep.state.fl.us/water/monitoring/trend.htm">http://www.dep.state.fl.us/water/monitoring/trend.htm</a>
- Florida Department of Environmental Protection. 2016. Florida State Park System Economic Impact Assessment for Fiscal Year 2015/2016. Tallahassee, FL.
- Florida Exotic Pest Plant Council (FLEPPC). 2017. List of Invasive Plant Species. Florida Exotic Pest Plant Council. <a href="http://www.fleppc.org/list/list.htm">http://www.fleppc.org/list/list.htm</a>
- Florida Fish and Wildlife Conservation Commission (FWC). 2012. Florida manatees, a Florida treasure, Guidelines for boating, diving and snorkeling around manatees. Division of Habitat and Species Conservation, Imperiled Species Management Section. 8 pp.
- Florida Natural Areas Inventory (FNAI). 2010. Guide to the Natural Communities of Florida: 2010 edition. Florida Natural Areas Inventory, Tallahassee, FL.
- Franz, R., J. Bauer, and T. Morris. 1994. Review of the biologically-significant caves and their faunas in Florida and South Georgia. Brimleyana 20:1-109.
- Gao, B., K. McKee, O. Gargiulo, and W. Graham. 2007. Statistical evaluation of hydrologic data in northeastern Florida and southern Georgia. Final report to Suwannee River Water Management District, Contract #25325. Brooksville Florida. 328 pp.
- Garza, R. and T. Mirti. 2003. Implementation of a river-level forecast site in the Suwannee River Basin, Florida. Proceedings of the 2003 Georgia Water Resources Conference, University of Georgia, Athens, GA. 5 pp.
- Grubbs, J. W. 2011. Analysis of long-term trends in flow from a large spring complex in Florida. U.S. Geological Survey Karst Interest Group Proceedings, Fayetteville, Arkansas, April 26-29, 2011. University of Arkansas. Scientific Investigations Report 2011-5031. 11 pp.

- Grubbs, J. W. and C. A. Crandall. 2007. Exchanges of water between the upper Floridan aquifer and the Lower Suwannee and Lower Santa Fe Rivers, Florida. United States Geological Survey. Professional paper 1656-C. 83 pp.
- Gulden, B. and J. Coke. 2011. World's longest underwater caves. <a href="http://www.caverbob.com">http://www.caverbob.com</a>. Retrieved April 2014.
- Gulledge, K. J. 1999. A Floristic Inventory of Manatee Springs State Park, Levy County, Florida. Master's thesis, University of Florida, Gainesville, Florida.
- Gulley, J., J. B. Martin, E. J. Screaton, and P. J. Moore. 2011. River reversals into karst springs; a model for cave enlargement in eogenetic karst aquifers. Geological Society of America Bulletin (March 2011), 123(3-4):457-467.
- Hallas, J. F. and W. Magley. 2008. Nutrient and dissolved oxygen TMDL for the Suwannee River, Santa Fe River, Manatee Springs (3422R), Fanning Springs (3422S), Branford Spring (3422J), Ruth Spring (3422L), Troy Spring (3422T), Royal Spring (3422U), and Falmouth Spring (3422Z): Bureau or Environmental Assessment and Restoration, Florida Department of Environmental Protection, Tallahassee, Florida. 117 pp.
- Harden, H. S., E. Roeder, M. Hooks, and J. P. Chanton. 2008. Evaluation of onsite sewage treatment and disposal systems in shallow karst terrain. Water Research, Volume 42 (2008), 2585-2597 pp.
- Harrington, D., G. Maddox, and R. Hicks. 2010. Florida springs initiative monitoring network and recognized sources of nitrate. Florida Department of Environmental Protection, Tallahassee, Florida. 114 pp.
- Harrington, D. and J. Wang. 2011. Florida springs master list. Florida Department of Environmental Protection, Tallahassee, Florida. <a href="http://epic229.dep.state.fl.us/WrmSpa">http://epic229.dep.state.fl.us/WrmSpa</a>. Web-based database, retrieved December 2011.
- Hinkle, J. 2009. History of Aquatic Vegetation in Fanning and Manatee Springs and their Spring Runs. PowerPoint Presentation made on February 12, 2009 to the Manatee and Fanning Springs Working Group.
- Hirth, D. K. 1995. Hydrogeochemical characterization of the Ichetucknee River groundwater basin using multiple tracers and computer modeling near Lake City, Florida. University of Florida, MS Thesis. 116 pp.
- Hisert, R.A. 1994. A multiple tracer approach to determine the ground and surface water relationships in the western Santa Fe River, Columbia County, Florida Ph.D. dissertation University of Florida, Gainesville. 212 pp.
- Hornsby, D. and R. Ceryak. 1998. Springs of the Suwannee River Basin in Florida. Suwannee River Water Management District Report WR99-02. 178 pp.

- Hornsby, D., R. Mattson, and T. Mirti. 2000. Surface water quality and biological annual report. Suwannee River Water Management District, Live Oak, Florida. 153 pp.
- Hughes, S. W. 2004. An Archaeological and Historical Survey of the Manatee Springs State Park Septic System Installation, Levy County, Florida. Ms. on file, Florida Division of Historical Resources, Tallahassee.
- Hydrogeologic Inc. 2011. Groundwater flow and saltwater transport model for the northern district water resources assessment project area. Report to Southwest Florida Water Management District, Brooksville, Florida. 15 pp.
- Jenkins, D., R. McKinney, D. Parker, and M. Wetherington. 2010. 2010 WARN (Water Assessment Regional Network) monitoring atlas. Suwannee River Water Management District, Live Oak, Florida. 46 pp.
- Jablonski, J. 1995. Manatee Springs: A New World Record. Underwater Speleology 22(1):6-9.
- Jones Edmunds and Associates Inc. 2008. Manatee Springs State Park Springhead Shoreline Restoration Study. Report to Florida Department of Environmental Protection, Division of Recreation and Parks, Tallahassee, Florida. 28 pp.
- Jones, G. W., S. B. Upchurch and K. M. Champion. 1996. Origin of Nitrate in Ground Water Discharging from Rainbow Springs, Marion County, Florida. Southwest Florida Water Management District, Brooksville. 155 pp.
- Karst Environmental Services. 1997. Ichetucknee Springs Water Quality Working Group Cooperative Dye Trace: Rose Creek Swallet-Ichetucknee Springs Group, Suwannee River Water Management District.
- Karst Environmental Services. 2009. Manatee Springs dye trace: Chiefland stormwater runoff sinkhole, Levy County Florida, June-September 2009. Final report from Karst Environmental Services, High Springs, Florida.
- Katz, B. G. 2004. Sources of nitrate contamination and age of water in large karstic springs of Florida. Environmental Geology, Volume 46. 689-706 pp.
- Katz, B. G., H. D. Hornsby, J. K. Böhlke, and M. F. Mokray. 1999. Sources and chronology of nitrate contamination in spring waters, Suwannee River basin, Florida. United States Geological Survey Water Resources Investigations Report 99-4252. 54 pp.
- Kelly, M. 2004. Florida river flow patterns and the Atlantic multidecadal oscillation. Draft Report. South West Florida Water Management District, Brooksville, Florida. 80 pp.

- Kincaid, T. 1998. Rapid river water intrusion to the unconfined Floridan aquifer, Environmental & Engineering Geoscience. Volume 4 (3), College Station, Texas.
- Kincaid, T. 2011. How much is too much? Toward a water budget approach to water management. Minimum Flows and Levels Workshop, Power point Presentation. Lecanto, Florida. 26 October 2011.
- Knetsch, J. 2006. The mound has followed a convoluted path. Professional Surveyor Magazine Vol. 26 No. 8, 60-64.
- Kolasa, J., and S. T. A. Pickett. 1992. Ecosystem stress and health: an expansion of the conceptual basis. Journal of Aquatic Ecosystem Health, Volume 1. Pp. 7-13.
- Kurtz, R. C., P. Sinphay, W. E. Hershfeld, A. B. Krebs, A. T. Peery, D. C. Woithe, S. K. Notestein, T. K. Frazer, J. A. Hale, and S. R. Keller. 2003. Mapping and monitoring submerged aquatic vegetation in Ichetucknee and Manatee Springs. Technical Report to Suwannee River Water Management District. 49 pp. + appendices.
- Land Boundary Information System (LABINS). 2003. On-Line Survey Information and Maps for the State of Florida. <a href="http://data.labins.org/2003/">http://data.labins.org/2003/</a>.
- Levy County. 1987. Levy County Comprehensive Plan. Levy County, Florida.
- Light, H. M., M. R. Darst, L. J. Lewis. 2002. Hydrology, vegetation, and soils of riverine and tidal floodplain forests of the lower Suwannee River, Florida, and potential impacts of flow reductions. U.S. Geological Survey Professional Paper 1656A, 124 pp.
- Livingston, E. H. 2003. Florida's Rotating Basin Approach: Towards Better Integration, Coordination, and Cooperation. Bureau of Watershed Management, Florida Department of Environmental Protection. 18 pp.
- Macesich, M. 1988. Geologic interpretation of the aquifer pollution potential in Alachua County, Florida. Open File Report No. 21, Florida Geological Survey, Tallahassee, Florida, 25 pp.
- Maddox, G., J. Lloyd, T. Scott, S. Upchurch and R. Copeland. 1992. Florida's groundwater quality monitoring program: Background geochemistry. Special publication No. 34 Florida Geological Survey. 118 pp.
- Maddox, G., C. Cosper, P. Craig, and R. Copeland. 1998. Groundwater quality and agricultural land use in the Lafayette County very intense study area (VISA). Report #AMR 1998-1. Florida Department of Environmental Protection, Division of Water Facilities Tallahassee, Florida. 4 pp.

- Marella, R. L. and M. P. Berndt. 2005. Water withdrawals and trends from the Floridan aquifer system in the southeastern United States, 1950-2000. United States Geological Survey Circular 1278, 20 pp.
- Martin J. B. and S. L. Gordon. 2000. Surface and ground water mixing, flow paths, and temporal variations in chemical compositions of karst springs. In: Sasowsky ID, Wicks C (eds) Groundwater flow and contaminant transport in carbonate aquifers. Balkema, Rotterdam, The Netherlands. 49 pp.
- Mirti, T. 2001. Springflow assessment of White Sulphur Springs. Proceedings of the 2001 Georgia Water Resources Conference held March 2001. K. J. Hatcher (ed.) Institute of Ecology, University of Georgia, Athens. 49 pp.
- Moody, A. 1998. Cultural Resource Soil Monitoring Assignment on new office mobile site. Ms. on file, Florida Division of Historical Resources, Tallahassee.
- Moody, A. 2003. Concessions Building Drainfield Manatee Springs State Park. Ms. on file, Florida Division of Historical Resources, Tallahassee.
- Moody, A. 2012. Personal communication, park ranger at Manatee Springs and Fanning Springs State Parks.
- Munch, D., D. Toth, C. Huang, J. Davis, C. Fortich, W. Osburn, E. Phlips, E. Quinlan, M. Allen, M. Woods, P. Cooney, R. Knight, R. Clarke, and S. Knight. 2006. Fifty-year retrospective study of the ecology of Silver Springs, Florida. Final report to Florida Department of Environmental Protection, Tallahassee, Florida. 314 pp. + appendices.
- Neuendorf, K. K. E., J. P. Mehl, and J. A. Jackson. 2005. Glossary of geology: Alexandria, American Geological Institute. 779 pp.
- North Central Florida Regional Planning Council (NCFRPC). 2010. The 2010 Statewide Regional Evacuation Study for the North Central Florida Region. Gainesville, Florida.
- Obreza, T. and G. Means. 2006. Characterizing agriculture in Florida's Lower Suwannee River Basin area. University of Florida, Institute of Food and Agricultural Sciences SL 241. 15 pp.
- Odum, H. T., J. Davis, W. Sloan, D. Caldwell, and G. Brodhead. 1953. Productivity of Florida's springs: Project NONR 580 (02). Semi-annual report to Biology Division, Office of Naval Research, Washington D.C. 34 pp.
- Pittman, J., H. Hatzell, and E. Oaksford. 1997. Spring contributions to water quantity and nitrate loads in the Suwannee River during base flow in July 1995. U.S. Geological Survey Water-Resources Investigations Report 97-4152. 12 pp.

- Pittman, C. 2012. Florida's vanishing springs. Tampa Bay Times. (<a href="http://www.tampabay.com/news/environment/water/floridas-vanishing-springs/1262988">http://www.tampabay.com/news/environment/water/floridas-vanishing-springs/1262988</a>). Posted 25 November 2012. Retrieved 11 April 2014.
- Pringle, C. M. 1997. Exploring how disturbance is transmitted upstream: Going against the flow. Journal of the North American Benthological Society. Volume 16, (2), 425-438 pp.
- Puri, H. S. and R. O Vernon. 1964. Summary of the geology of Florida and a guidebook to the classic exposures. Florida Geologic Survey Special Publication Number 5 (revised). 312 pp.
- Robbins, R. 2014. Manatee Springs State Park, Soil Vegetation Investigations. Unpublished report. June 6, 2014, field notes located in the District 2 Administration Office, 4801 Camp Ranch Road, Gainesville, FL.
- Roberson, B. 2005a. Clothesline posts Hickory Camping Loop. Manatee Springs State Park. Ms. on file, Florida Division of Historical Resources, Tallahassee.
- Roberson, B. 2005b. Replace electric lines to Catfish Pavilion. Ms. on file, Florida Division of Historical Resources, Tallahassee.
- Roeder, E. 2004. Manatee Springs Onsite Sewage Treatment and Disposal System Phase I. Florida Department of Health Report to United States Environmental Protection Agency.
- Roeder, E., H. S. Harden, J. P. Chanton, and M. E. Hooks. 2005. Where does it go? Effluent transport in karst observed at two onsite sewage systems. In: Conference Proceedings, 14th Annual Technical Education Conference and Exposition 2005. National Onsite Wastewater Recycling Association, Edgewater, MD.
- Rosenau, J. C., G. L. Faulkner, C. W. Hendry, and R. W. Hull. 1977. Springs of Florida. Bulletin 31 (Revised). United States Geological Survey.
- Scott, T. M., G. H. Means, R. P. Meegan, R. C. Means, S. B. Upchurch, R. E. Copeland, J. Jones, T. Roberts, and A. Willet. 2004. Springs of Florida. Florida Geological Survey Bulletin No. 66. Tallahassee, Florida. 377 pp.
- Sepulveda, N. 2002. Simulation of Ground-Water Flow in the Intermediate and Floridan Aquifer Systems in Peninsular Florida. U. S. Geological Survey Water Resources Investigations Report 02-4009. 130 pp.
- Silvanima, J., P. Hansard and D. Ouellette. 2008. Florida Groundwater Quality: Monitoring network summary 1994-1997. Florida Department of Environmental Protection. Tallahassee, Florida.
- Skiles, W. A., A. Hayes and P. L. Butt. 1991. Ichetucknee hydrogeology study. Karst Environmental Services, High Springs, Florida. 150 pp.

- Slabaugh, J. D., A. O. Jones, W. E. Puckett, and J. N. Schuster. 1996. Soil Survey of Levy County, Florida. United States Department of Agriculture Natural Resources Conservation Service. 297 pp + maps and appendices.
- Smith, K. and R. Mezich. 2004. Managing natural aquatic plant communities in Manatee Springs: The effects of manatee grazing nutrient pollution and flooding. Summer 2044, Florida Aquatic Plant Management Society, Tallahassee, Florida. Volume 26, Number 2, 12-20 pp.
- Smith, L. S. and F. H. Price. 2012. Manatee Springs Archaeological Investigation Report. Manatee Springs Flat LV00825. MS on file. Florida Bureau of Archaeological Research, Division of Historical Resources, Tallahassee, FL.
- Stevenson, R. J., A. Pinowska, A. Albertin, and J. O. Sickman. 2007. Ecological condition of algae and nutrients in Florida springs: The synthesis report. FDEP Contract WM 858. Florida Department Environmental Protection, Tallahassee, Florida. 58 pp.
- Still, D. 2010. Letter from Suwannee River Water Management District Director David Still to Governor Charlie Crist, March 2010.
- Swihart, T. 2011. Florida's water: A fragile resource in a vulnerable state. Resources for the Future Press, New York. 274 pp.
- Suwannee River Water Management District (SRWMD). 2005. Minimum flows and levels establishment for Lower Suwannee River, & estuary, Little Fanning, and Fanning & Manatee Springs. Final Technical Report. Suwannee River Water Management District, Live Oak, Florida. October 2005. 298 pp. + appendices.
- Suwannee River Water Management District. 2006. Surface water quality and biological annual report. Technical Report WR05/06-02, Suwannee River Water Management District, Live Oak, Florida. September 2006. 321 pp.
- Suwannee River Water Management District. 2014. Suwannee River Water Management District Water Data Portal. Web-based water quality data database, accessed April 2014. <a href="http://www.mysuwanneeriver.org/rivers.htm">http://www.mysuwanneeriver.org/rivers.htm</a>
- Suwannee River Water Management District. 2015. Florida Forever Work Plan 2015 Annual Update. Live Oak, Florida.
- Taylor, C. R. 2006. A Survey of Florida Springs to Determine Accessibility to Florida Manatees (*Trichechus manatus latirostris*): Developing a Sustainable Thermal Network. Grant No. EE0010030. Wildlife Trust, St. Petersburg, FL. 66 pp.

- Thomas, T. M., M. C. Granatosky, J. R. Bourque, K. L. Krysko, P. E. Moler, T. Gamble, E. Suarez, E. Leone, K. M. Enge, and J. Roman. 2014. Taxonomic assessment of Alligator Snapping Turtles (Chelydridae: *Macrochelys*), with the description of two new species from the southeastern United States. Zootaxa 3786(2):141-165.
- University of Florida, Bureau of Economic and Business Research (UFL BEBR). 2014. Florida Statistical Abstract 2013.
- U. S. Census Bureau. 2013. *State and County Quickfacts*. <a href="http://quickfacts.census.gov/qfd/index.html">http://quickfacts.census.gov/qfd/index.html</a>, 2014.
- U. S. Department of Commerce, Bureau of Economic Analysis. 2014. 2013 *Personal Income Summary/Per Capital Personal Income*. <a href="http://www.bea.gov/itable/">http://www.bea.gov/itable/</a>.
- U. S. Geological Survey (USGS). 2014. United States Geological Survey Surface-Water Data for Florida. Web-based water quality data database. <a href="http://waterdata.usgs.gov/fl/nwis/sw">http://waterdata.usgs.gov/fl/nwis/sw</a>. Retrieved April 2014.
- Upchurch, S. B. 1992. Quality of water in Florida's aquifer systems. In Maddox, G. L., J. M. Lloyd, T. M. Scott, S. B. Upchurch, and R. Copeland (eds.) Florida's groundwater quality monitoring program--Background hydrogeochemistry: Florida Geological Survey Special Publication 34, 12-63 pp.
- Upchurch, S. B. 2002. Hydrogeochemistry of a karst escarpment. In J.B. Martin, C. M. Wicks, and I. D. Sasowsky (eds.), Hydrogeology and biology of Post-Paleozoic carbonate aquifers. Charles Town, WV, Karst Waters Institute, Special Publication 7:73-75.
- Upchurch, S. B. and K. M. Champion. 2002. Development Potential of the Ichetucknee Springshed. Florida Department of Environmental Protection. Florida. Tallahassee, Florida, Division of State Lands.
- Upchurch, S. B. and K. M. Champion. 2004. Delineation of spring protection areas at five, first magnitude springs in north-central Florida. Suwannee River Water Management District Live Oak, Florida. Draft Technical Report Project number 3008033. 21 pp.
- Upchurch, S. B., K. M. Champion, and J. C. Schneider. 2005. Groundwater chemistry and origin of water discharging from Manatee and Fanning Springs, Levy and Gilchrist Counties, Florida. Suwannee River Water Management District, Live Oak, Florida. 41 pp.

- Upchurch, S. B., J. Chen, and C. R. Cain. 2007. Trends of nitrate concentration in waters of the Suwannee river Water Management District, 2007. Suwannee River Water Management District. Live Oak, Florida, 36 pp.
- USDA NRCS Web Soil Survey. "Web Soil Survey". Accessed January 29, 2015. http://websoilsurvey.nrcs.usda.gov/.
- Verdi, R. J. and S. A. Tomlinson. 2009. A centennial tribute, 1906-2006: History of United States Geological Survey streamgaging activities for the Suwannee River at White Springs, Florida. United States Geological Survey Circular 1330. 43 pp.
- Verdi, R. J., S. A. Tomlinson, and R. L. Marella. 2006. The drought of 1998-2002: Impacts on Florida's hydrology and landscape. United States Geological Survey Circular 1295. 34 pp.
- Verrill, Ruth. 1976. Romantic and Historic Levy County. Storter Printing Company, Gainesville, FL. 162 pp.
- Visit Florida! 2013. 2013 Florida Visitor Survey. Tallahassee, Florida.
- Wetland Solutions Inc. (WSI). 2010. An ecosystem-level study of Florida's springs. FWC Project Agreement No. 08010: Appendix V: Summary of data for Rainbow Springs State Park, 55 pp. 15 Jan. 2010 Wetland Solutions Inc., Gainesville, Florida.
- White, W. 1970. The geomorphology of the Florida peninsula. Geological Bulletin No. 51. State of Florida Department of Natural Resources, Bureau of Geology, Division of Resource Management, Florida Department of Natural Resources, Tallahassee. 172 pp.
- Williams, L. J., A. D. Dausman, and J. C. Bellino. 2011. Relation of aquifer confinement and long-term groundwater level decline in the Floridan aquifer system. Proceedings of the 2011 Georgia Water Resources Conference, held April 11–13, 2011, at the University of Georgia, Athens, Georgia. 2 pp. abstract + map.
- Whitford, L. A. 1956. The communities of algae in springs and spring streams of Florida. Ecology, Volume 31 (3):433-442.
- Younker, D. K. 1991. Resource Management Audit, Manatee Springs State Park. Florida Department of Natural Resources. 16 pp. + appendices.



- **2 Tavares fine sand, 1 to 5 percent slopes –** These Tavares soils are moderately well drained and very deep occurring on sandy uplands. They are nearly level to gently sloping soils with very dark grayish brown fine sands in surface layers extending to a depth of about seven inches. The underlying fine sand is brown to a depth of 41 inches, pale brown to 58 inches and white to 80 inches.
- **3 Orsino fine sand, O to 8 percent slopes –** This unit consists of moderately well drained, very deep Orsino soils. These nearly level to gently rolling soils are on dunes and ridges. Typically, the surface layer is gray fine sand and extends to a depth of four inches. The subsurface layer is fine sand and extends to a depth of about 13 inches. It is very pale brown in the upper four inches, and white below. The subsoil is fine sand and extends to a depth of about 70 inches. It is brownish yellow to a depth of about 48 inches, light yellowish brown to a depth of about 58 inches, and brownish yellow below that. The underlying material is white fine sand.
- 11 Placid and Samsula soils, depressional This unit consists of very poorly drained, very deep Placid and Samsula soils. These nearly level, ponded soils are on depressions. Typically, the surface layer of the Placid soil extends to a depth of about 14 inches. It is black muck in the upper three inches, and very dark gray fine sand below. The underlying material extends beyond a depth of 80 inches. It is light gray fine sand to a depth of about 24 inches, brown fine sand to a depth of about 45 inches, and very pale brown fine sand below that. Typically, the surface layer of the Samsula soil is muck, and extends to a depth of about 47 inches. It is dark brown in the upper six inches, and black below that. The underlying material extends beyond a depth of 80 inches. It is grayish brown fine sand in the upper 15 inches, and light brownish gray fine sand below that.
- 15 Holopaw-Pineda complex, frequently flooded This complex consists of poorly drained, very deep Holopaw and Pineda soils. These nearly level, frequently flooded soils are on the floodplains of rivers and creeks. Typically, the surface layer of the Holopaw soil is very dark gray fine sand, and is about three inches thick. The subsurface layer extends to a depth of about 60 inches. It is light brownish gray fine sand to a depth of about 50 inches, and a pale brown fine sand below that. The subsoil layer extends from a depth of 60 inches to beyond a depth of 80 inches. It is gray sandy clay loam. Typically, the surface layer of the Pineda soil is black fine sand, and is about four inches thick. The subsoil layer is brown fine sand and extends to a depth of about 14 inches. The underlying material extends to a depth of about 35 inches. It is light gray fine sand to a depth of about 28 inches, and white fine sand below that. A loamy subsoil layer extends from a depth of 35 inches to a depth of about 52 inches. It is light gray fine sandy loam. The underlying material extends to a depth beyond 80 inches. It is gray fine sand.
- **16 Chobee-Gator complex, frequently flooded –** This complex consists of very poorly drained, very deep Chobee and Gator soils. These nearly level, frequently flooded soils are on floodplains of rivers and creeks. Typically, the

#### Manatee Springs State Park Soil Descriptions

surface layer of the Chobee soil extends to a depth of about 19 inches. It is dark brown muck in the upper three inches, and very dark gray fine sandy loam below that. The subsoil is dark gray sandy clay loam, and extends to a depth of about 42 inches. The underlying material is gray loamy fine sand, and extends to beyond a depth of 80 inches. Typically, the surface layer of the Gator soil is black muck, and extends to a depth of about 26 inches. The underlying material extends beyond a depth of 80 inches. It is very dark gray fine sandy loam to a depth of about 40 inches, gray sandy clay loam to depth of about 52 inches, and light gray fine sand below that.

- 17 Adamsville fine sand, 0 to 5 percent slopes This soil type is somewhat poorly drained and very deep occurring on low ridges and knolls. The surface layer of these nearly level to gently sloping soils are dark gray fine sand, extending to a depth of about 14 inches. The underlying material is fine sand extending to a depth of 80 inches. These sands are grayish brown to a depth of 32 inches, pale brown to a depth of 43 inches, light gray to 70 inches, and white below.
- **27 Placid and Popash soils, depressional –** This unit consists of very poorly drained, very deep Placid and Popash soils. These nearly level, ponded soils are on depressions that are within areas of flatwoods or on marsh prairies. Typically, the surface layer of the Placid soil is black fine sand, and is about 22 inches thick. The underlying material extends beyond a depth of 80 inches. It is dark gray fine sand in the upper 16 inches, and light brownish gray fine sand below that. Typically, the surface layer of the Popash soil is very dark gray fine sand, and is about 12 inches thick. The subsurface layer extends to a depth of about 45 inches. It is a mixture of dark grayish brown and grayish brown fine sand to a depth of about 30 inches, and light brownish gray fine sand below that. The subsoil extends from a depth of about 45 inches to beyond 80 inches. It is dark gray sandy clay loam.
- 29 Chobee-Bradenton complex, frequently flooded This complex consists of very poorly drained, very deep Chobee soils, and poorly drained, very deep Bradenton soils. These nearly level, frequently flooded soils are on floodplains of rivers and creeks. Typically, the surface layer of the Chobee soil extends to a depth of about 11 inches. It is black fine sandy loam in the upper seven inches, and very dark gray fine sandy loam below. The subsoil layer extends to a depth of 48 inches. It is dark gray sandy clay loam with common pockets of soft calcium carbonate accumulations in the upper 26 inches, and gray sandy clay loam below that. The underlying material is greenish gray fine sandy loam to a depth of about 72 inches, and dark gray fine sand below. Typically, the surface layer of Bradenton soil is black fine sand, and is about four inches thick. The subsurface layer is light brownish gray fine sand extending to a depth of about nine inches. The subsoil layer extends to a depth of about 28 inches. It is dark grayish brown sandy clay loam in the upper nine inches, and grayish brown fine sandy loam below that. The underlying material extends from a depth of about 28 inches to beyond a depth of 80 inches. It is white calcareous fine sandy loam to a depth of about

- 32 inches, strong brown loamy fine sand to a depth of about 48 inches, and light gray fine sand below that.
- 31 Jonesville-Otela-Seaboard complex, 1 to 5 percent slopes These moderately to well drained soils vary in depth from shallow Seaboard soils to moderately deep Jonesville soils to very deep Otela soils. All of these soils are nearly level to gently sloping and occur on karst uplands. Typically, the surface layer of the Jonesville soil is gray fine sand, and is about five inches thick. The subsurface layer extends to a depth of 27 inches and is pale brown fine sand in the upper nine inches and very pale brown fine sand below that. The brownish yellow sandy clay loam subsoil extends to the limestone bedrock at 35 inches. The Otela soil has a surface layer of grayish brown fine sand to a depth of four inches. The subsurface layer is light gray fine sand to about 22 inches, brownish yellow fine sand to about 40 inches, very pale brown fine sand to about 50 inches and brownish yellow fine sand to about 58 inches. Otela subsoil is a yellowish brown sandy clay loam that extends to the limestone bedrock at about 66 inches. The surface layer of the Seaboard soil is dark grayish brown fine sand extending to a depth of eight inches. The underlying material is a pale brown fine sand extending to limestone bedrock at about 17 inches.
- 32 Otela-Tavares complex, 1 to 5 percent slopes This unit consists of moderately well drained, very deep Otela and Tavares soils. These nearly level to gently sloping soils are on karst uplands. Typically, the surface layer of the Otela soil is dark gray fine sand, and is about eight inches thick. The subsurface layer extends to a depth of about 68 inches. It is grayish brown fine sand to a depth of about 18 inches, light brownish gray fine sand to a depth of about 30 inches, very pale brown fine sand to a depth of about 35 inches, white fine sand to a depth of about 41 inches, and very pale brown fine sand below that. The subsoil layer extends from a depth of 68 inches to beyond a depth of 80 inches. It is light yellowish brown fine sandy loam in the upper 10 inches, and gray fine sandy loam below that. Typically, the surface layer of the Tavares soil is dark grayish brown fine sand, and is about nine inches thick. The underlying material is fine sand and extends to beyond a depth of 80 inches. It is grayish brown to a depth of about 18 inches, pale brown to a depth of about 38 inches, very pale brown to a depth of about 48 inches, and white below that.
- **38 Myakka sand –** This unit consists of poorly drained, very deep Myakka soils. These nearly level soils are on areas of flatwoods. Typically, the surface layer is very dark gray sand, and is about five inches thick. The subsurface layer extends to a depth of about 26 inches. It is grayish brown sand in the upper 13 inches, and light gray sand below that. The subsoil layer is organically coated sand, and extends to a depth of about 58 inches. It is black in the upper 14 inches, and very dark gray below that. The underlying material extends from a depth of 58 inches to beyond a depth of 80 inches. It is pale brown sand.
- **42 Ousley-Albany complex, occasionally flooded –** This unit consists of somewhat poorly drained, very deep Ousley and Albany soils. These nearly

#### Manatee Springs State Park Soil Descriptions

level, occasionally flooded soils are on slightly elevated knolls and ridges on flood plains. Typically, the surface layer of the Ousley soil extends to a depth of about 12 inches. It is gray fine sand in the upper four inches, and light gray fine sand below that. The underlying material is fine sand and extends to beyond a depth of 80 inches. It is dark brown to a depth of about 18 inches, yellowish brown to a depth of about 28 inches, light yellowish brown to a depth of about 38 inches, pale brown to a depth of about 65 inches, and light gray below that. Typically, the surface layer of the Albany soil is light brownish gray fine sand and extends to a depth of about six inches. The subsurface layer is brown fine sand to a depth of about 15 inches, and light yellowish brown fine sand to a depth of about 50 inches. The subsoil layer extends from a depth of 50 inches, to beyond a depth of 80 inches. It is yellowish brown sandy clay loam in the upper 15 inches, and light gray sandy clay loam below.



### **LICHENS**

Evans' reindeer lichen	Cladina evansii
Turban cladonia	Cladonia peziziformis
	Heterodermia obscurata
	Parmotrema gardneri
P+ orange powdered	Parmotrema hypoleucinum
	Parmotrema michauxianum
UV-perforated ruffle	
Long-whiskered lichen	Parmotrema rampoddense
	Parmotrema rigidum
	Parmotrema sulphuratum
	Usnea baileyii
Powder-tipped beard lichen	3
Bushy beard lichen	Usnea strigosa

### **FUNGI**

Grisette Ringless honey mushroom Bolete Small chanterele	Amanita vaginata Armillariella tabescens Boletus rubellus Cantharellus minor
Cort Fragrant chanterele Orange jelly	Cortinarius sp. Craterellus odoratus Dacrymyces palmatus Gymnopolis croceoluteus Gymnopolis liquiritiae
Polypore Laccaria Burnt sugar milky Corrugated cap milky Voluminous latex milky Lentinus Polypore Coral	Fomitopsis durescens Laccaria sp. Lactarius aquifluus Lactarius corrugus Lactarius volemis Lentinus crinitus Leucocoprinus fragilissimus Polyporus sp.

### **Manatee Springs State Park Plants**

Common Name	Scientific Name	Primary Habitat Codes (for imperiled species)
Purplebloom russula False turkeytail Turkeytail Turkeytail Turkeytail Turkeytail	Stereum ostrea Trametes cubensis Trametes ectypus Trametes versicolor	
	PTERIDOPHYTES	

Ebony spleenwort	Asplenium platyneuron
Japanese climbing fern	, , ,
	Osmunda regalis L. var. spectabilis
Golden polypody	Phlebodium aureum
Resurrection fern	Pleopeltis polypodioides var. michauxiana
Tailed bracken	Pteridium aquilinum var. pseudocaudatum
Water spangles	Salvinia minima *
Maiden fern	Thelypteris sp.
Netted chain fern	Woodwardia areolata

#### **GYMNOSPERMS**

Red cedar	Juniperus virginiana
Slash pine	Pinus elliottii
Spruce pine	Pinus glabra
Longleaf pine	Pinus palustris
Loblolly pine	Pinus taeda
Bald-cypress	Taxodium distichum
Coontie	Zamia pumila

#### **ANGIOSPERMS**

#### **MONOCOTS**

Ticklegrass	Agrostis hyemalis
Florida bluestem	Andropogon floridanus
Bushy bluestem	Andropogon glomeratus var. pumilus
Elliott's bluestem	Andropogon gyrans
Hairy bluestem	Andropogon longiberbis
Splitbeard bluestem	Andropogon ternarius
Broomsedge bluestem	Andropogon virginicus
Broomsedge bluestem	Andropogon virginicus var. decipiens
Nodding nixie	Apteria aphylla
Greendragon	Arisaema dracontium
Big threeawn	Aristida condensata
Woollysheath threeawn	Aristida lanosa

<sup>\*</sup> Non-native Species ++ Extirpated Species

Common Name	Scientific Name	Primary Habitat Codes (for imperiled species)
Slimspike threeawn	Aristida longesnica	
Tall threeawn		
Arrowfeather threeawn	•	
Wiregrass		hiana
		Tilatia
Virginia snakeroot		
Common carpetgrass		
Big carpetgrass		
Capillary hairsedge Bluethread		
Sandywoods sedge		
Fescue sedge		
Gholson's sedge		
Long's sedge  Southern sandbur		
Slender sandspur	<u> </u>	
Coastal sandbur	•	
Slender woodoats		
Longleaf woodoats		
Florida jointtail grass		DIVI
Asiatic dayflower		
Whitemouth dayflower		
Seven-sisters		
Bermudagrass		
Baldwin's flatsedge	J.	
Swamp flatsedge		
Wiry flatsedge		
Yellow flatsedge	• .	
Epiphytic flatsedge		
Pinebarren flatsedge		
Plukenet's flatsedge	• .	
Manyspike flatsedge		
Nutgrass	Cyperus rotundus *	

Tour arigio natsoago	eyperus tetrugerius
Durban crowfootgrass	Dactyloctenium aegyptium *
Needleleaf witchgrass	Dichanthelium aciculare
Tapered witchgrass	Dichanthelium acuminatum
Needleleaf witchgrass	Dichanthelium angustifolium
Variable witchgrass	Dichanthelium commutatum
Cypress witchgrass	Dichanthelium dichotomum
Cypress witchgrass	Dichanthelium ensifolium var. unciphyllum
Heller's witchgrass	Dichanthelium oligosanthes
Eggleaf witchgrass	Dichanthelium ovale
Hemlock witchgrass	Dichanthelium portoricense
Ravenel's witchgrass	Dichanthelium ravenelii
Roundseed witchgrass	Diabanthali, was and a successor
Rodinasced Witerigrass	Dicnantneilum Spnaerocarpon

Strawcolored flatsedge ............ Cyperus strigosus Fourangle flatsedge ............ Cyperus tetragonus

		Primary Habitat Codes
Common Name	Scientific Name	(for imperiled species)

Roughhair witchgrass	. Dichanthelium strigosum var. leucoblepharis
Southern crabgrass	. Digitaria ciliaris
Blanket crabgrass	. Digitaria serotina
Violet crabgrass	
Upright burrhead	
Dwarf burrhead	. Echinodorus tenellus
Baldwin's spikerush	. Eleocharis baldwinii
Sand spikerush	. Eleocharis montevidensis
Viviparous spikerush	
Indian goosegrass	. Eleusine indica *
Green-fly orchid	. Epidendrum conopseum
Elliott's lovegrass	. Eragrostis elliottii
Coastal lovegrass	
Centipedegrass	
Fourspike fingergrass	
Pinewoods fingergrass	. Eustachys petraea
Bearded skeletongrass	
Waterthyme	
Common yellow stargrass	
Cogongrass	
Forked rush	
Shore rush; Grassleaf rush	
Needlepod rush	. Juncus scirpoides
Path rush	
Looseflower waterwillow	. Justicia ovata
Fragrant spikesedge	
Whitehead bogbutton	
Dotted duckweed	
Little duckweed	
Amer. spongeplant; Frog's bit	
Italian ryegrass	•
Southern waternymph	. Najas guadalupensis
Woodsgrass; Basketgrass	. Oplismenus hirtellus
Beaked panicum	·
Redtop panicum	
Bluejoint panicum	
Bahiagrass	
Brownseed paspalum	
Early paspalum	
Water paspalum	·
Thin paspalum	. Paspalum setaceum
Blackseed needlegrass	
Water-lettuce	
Annual bluegrass	
Pickerelweed	
Giant orchid	. Pteroglossaspis ecristataSH

		Primary Habitat Codes
Common Name	Scientific Name	(for imperiled species)

Starrush whitetop	. Rhynchospora colorata
Shortbristle horned beaksedge	. Rhynchospora corniculata
Gray's beaksedge	
Narrowfruit horned beaksedge	
Sandyfield beaksedge	
Southern beaksedge	
Plumed beaksedge	
Dwarf palmetto	. Sabal minor
Cabbage palm	. Sabal palmetto
Silver plumegrass	. Saccharum alopecuroides
Narrow plumegrass	. Saccharum baldwinii
Sugarcane plumegrass	
American cupscale	Sacciolenis striata
Grassy arrowhead	
Springtape	
Crimson bluestem	
Little bluestem	
Fringed nutrush	
Netted nutrush	
Tall nutgrass	
Cultivated rye	
Saw palmetto	
Yellow bristlegrass	. Setaria parviflora
Narrowleaf blue-eyed grass	. Sisyrinchium angustifolium
Nash's blueeyed grass	. Sisyrinchium nashii
Annual blueeyed grass	
Earleaf greenbrier	. Smilax auriculata
Saw greenbrier	
Cat greenbrier	
Sarsaparilla vine	
Jackson vine	
Slender indiangrass	
Lopsided Indiangrass	<u> </u>
Prairie wedgescale	
	. Sporehophons obtasata . Sporobolus compositus var. clandestinus
Smutgrass	
Pineywoods dropseed	
St. Augustinegrass	
Bartram's airplant	
Ballmoss	
Spanish moss	
Carolina fluffgrass	
Purpletop tridens	. Tridens flavus
Chapman's purpletop tridens	. Tridens flavus var. chapmanii
	Triphora trianthophorosMEH
American eelgrass	
-	

Common Name	Scientific Name	Primary Habitat Codes (for imperiled species)

Squirreltail fescue	Vulpia elliotea
Brazilian watermeal	Wolffia brasiliensis
Florida mudmidget	Wolffiella gladiata
Richard's yelloweyed grass	Xyris jupicai
Tall yelloweyed grass	Xyris platylepis
Spanish bayonet	Yucca aloifolia
Adam's needle	Yucca filamentosa

Adam's needle	. Yucca filamentosa
DICOTS	
Slender threeseed mercury	Acalypha gracilens
Red maple	
	. Acer saccharum ssp. floridanum
	. Acmella oppositifolia var. repens
Red buckeye	
Lesser snakeroot	
Hammock snakeroot	
Mimosa	
Alligatorweed	
Common ragweed	
Bastard false indigo	
Clusterspike false indigo	
Peppervine	
Eastern bluestar	. Amsonia tabernaemontana
Indianhemp	. Apocynum cannabinum
Devil's walkingstick	. Aralia spinosa
Thymeleaf sandwort	. Arenaria serpyllifolia *
Pinewoods milkweed	. Asclepias humistrata
Swamp milkweed	. Asclepias perennis
Velvetleaf milkweed	
Butterflyweed	. Asclepias tuberosa
Showy milkwort	
Slimleaf pawpaw	
Smallflower pawpaw	
Dwarf pawpaw	
Groundsel tree; Sea-myrtle	
Herb-of-grace	
Coastalplain honeycombhead	
White wild indigo	
Pineland wild indigo	•
Twining screwstem	•
Alabama supplejack	
River birch	
Beggarticks	
Crossvine	
False nettle; Bog hemp	
Watershield	. Brasenia schreberi

		Primary Habitat Codes
Common Name	Scientific Name	(for imperiled species)

False boneset	
Paper mulberry	Broussonetia papyrifera *
Carolina fanwort	
American beautyberry	
Trumpet creeper	
American hornbeam	Carpinus caroliniana
Water hickory	Carya aquatica
Pignut hickory	Carya glabra
Mockernut hickory	Carya tomentosa
Sugarberry; Hackberry	
Spadeleaf	
Pineland butterfly pea	Centrosema arenicola
Spurred butterfly pea	Centrosema virginianum
Common buttonbush	Cephalanthus occidentalis
Coontail	Ceratophyllum demersum
Partridge pea	
Spotted sandmat	Chamaesyce maculata
Prostrate sandmat	Chamaesyce prostrata
Mexican tea	Chenopodium ambrosioides
Cottony goldenaster	Chrysopsis gossypina
Spotted water hemlock	Cicuta maculate
Camphor-tree	
Purple thistle	Cirsium horridulum
Swamp leather-flower	Clematis crispa
Browne's savory	
Atlantic pigeonwings	
Tread-softly	
Blue mistflower	Conoclinium coelestinum
American squawroot	Conopholis americana
Canadian horseweed	
Leavenworth's tickseed	
Roughleaf dogwood	
Swamp dogwood	•
May haw	
Cockspur hawthorn	
Parsley hawthorn	
Michaux's hawthorn	
Dwarf hawthorn	
Slender scratchdaisy	
Lanceleaf rattlebox	
Rabbitbells	Crotalaria rotundifolia
Vente conmigo	Croton glandulosus
Pineland croton	
Rushfoil	
Roadside croton	
Compact dodder	
L	

		Primary Habitat Codes
Common Name	Scientific Name	(for imperiled species)

	. Cyclospermum leptophyllum *
Titi	<i>3</i>
Summer farewell	·
Hoary ticktrefoil	
Panicled beggarweed	
Pinebarren ticktrefoil	
Threeflower ticktrefoil	
Florida balm	
Carolina ponysfoot	
Poor Joe	
Virginia buttonweed	
Common persimmon	
Drymary	
Water hyacinth	. Eichhornia crassipes *
Tall elephantsfoot	. Elephantopus elatus
Smooth elephantsfoot	
Devil's grandmother	. Elephantopus tomentosus
American burnweed	. Erechtites hieraciifolius
Oakleaf fleabane	. Erigeron quercifolius
Prairie fleabane	. Erigeron strigosus
Dogtongue wild buckwheat	. Eriogonum tomentosum
Coralbean; Cherokee bean	
White thoroughwort	•
Dogfennel	·
Yankeeweed	
Roundleaf thoroughwort	
Lateflowering thoroughwort	
Common fig	
Pink thoroughwort	
White ash	
Carolina ash; pop ash	. Fraxinus caroliniana
Cottonweed	
Downy milkpea	
Eastern milkpea	3
Coastal bedstraw	
Hairy bedstraw	•
Stiff marsh bedstraw	
Pennsylvania everlasting	
Spoonleaf purple everlasting	
Southern beeblossom	
Blue huckleberry	· · · · · · · · · · · · · · · · · · ·
Yellow jessamine	
Water locust	•
Rabbit tobacco	•
	. Gonolobus suberosus
Roundfruit hedgehyssop	
Roundinal Hougonyssup	. Granda virginiana

		Primary Habitat Codes
Common Name	Scientific Name	(for imperiled species)

	Halasia sanalina
Carolina silverbell	
Carolina frostweed	
Camphorweed	
Queen-devil	S .
Innocence; Roundleaf bluet	•
Whorled marshpennywort	
St. Peter's-wort	
Bedstraw St. John's-wort	3,
St. Andrew's-cross	31
Dwarf St. John's-wort	
Tropical bushmint	
Carolina holly; Sand holly	
Large gallberry	
Possumhaw	. Ilex decidua
American holly	. Ilex opaca
Yaupon	. Ilex vomitoria
Carolina indigo	. Indigofera caroliniana
Hairy indigo	. Indigofera hirsuta *
Virginia willow	
Piedmont marshelder	
Looseflower waterwillow	. Justicia ovata
Virginia dwarfdandelion	. Krigia virginica
Grassleaf lettuce	
Lantana; Shrubverbena	
Thymeleaf pinweed	
Pineland pinweed	
Lion's-ear	
Virginia pepperweed	
Hairy lespedeza	
Creeping lespedeza	
Tall lespedeza	·
Pinscale fayfeather	
Fewflower fayfeather	
Shortleaf gayfeather	•
Gopher apple	
Canadian toadflax	
Apalachicola toadflax	
Sweetgum	
	. Lobelia cardinalisFS
Downy lobelia	
	·
Creeping primrosewillow	
Coastalplain staggerbush	
Southern magnolia	
	. Matelea floridana
Axilflower	. IVIECALUUTIIA ACUITIITIALA

		Primary Habitat Codes
Common Name	Scientific Name	(for imperiled species)

Black medick	
Snow squarestem	
Shade mudflower	Micranthemum umbrosum
Climbing hempvine	Mikania scandens
Sensitive brier	Mimosa quadrivalvis
Partridgeberry	Mitchella repens
Lax hornpod	Mitreola petiolata
Spotted beebalm	Monarda punctata
Indianpipe	Monotropa uniflora
Southern bayberry; Wax myrtle	Myrica cerifera
European watercress	Nasturtium officinale *
Water tupelo	
Blackgum	Nyssa sylvatica
Swamp tupelo	
Spatterdock; Yellow pondlily	
Cutleaf eveningprimrose	
Bosc's mille graines	
Flattop mille graines	
Clustered mille graines	
Pricklypear	
Wild olive	
Eastern hophornbeam	Ostrya virginiana
Common yellow woodsorrel	
Butterweed	
Coastalplain palafox	
American nailwort	
Baldwin's nailwort	
Rugel's nailwort	<u> </u>
Virginia creeper	
Purple passionflower	
Yellow passionflower	
Hale's pentodon	
Red bay	
Swamp bay	
Oak mistletoe	
Turkey tangle fogfruit	
Carolina leafflower	=
Chamber bitter	<del>-</del>
False dragonhead	
American pokeweed	
	Piriqueta cistoides ssp. caroliniana
Narrowleaf silkgrass	
Waterelm	• . •
Common plantain	
Dense flower knotweed	
Bog smartweed	
- g	- J J - · · - · · · · · J - · · · · ·

<sup>\*</sup> Non-native Species ++ Extirpated Species

### **Manatee Springs State Park Plants**

Common Name	Scientific Name	Primary Habitat Codes (for imperiled species)
Dotted smartweed	Polygonum nunctatum	
Rustweed  Marsh mermaidweed		
Carolina laurelcherry		
Black cherry		
Flatwoods plum; Hog plum Common hoptree; Wafer ash		
Blackroot		ım
	. 3	arri
Mock bishopsweed  Florida mountainmint	•	m I IN/I\A/
Carolina desertchicory		
Bastard white oak		3
Chapman's oak		
•	•	
Spanish oak; Southern red oak		
Sand live oak	<u> </u>	
Bluejack oak		
Turkey oak		
Laurel oak; Diamond oak		
Overcup oak		
Sand post oak		
Swamp chestnut oak		
Myrtle oak	3	
Water oak	<u> </u>	
Willow oak		
Running oak		
Live oak		
Carolina buckthorn		
West Indian meadowbeauty		
Pale meadowbeauty		
Winged sumac	•	
Brownhair snoutbean	_	
Doubleform snoutbean		
Michaux's snoutbean		
Dollarleaf		
Tropical Mexican clover		
Rough Mexican clover		
Sand blackberry		
Sawtooth blackberry		
Southern dewberry		
Carolina wild petunia		
Heartwing dock		
Coastal rosegentian		
Carolina willow		
Azure blue sage		
Lyreleaf sage		
Pineland pimpernel	. Samolus valerandi ssp. pa	arvitiorus

		Primary Habitat Codes
Common Name	Scientific Name	(for imperiled species)

Canadian blacksnakeroot	Sanicula Canadensis
Chinese tallow tree	Sapium sebiferum *
Lizard's tail	•
Helmet skullcap	
Privet wild sensitive plant	<u> </u>
Maryland wild sensitive plant	
Coffeeweed; Sicklepod	
Whitetop aster	
Hemlock waterparsnip	
Common wireweed	
Indian hemp; Cuban jute	
Gum bully	
Florida bully	
Rufous Florida bully	
Chapman's goldenrod	
Roughfruit scaleseed	
Bristly scaleseed	·
Queensdelight	
Pineland scalypink	Stipulicida setacea
Pink fuzzybean	Strophostyles umbellata
Coastalplain dawnflower	
American snowbell	
Eastern silver aster	Symphyotrichum concolor
Rice button aster	Symphyotrichum dumosum
Common sweetleaf	Symplocos tinctoria
Scurf hoarypea	Tephrosia chrysophylla
Florida hoarypea	Tephrosia florida
Sprawling hoarypea	
Pineland nerveray	Tetragonotheca helianthoides
Wood sage	
	Tilia americana var. caroliniana
Eastern poison ivy	
Wavyleaf noseburn	
Greater Marsh St. John's-Wort	=
Forked bluecurls	
White clover	
Clasping Venus' looking-glass	
Winged elm	
Cedar elm	
American elm	
Leafy badderwort	
Sparkleberry	
•	
Highbush blueberry	
Darrow's blueberry	
Shiny blueberry	
Deerberry	vaccinium stammeum

<sup>\*</sup> Non-native Species ++ Extirpated Species

## **Manatee Springs State Park Plants**

Common Name	Scientific Name	Primary Habitat Codes (for imperiled species)
Tall ironweed	. Vernonia angustifolia	
Neckweed	. Veronica peregrina	
Walter's viburnum	. Viburnum obovatum	
Rusty blackhaw	. Viburnum rufidulum	
Florida vetch	. Vicia floridana	
Early blue violet	. Viola palmata	
Common blue violet	. Viola sororia	
Prostrate blue violet	. Viola walteri	
Summer grape	. Vitis aestivalis	
Muscadine	. Vitis rotundifolia	
Hercules-club	. Zanthoxylum clava-hercu	lis

Mollusks

#### **INVERTEBRATES**

Asian Clam	Corbicula fluminea *S	RST
	Elliptio icterina	
•	Toxolasma paulus	
	Villosa villosa	
3		
Crayfish		
	Crangonyx hobbsi	
	Procambarus lucifugus	
	Procambarus pallidus	
White tubercled Crayfish	Procambarus spiculifer	RST
N. Florida Spider Cave Crayfish.	Troglocambarus maclanei	4CV
Beetles	Aconthocinus absolutus	ATC.
<u> </u>	Acanthocinus obsoletus	
	Aegomorphus modestus	
	Anelaphus inermis	
	Astylopsis fascipennis	
	Cicindela punctulata	
	Dorcaschema cinereum	
	Eburia distincta	
Ivory-marked Beetle	Eburia quadrigeminata	MTC
	Ecyrus dasycerus	
	Elaphidion mucronatum	
	Elytrimitatrix undata	
	Enaphalodes atomarius	
	Enaphalodes rufulus	
	Hippopsis lemniscata	
Flat-faced Longhorn	Leptostylopsis planidorsus	ИTС
Flat-faced Longhorn	Leptostylopsis terraecolor	<b>NTC</b>
Flat-faced Longhorn	Leptostylus asperatus	ИTС
Flat-faced Longhorn	Leptostylus transversus	ИTС
Flat-faced Longhorn	Liopinus alpha	<b>MTC</b>
Hardwood Stump Borer Beetle	Mallodon dasystomus	<b>MTC</b>
	Pelonium leucophaeum	
	Prionus imbricornis	
	Strangalia luteicornis	
	Urographis fasciatus	
Grasshoppers (GH)	A - /	
	Achurum carnatum	
Rrown Minter PH	Amblytropidia mysteca	VIIC

Common Name	Scientific Name	Primary Habitat Codes (for all species)
Southern Greenstriped GH Handsome Florida GH	. •	
Spottedwinged GH	. Orphulella pelidna	MTC
Mayflies		
Amer. Sand-burrowing Mayfly . Acid Gunkophile Mayfly		
Dragonflies		
Common Green Darner		
Southeastern Spineyleg		
Prince Baskettail		
Eastern Pondhawk		
Bar-winged Skimmer		
Slaty Skimmer		
Needham's Skimmer		
Great Blue Skimmer		
Umber Shadowfly		
Blue Dasher	5 , 0 ,	
Carolina Saddlebags	. Tramea carolina	MTC
Butterflies		
Gulf Fritillary	. Agraulis vanillae	MTC
Red Spotted Purple		
Pipe-vine Swallowtail	. Battus philenor	SH, UP UMW
Juniper Hairstreak		
Red-banded Hairstreak		
Gemmed Satyr		
Barred Yellow		
Zebra Swallowtail	3	
Carolina Satyr	, ,	
Fiery Skipper		
Buckeye		
Viola's Wood Satyr		
Eastern Tiger Swallowtail		
Palamedes Swallowtail	• •	
Spicebush Swallowtail		
Cloudless Sulfur		
Zabulon Skipper		
Whirlabout		
Question Mark		
King's Hairstreak		
Gray Hairstreak	-	
Northern Cloudywing		
Dorantes Long-tail		
Long-tailed Skipper	•	MTC
	FISH	

		Primary Habitat Codes
Common Name	Scientific Name	(for all species)

	. Acipenser oxyrinchus desotoi	
Alabama Shad	. Alosa alabamae	BST, SRST
White Catfish	. Ameiurus catus	BST, SRST
Yellow Bullhead	. Ameiurus natalis	BST, SRST
Brown Bullhead	. Ameiurus nebulosus	BST, SRST
Spotted Bullhead	. Ameiurus serracanthus	BST, SRST
•	. Amia calva	
	. Anguilla rostrata	
	. Aphredoderus sayanus	
	. Archosargus probatocephalus	
	. Elassoma okefenokee	
	. Elassoma zonatum	
	. Enneacanthus gloriosus	
	. Erimyzon sucetta	
	. Esox americanus americanus	
	Esox niger	
	. Etheostoma edwini	
	. Etheostoma fusiforme	
	. Fundulus seminolis	
	. Gambusia holbrooki	
	. Heterandria formosa	
	. Ictalurus punctatus	
	. Lepisosteus ossens	
	. Lepisosteus platyrhincus	
	. Lepomis auritus	
	. Lepomis gulosus	
	. Lepomis macrochirus	
	. Lepomis microlophus	
	. Lepomis punctatus	
	. Lucania goodei	
	. Micropterus notius	
	. Micropterus salmoides floridanus	
	. Minytrema melanops	
	. Mugil cephalus	
	. Notemigonus crysoleucas	
	. Notropis harperi	
	. Notropis maculatus	
	. Notropis petersoni	
	. Noturus gyrinus	
•	. Poecilia latipinna	
	. Pomoxis nigromaculatus	
· ·	. Strongylura marina	
	. Trinectes maculatus	
J =		. ,

### **AMPHIBIANS**

Common Name	Scientific Name	Primary Habitat Codes (for all species)
Frogs and Toads Southern Toad	. Eleutherodactylus planiro . Hyla chrysoscelis . Lithobates sphenocephal . Pseudacris crucifer	ostris *MTC MEH, AF laMEH, AF BS, SWLK
Salamanders Mole Salamander Eastern Newt		
	REPTILES	
Crocodilians American Alligator	. Alligator mississippiensis	SBST, SRST
Turtles Florida Softshell Turtle	. Chelydra serpentina osce . Gopherus polyphemus . Kinosternon baurii . Kinosternon subrubrum . . Macrochelys temminckii. . Pseudemys concinna suv . Pseudemys nelsoni . Pseudemys peninsularis . Sternotherus minor mino . Sternotherus odoratus . Trachemys scripta elegal	eola
Lizards Green Anole	. Anolis sagrei *	DV SCF, SH UMW MEH SH, UMW

#### **Snakes**

Common Name	Scientific Name	Primary Habitat Codes (for all species)
Florida Cottonmouth	. Coluber constrictor priapo . Coluber flagellum flagellum e Crotalus adamanteus . Drymarchon couperi . Heterodon platyrhinos . Heterodon simus . Lampropeltis extenuata . Nerodia erythrogaster . Nerodia fasciata pictivent . Nerodia taxispilota . Pantherophis alleghanien . Pantherophis guttatus . Tantilla relicta	us       MEH, UMW         um       SH, UMW         SCF, UMW, SH       SCF, SH, UMW         UMW       UMW         SH, UMW       SH, UMW         SRST, BST       SRST, SRST         SRST, BST       SRST, BST         SIS       MEH         SH, UMW       SH, UMW
	BIRDS	
Waterfowl Canada Goose Wood Duck Ring-necked Duck Lesser Scaup Hooded Merganser  Partridges, Grouse, and Turk	. Aix sponsa	SWLK, SRST, BST SWLK SWLK
Wild Turkey		BF, MEH, UMW, UP
New World Quail Northern Bobwhite	. Colinus virginianus	UMW, SH
Grebes Pied-billed Grebe	. Podilymbus podiceps	SWLK
Storks Wood Stork	. Mycteria americana	DM, SWLK
Cormorants Double-crested Cormorant	. Phalocrocorax auritus	SWLK, SRST, BST
Anhingas Anhinga	. Anhinga anhinga	SWLK, SRST, BST
Pelicans American White Pelican Herons, Egrets, and Bitterns		osSWLK, OF

Common Name	Scientific Name	Primary Habitat Codes (for all species)
Great Blue Heron Great Egret Snowy Egret Little Blue Heron Tricolored Heron Cattle Egret Green Heron Black-crowned Night-Heron Yellow-crowned Night-Heron	Ardea alba Egretta thula Egretta caerulea Egretta tricolor Bubulcus ibis Butorides virescens Nycticorax nycticorax	SWLKSRSTSWLK, SKLK, SRSTSWLKDV, OFSWLK, SKLK, SRSTSWLK
I bises and Spoonbills White Ibis	Eudocimus albus	DM, SWLK, SRST
New World Vultures Black Vulture Turkey Vulture		
Hawks, Eagles, and Kites Osprey Swallow-tailed Kite Mississippi Kite Bald Eagle Northern Harrier Red-shouldered Hawk Broad-winged Hawk Red-tailed Hawk	Elanoides forficatus Ictinia mississippiensis Haliaeetus leucocephalus Circus cyaneus Buteo lineatus	
Rails and Coots Purple Gallinule Common Gallinule American Coot	Gallinula chloropus	SWLK
<b>Limpkins</b> Limpkin	Aramus guarauna	SRST, BST
Sandpipers Spotted Sandpiper Wilson's Snipe American Woodcock	Gallinago gallinago	DM, SWLK
Pigeons and Doves Rock Dove Mourning Dove Common Ground-Dove	Zenaida macroura	MTC

### Cuckoos

Common Name	Scientific Name	Primary Habitat Codes (for all species)
Yellow-billed Cuckoo	. Coccyzus americanus	MEH, UMW, BF
Owls Eastern Screech-Owl Great Horned Owl Barred Owl	. Bubo virginianus	MEH, UMW, UP
Nightjars Common Nighthawk Chuck-will's-widow Eastern Whip-poor-will	. Antrostomus carolinensis	MEH, UMW
Swifts Chimney Swift	. Chaetura pelagica	OF
<b>Hummingbirds</b> Ruby-throated Hummingbird	. Archilochus colubris	UMW, UP
Kingfishers Belted Kingfisher	. Ceryle alcyon	SRST, BST, SWLK
Woodpeckers Red-headed Woodpecker Red-bellied Woodpecker Yellow-bellied Sapsucker Downy Woodpecker Hairy Woodpecker Northern Flicker Pileated Woodpecker	. Melanerpes carolinus Sphyrapicus varius Picoides pubescens Picoides villosus Colaptes auratus	MTC MEH, BF, UMW MTC UMW, UP SH, UP
Tyrant Flycatchers Acadian Flycatcher Eastern Phoebe Eastern Kingbird Gray Kingbird	. Sayornis phoebe	UP, UMW, SH SH, DV
Shrikes Loggerhead Shrike	. Lanius ludovicianus	SH, DV
Vireos White-eyed Vireo Yellow-throated Vireo Blue-headed Vireo Red-eyed Vireo	. Vireo flavifrons	UP, UMW, SH MEH, UMW

# **Crows and Jays**

<sup>\*</sup> Non-native Species ++ Extirpated Species

Common Name	Scientific Name	Primary Habitat Codes (for all species)
Blue Jay Florida Scrub Jay Fish Crow American Crow	. Aphelocoma coerulescens . Corvus ossifragus	S <sup>++</sup> SCF OF
Swallows Tree Swallow Bank Swallow Barn Swallow	. Riparia riparia	OF
Tits and Allies Carolina Chickadee Tufted Titmouse		
Wrens House Wren Carolina Wren		
Kinglets Golden-crowned Kinglet Ruby-crowned Kinglet		
Old World Warblers and Gna Blue-gray Gnatcatcher		MTC
Thrushes Eastern Bluebird Veery Swainson's Thrush Hermit Thrush American Robin	. Catharus fuscescens . Catharus ustulatus . Catharus guttatus	MEH, UMW MEH, UMW MEH, UMW
Mockingbirds and Thrashers Gray Catbird Northern Mockingbird Brown Thrasher	. Dumetella carolinensis . Mimus polyglottos	SH, SCF, DV
Starlings European Starling	. Sturnus vulgaris *	DV
<b>Waxwings</b> Cedar Waxwing	. Bombycilla cedrorum	SH, UP, UMW, OF
New World Warblers Ovenbird Worm-eating Warbler Louisiana Waterthrush Northern Waterthrush	. Helmitheros vermivorum . Parkesia motacilla	MEH, UMW FS, BS, BST, SRST

Common Name	Scientific Name	Primary Habitat Codes (for all species)
Golden-winged Warbler Black-and-white Warbler Prothonotary Warbler Tennessee Warbler Orange-crowned Warbler Hooded Warbler American Redstart Cape May Warbler Northern Parula Magnolia Warbler Blackburnian Warbler Yellow Warbler Blackpoll Warbler Black-throated Blue Warbler Palm Warbler	Vermivora chrysoptera Mniotilta varia Protonotaria citrea Oreothlypis peregrina Setophaga citrina Setophaga tigrina Setophaga magnolia Setophaga fusca Setophaga petechia Setophaga striata Setophaga caerulescens	
Pine Warbler	Setophaga pinus	MTCUMW, UP, SHMTCUMW, UP, SHSH, UP
Sparrows and Allies Eastern Towhee Chipping Sparrow White-throated Sparrow White-crowned Sparrow	Spizella passerina Zonotrichia albicollis	SH, DV MEH, SH
Cardinals, Grosbeaks and Bound Northern Cardinal	Cardinalis cardinalis Pheucticus ludovicianus	MEH
Blackbirds and Allies Red-winged Blackbird Eastern Meadowlark Rusty Blackbird Common Grackle Brown-headed Cowbird	Sturnella magna Euphagus carolinus Quiscalus quiscula	SH BS, FS SH, DV
Finches and Allies American Goldfinch  Old World Sparrows House Sparrow		

		Primary Habitat Codes
Common Name	Scientific Name	(for all species)

# **MAMMALS Didelphids** Virginia Opossum ...... Didelphis virginiana ......MTC **Insectivores** Eastern Mole ...... Scalopus aquaticus ...... UMW **Bats** Rafinesque's Big-eared Bat...... Corynorhinus rafinesquii..........AF, MEH Edentates Nine-banded Armadillo ........... Dasypus novemcinctus \* .................MTC Lagomorphs **Rodents** Beaver.................BST Southeastern Pocket Gopher .... Geomys pinetis ....... SH, UMW **Carnivores** River Otter ...... BST, SRST Bobcat .......MTC Striped Skunk......Mephitis mephitis ......MEH, UMW Raccoon.......Procyon lotor......MTC Gray Fox ...... Urocyon cinereoargenteus .......MEH, UMW Florida Black Bear ...... Ursus americanus floridanus ......MTC **Manatees** West Indian Manatee......SRST, BST **Artiodactyls**

## **Primary Habitat Codes**

TERRESTRIAL	
Beach Dune	
Coastal Berm	
Coastal Grassland	
Coastal Strand	
Dry Prairie	
Keys Cactus Barren	
Limestone Outcrop	
Maritime Hammock	
Mesic Flatwoods	
Mesic Hammock	
Pine Rockland	
Rockland Hammock	
Sandhill	
Scrub	
Scrubby Flatwoods	
Shell Mound	
Sinkhole	
Slope Forest	
Upland Glade	
Upland Hardwood Forest	
Upland Mixed Woodland	
Upland Pine	
Wet Flatwoods	
Xeric Hammock	XH
PALUSTRINE	
Alluvial Forest	AF
Basin Marsh	BM
Basin Swamp	BS
Baygall	
Bottomland Forest	
Coastal Interdunal Swale	
Depression Marsh	DM
Dome Swamp	DS
Floodplain Marsh	
Floodplain Swamp	FS
Glades Marsh	GM
Hydric Hammock	
Keys Tidal Rock Barren	
Mangrove Swamp	
Marl Prairie	
Salt Marsh	SAM
Seepage Slope	SSL
Shrub Bog	
Slough	
Slough Marsh	
Strand Swamp	
	\\/D

## **Primary Habitat Codes**

LACUSTRINE	
Clastic Upland Lake CUL	_K
Coastal Dune Lake CDL	_K
Coastal Rockland Lake CRL	_K
Flatwoods/Prairie FPL	K
Marsh LakeML	_K
River Floodplain LakeRFL	_K
Sandhill Upland Lake SUL	_K
Sinkhole Lake SKL	_K
Swamp LakeSWL	_K
DIVEDING	
RIVERINE	`т
Alluvial Stream	
Blackwater Stream BS	
Seepage Stream	
Spring-run Stream SRS	<b>)</b> I
SUBTERRANEAN	
Aquatic Cave AC	Ì٧
Terrestrial Cave TC	:V
ESTUARINE	
Algal Bed EA	ιR
Composite SubstrateECP	
Consolidated Substrate ECN	
Coral Reef EC	
Mollusk ReefEM	
Octocoral Bed EO	
Seagrass Bed ESG	
Sponge BedESP	
Unconsolidated SubstrateEU	
Worm Reef EW	

# **Primary Habitat Codes**

WARINE	
Algal Bed	
Composite Substrate	MCPS
Consolidated Substrate	MCNS
Coral Reef	MCR
Mollusk Reef	MMR
Octocoral Bed	MOB
Seagrass Bed	MSGB
Sponge Bed	
Unconsolidated Substrate	
Worm Reef	MWR
ALTERED LANDCOVER TYPES	
Abandoned field/Abandoned pasture	AFP
Agriculture	
Artificial Pond	
Borrow Area	
Canal/ditch	
Clearcut pine plantation	
Clearing/Regeneration	
Developed	
Impoundment	
Invasive exotic monoculture	
Pasture - improved	
Pasture - semi-improved	
Pine plantation	
Restoration Natural Community	
Road	
Spoil area	
Successional hardwood forest	
Utility corridor	
-	
MISCELLANEOUS	
Many Types of Communities	
Overflying	OF



### **Imperiled Species Ranking Definitions**

The Nature Conservancy and the Natural Heritage Program Network (of which FNAI is a part) define an <u>element</u> as any exemplary or rare component of the natural environment, such as a species, natural community, bird rookery, spring, sinkhole, cave or other ecological feature. An <u>element occurrence</u> (EO) is a single extant habitat that sustains or otherwise contributes to the survival of a population or a distinct, self-sustaining example of a particular element.

Using a ranking system developed by The Nature Conservancy and the Natural Heritage Program Network, the Florida Natural Areas Inventory assigns two ranks to each element. The global rank is based on an element's worldwide status; the state rank is based on the status of the element in Florida. Element ranks are based on many factors, the most important ones being estimated number of Element occurrences, estimated abundance (number of individuals for species; area for natural communities), range, estimated adequately protected EOs, relative threat of destruction, and ecological fragility.

Federal and State status information is from the U.S. Fish and Wildlife Service; and the Florida Fish and Wildlife Conservation Commission (animals), and the Florida Department of Agriculture and Consumer Services (plants), respectively.

### **FNAI GLOBAL RANK DEFINITIONS**

G1 Critically imperiled globally because of extreme rarity (5 or fewer occurrences or less than 1000 individuals) or because of extreme vulnerability to extinction due to some natural or fabricated factor.
G2
G3 Either very rare or local throughout its range (21-100 occurrences or less than 10,000 individuals) or found locally in a restricted range or vulnerable to extinction of other factors.
G4 apparently secure globally (may be rare in parts of range)
G5 demonstrably secure globally
GH of historical occurrence throughout its range may be rediscovered (e.g., ivory-billed woodpecker)
GX believed to be extinct throughout range
GXC extirpated from the wild but still known from captivity or cultivation
G#? Tentative rank (e.g., G2?)
G#G# range of rank; insufficient data to assign specific global rank (e.g., G2G3)
G#T# rank of a taxonomic subgroup such as a subspecies or variety; the G portion of the rank refers to the entire species and the T portion refers to the specific subgroup; numbers have same definition as above (e.g., G3T1)
G#Q rank of questionable species - ranked as species but questionable whether it is species or subspecies; numbers have same definition as above (e.g., G2Q)

# Imperiled Species Ranking Definitions

G#T#Q same as above, but validity as subspecies or variety is questioned.
GU due to lack of information, no rank or range can be assigned (e.g., GUT2).
G? Not yet ranked (temporary)
S1 Critically imperiled in Florida because of extreme rarity (5 or fewer occurrences or less than 1000 individuals) or because of extreme vulnerability to extinction due to some natural or man-made factor.
S2 Imperiled in Florida because of rarity (6 to 20 occurrences or less than 3000 individuals) or because of vulnerability to extinction due to some natural or man-made factor.
S3 Either very rare or local throughout its range (21-100 occurrences or less than 10,000 individuals) or found locally in a restricted range or vulnerable to extinction of other factors.
S4 apparently secure in Florida (may be rare in parts of range)
S5 demonstrably secure in Florida
SH of historical occurrence throughout its range, may be rediscovered (e.g., ivory-billed woodpecker)
SX believed to be extinct throughout range
SA accidental in Florida, i.e., not part of the established biota
SE an exotic species established in Florida may be native elsewhere in North America
SN regularly occurring but widely and unreliably distributed; sites for conservation hard to determine
SU due to lack of information, no rank or range can be assigned (e.g., SUT2).
S? Not yet ranked (temporary)
N Not currently listed, nor currently being considered for listing, by state or federal agencies.

### **LEGAL STATUS**

## **FEDERAL**

(Listed by the U. S. Fish and Wildlife Service - USFWS)

LE Listed as Endangered Species in the List of Endangered and Threatened Wildlife and Plants under the provisions of the Endangered Species Act. Defined as any species that is in danger of extinction throughout all or a significant portion of its range.
PE Proposed for addition to the List of Endangered and Threatened Wildlife and Plants as Endangered Species.
LT Listed as Threatened Species. Defined as any species that is likely to become an endangered species within the near future throughout all or a significant portion of its range.
PT Proposed for listing as Threatened Species.
C Candidate Species for addition to the list of Endangered and Threatened Wildlife and Plants. Defined as those species for which the USFWS currently has on file sufficient information on biological vulnerability and threats to support proposing to list the species as endangered or threatened.
E(S/A) Endangered due to similarity of appearance.
T(S/A) Threatened due to similarity of appearance.
EXPE, XE Experimental essential population. A species listed as experimental and essential.
EXPN, XN Experimental non-essential population. A species listed as experimental and non-essential. Experimental, nonessential populations of endangered species are treated as threatened species on public land, for consultation purposes.

### **STATE**

# ANIMALS... (Listed by the Florida Fish and Wildlife Conservation Commission - FWC)

	•
FE	Federally-designated Endangered
FT	Federally-designated Threatened
FXN	Federally-designated Threatened Nonessential Experimental Population
* *	Federally-designated Threatened species due to similarity of appearance
	Listed as Threatened Species by the FWC. Defined as a species, subspecies, or isolated population, which is acutely vulnerable to environmental alteration, declining in number at a rapid rate, or whose range or habitat, is decreasing in area at a rapid rate and therefore is

### **Imperiled Species Ranking Definitions**

destined or very likely to become an endangered species within the near future.

SSC...... Listed as Species of Special Concern by the FWC. Defined as a population which warrants special protection, recognition or consideration because it has an inherent significant vulnerability to habitat modification, environmental alteration, human disturbance or substantial human exploitation that, in the near future, may result in its becoming a threatened species.

# PLANTS ..... (Listed by the Florida Department of Agriculture and Consumer Services - FDACS)

- LE ...... Listed as Endangered Plants in the Preservation of Native Flora of Florida Act. Defined as species of plants native to the state that are in imminent danger of extinction within the state, the survival of which is unlikely if the causes of a decline in the number of plants continue, and includes all species determined to be endangered or threatened pursuant to the Federal Endangered Species Act of 1973, as amended.
- LT ...... Listed as Threatened Plants in the Preservation of Native Flora of Florida Act. Defined as species native to the state that are in rapid decline in the number of plants within the state, but which have not so decreased in such number as to cause them to be endangered.



These procedures apply to state agencies, local governments, and non-profits that manage state-owned properties.

#### A. General Discussion

Historic resources are both archaeological sites and historic structures. Per Chapter 267, Florida Statutes, 'Historic property' or 'historic resource' means any prehistoric district, site, building, object, or other real or personal property of historical, architectural, or archaeological value, and folklife resources. These properties or resources may include, but are not limited to, monuments, memorials, Indian habitations, ceremonial sites, abandoned settlements, sunken or abandoned ships, engineering works, treasure trove, artifacts, or other objects with intrinsic historical or archaeological value, or any part thereof, relating to the history, government, and culture of the state."

### B. Agency Responsibilities

Per State Policy relative to historic properties, state agencies of the executive branch must allow the Division of Historical Resources (Division) the opportunity to comment on any undertakings, whether these undertakings directly involve the state agency, i.e., land management responsibilities, or the state agency has indirect jurisdiction, i.e., permitting authority, grants, etc. No state funds should be expended on the undertaking until the Division has the opportunity to review and comment on the project, permit, grant, etc.

State agencies shall preserve the historic resources which are owned or controlled by the agency.

Regarding proposed demolition or substantial alterations of historic properties, consultation with the Division must occur, and alternatives to demolition must be considered.

State agencies must consult with Division to establish a program to location, inventory and evaluate all historic properties under ownership or controlled by the agency.

### C. Statutory Authority

Statutory Authority and more in depth information can be found at: <a href="http://www.flheritage.com/preservation/compliance/guidelines.cfm">http://www.flheritage.com/preservation/compliance/guidelines.cfm</a>

### D. Management Implementation

Even though the Division sits on the Acquisition and Restoration Council and approves land management plans, these plans are conceptual. Specific information regarding individual projects must be submitted to the Division for review and recommendations.

Managers of state lands must coordinate any land clearing or ground disturbing activities with the Division to allow for review and comment on the proposed project. Recommendations may include, but are not limited to: approval of the project as submitted, cultural resource assessment survey by a qualified professional archaeologist, modifications to the proposed project to avoid or mitigate potential adverse effects.

Projects such as additions, exterior alteration, or related new construction regarding historic structures must also be submitted to the Division of Historical Resources for review and comment by the Division's architects. Projects involving structures fifty years of age or older, must be submitted to this agency for a significance determination. In rare cases, structures under fifty years of age may be deemed historically significant. These must be evaluated on a case by case basis.

Adverse impacts to significant sites, either archaeological sites or historic buildings, must be avoided. Furthermore, managers of state property should make preparations for locating and evaluating historic resources, both archaeological sites and historic structures.

### E. Minimum Review Documentation Requirements

In order to have a proposed project reviewed by the Division, certain information must be submitted for comments and recommendations. The minimum review documentation requirements can be found at:

http://www.flheritage.com/preservation/compliance/docs/minimum\_review\_docum\_entation\_requirements.pdf.

\* \* \*

Questions relating to the treatment of archaeological and historic resources on state lands should be directed to:

Deena S. Woodward
Division of Historical Resources
Bureau of Historic Preservation
Compliance and Review Section
R. A. Gray Building
500 South Bronough Street
Tallahassee, FL 32399-0250

Phone: (850) 245-6425

Toll Free: (800) 847-7278 Fax: (850) 245-6435

The criteria to be used for evaluating eligibility for listing in the National Register of Historic Places are as follows:

- Districts, sites, buildings, structures, and objects may be considered to have significance in American history, architecture, archaeology, engineering, and/or culture if they possess integrity of location, design, setting, materials, workmanship, feeling, and association, and:
  - a) are associated with events that have made a significant contribution to the broad patterns of our history; and/or
  - **b)** are associated with the lives of persons significant in our past; and/or
  - embody the distinctive characteristics of type, period, or method of construction, or that represent the work of a master, or that possess high artistic values, or that represent a significant and distinguishable entity whose components may lack individual distinction; and/or
  - d) have yielded, or may be likely to yield, information important in prehistory or history.
- Ordinarily cemeteries, birthplaces, or graves of historical figures; properties owned by religious institutions or used for religious purposes; structures that have been moved from their original locations; reconstructed historic buildings; properties primarily commemorative in nature; and properties that have achieved significance within the past 50 years shall not be considered eligible for the *National Register*. However, such properties will qualify if they are integral parts of districts that do meet the criteria or if they fall within the following categories:
  - a) a religious property deriving its primary significance from architectural or artistic distinction or historical importance; or
  - b) a building or structure removed from its original location but which is significant primarily for architectural value, or which is the surviving structure most importantly associated with a historic person or event; or
  - a birthplace or grave of an historical figure of outstanding importance if there is no appropriate site or building directly associated with his productive life; or
  - a cemetery which derives its primary significance from graves of persons of transcendent importance, from age, distinctive design features, or association with historic events; or

- e) a reconstructed building, when it is accurately executed in a suitable environment and presented in a dignified manner as part of a restoration master plan, and no other building or structure with the same association has survived; or a property primarily commemorative in intent, if design, age, tradition, or symbolic value has invested it with its own exceptional significance; or
- a property achieving significance within the past 50 years, if it is of exceptional importance.

# Preservation Treatments as Defined by Secretary of Interior's Standards and Guidelines

**Restoration** is defined as the act or process of accurately depicting the form, features, and character of a property as it appeared at a particular period of time by means of the removal of features from other periods in its history and reconstruction of missing features from the restoration period. The limited and sensitive upgrading of mechanical, electrical and plumbing systems and other coderequired work to make properties functional is appropriate within a restoration project.

**Rehabilitation** is defined as the act or process of making possible a compatible use for a property through repair, alterations and additions while preserving those portions or features that convey its historical, cultural or architectural values.

**Stabilization** is defined as the act or process of applying measures designed to reestablish a weather resistant enclosure and the structural stability of an unsafe or deteriorated property while maintaining the essential form as it exists at present.

**Preservation** is defined as the act or process of applying measures necessary to sustain the existing form, integrity and materials of an historic property. Work, including preliminary measures to protect and stabilize the property, generally focuses upon the ongoing maintenance and repair of historic materials and features rather than extensive replacement and new construction. New exterior additions are not within the scope of this treatment; however, the limited and sensitive upgrading of mechanical, electrical and plumbing systems and other code-required work to make properties functional is appropriate within a preservation project.



Manatee Springs State Park
Forest Resource Assessment
Prepared by: Doug Longshore, Senior Forester, Florida Forest Service
August 2013

At the request of Anne Barkdoll, Biologist, Division of Recreation and Parks, a forest resource assessment was prepared for five zones within the Manatee Springs State Park. A field visit was made on August 22, 2013.

#### Zones MS-5A and MS-5B

This is a stand of 38-year-old planted slash pine that has been third row select thinned in past years. The stand was mechanically site prepared prior to planting based upon the old windrows found throughout the stand. These windrows are now supporting various upland hardwoods of merchantable size. The stand has been prescribe burned in past years.

Further thinning of the slash pine is not recommended at this time. The tree crowns are open and not overcrowded while still providing adequate fuel for prescribe fires. When the decision is made to begin longleaf restoration within this stand, I would recommend delineating five to ten-acre, irregularly shaped areas, randomly spaced within this stand. These areas would be clearcut of pine and hardwood. Windrows extending into these areas could be rehabbed at this time. These areas would be chemically site prepared and planted to longleaf pine. Over time, as additional areas were added to this restoration effort, a mosaic of varying ages and densities of longleaf pine would be created.

### Zone MS-5D

This stand is a mixture of scrubby hardwood and scattered slash pine. There are isolated areas within this stand where the slash pine is the dominant species in the overstory. Since these areas of pine are relatively small, it is suggested combining any forest management work such as thinning, with scheduled work that may take place in zones MS-5B.

#### Zone 3C & 3E

These stands are comprised primarily of mature slash, longleaf pine and upland hardwood. Much like ZoneMS-5D, the pine is concentrated in small patches and quite scattered in the remaining areas. These areas have been prescribe burned in past years. Positive results of the burning can be observed in these areas where the pine component provides adequate fuel for hardwood control. Continue prescribe burning these areas with the intent of gradually pushing back the hardwood edge of these" pine patches". Over time, these areas may provide relatively competition free areas suitable for natural regeneration or possibly hand planting of longleaf pine.