

MAP DIRECT

For Environmental Resource Permitting, Domestic Wastewater, Potable Water, Stormwater, Solid Waste and Air

Shanell Bosch, George Ugartemendia, Jessica Douglas South District Office Florida Department of Environmental Protection

Microsoft Teams | Nov. 8, 2023

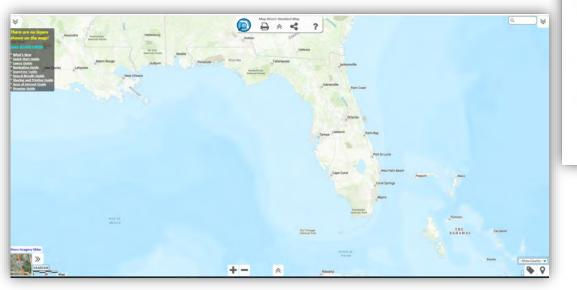


MAP DIRECT FLORIDA DEPARTMENT OF ENVIRONMENTAL PROTECTION

Access <u>Map Direct</u> from the DEP <u>South</u> <u>District homepage</u>.

There are also tutorials on YouTube for working in this software:

- Map Direct Quick Start Documents.
- YouTube Tutorial Series.





ENVIRONMENTAL RESOURCE PERMITTING

Map Direct



ENVIRONMENTAL RESOURCE PERMITTING FLORIDA DEPARTMENT OF ENVIRONMENTAL PROTECTION

- Self-Certifications: The self-certification process allows the user to enter information and certify that their single-family dock project is exempt from requiring a DEP permit.
- **Exemptions:** No permit required if activity meets thresholds defined in statute or rule.
- **General Permits:** Activities that have been determined to have minimal direct and secondary impacts.
- Individual Permits: All other activities that do not qualify for exemption or general permit and are assessed on an individual, case-by-case basis.

Common Projects and Activities:

- Docks.
- Seawalls.
- Boat lifts and canopies.
- Upland construction generating stormwater runoff.
- Dredge and fill of wetland or surface waters.
- Artificial reefs and living shorelines.
- Utilities.



MAP DIRECT ERP

FLORIDA DEPARTMENT OF ENVIRONMENTAL PROTECTION



Create and share your own maps from thousands of available data layers provided by dozens of agencies including DEP.

- Map Direct Quick Start Documents
- YouTube Tutorial Series

Helpful data layers on Map Direct can include:

- Florida Soil Survey Geographic Database (SSURGO).
- National Wetlands Inventory.
- Environmental Resource Permitting.
- Florida Aquatic Preserves.
- State Lands.
- Outstanding Florida Waters.
- Property Appraiser.





MAP DIRECT ERP FLORIDA DEPARTMENT OF ENVIRONMENTAL PROTECTION





O Ex	empt GENCY ACT	
● 64 PE	R SUB	
O EE	E R TYPE	Rec
	RP ROGRAM	You
	7/29/2015 CVD DATE	÷.
	8/19/2015 CT DATE	
ETT D	8/19/2020 (PIR DATE	
	7/29/2015 OMP DATE	
	WARDS_K OCESSOR	
	Single family nev	v boat dock
F	Remove existing dock a sq ft dock and	
	itude: 26° 53' 56.83	

INFORMATION PORTAL

DEP Facility/Site Details and Associated Documents

Facility/Site Details Facility/Site ID = ERP_336888 Facility/Site Name = HEILER, ROLF / 412223231003 / CANAL Address = 4050 LA COSTA ISLAND CT City = PUNTA GORDA County = CHARLOTTE District = SD

cords on this page = 3 of 3

PER.

DESC

PROJ

DESC

w 332

ur search returned these documents available online from DEP's unrestricted EDMS catalogs: ck on the View link below to open a specific document.

Document Date		Document Type and Subject
08/19/2015	PERMIT - ISSUED - DENIED - TERMINATED RELATED 001 ISSUED FINAL EXEMPTION Permit Number:0336888001EE	
07/31/2015	PERMIT APPLICATION RELATED 001 NMFS REVIEW REQUEST	
07/29/2015	PERMIT APPLICATION RELATED 001 APPLICATION INSTALL DOCK & BOAT LIFT	

You can search properties by address or Facility/Site ID. In Oculus: ERP_336888 In Map Direct: 336888

DOMESTIC WASTEWATER

Map Direct



DOMESTIC WASTEWATER FLORIDA DEPARTMENT OF ENVIRONMENTAL PROTECTION

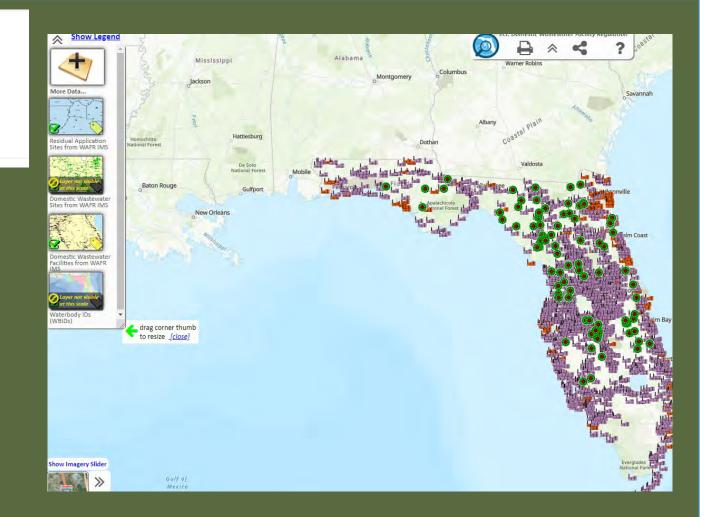
Map Direct Gallery

Click the images below to open the maps, or select them from the drop down list.

Choose Category	~	I	Choose Map
-----------------	---	---	------------

Please click a map link below to open it in a new tab.

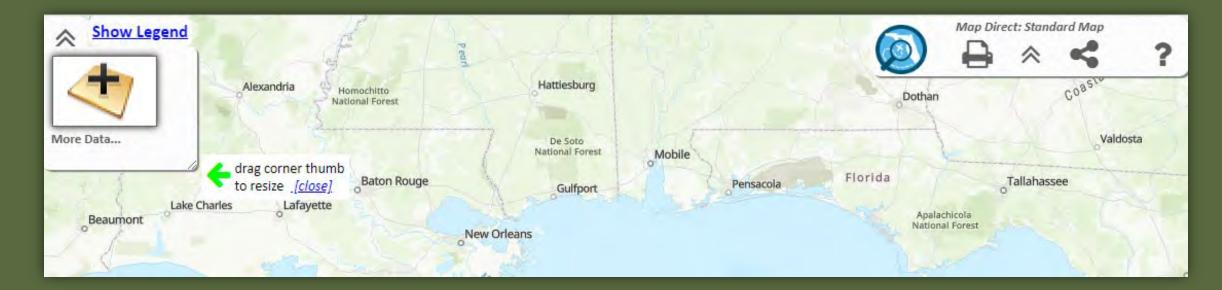
Domestic Wastewater Facility Regulation





DOMESTIC WASTEWATER FLORIDA DEPARTMENT OF ENVIRONMENTAL PROTECTION

To add data layer in Map Direct, select the double arrows in the top left corner and click "More Data..."





DOMESTIC WASTEWATER

FLORIDA DEPARTMENT OF ENVIRONMENTAL PROTECTION

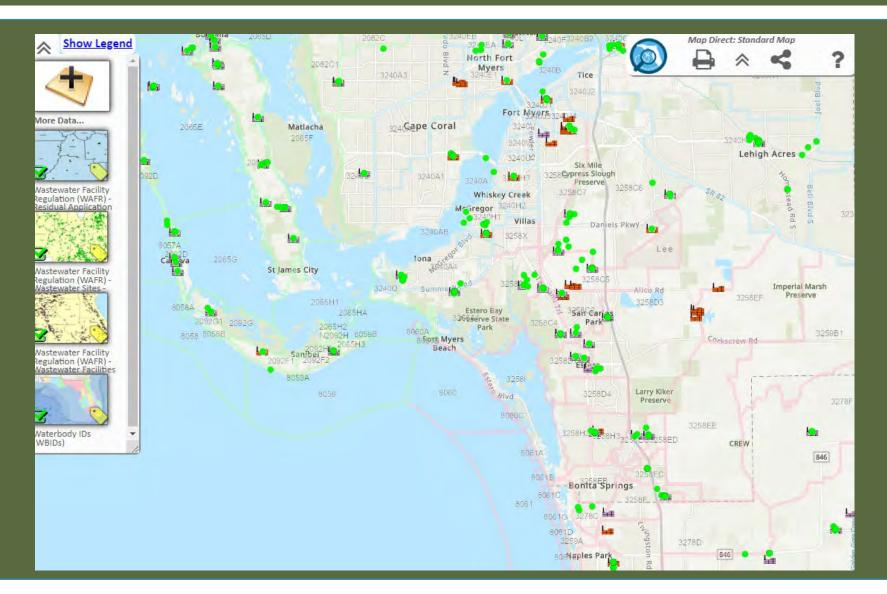
Direct search

Add More Data to the Map	×	
Add REST Endpoint Layer 💁 Add Shapefile 🕹 Add ArcGIS Online Item 🎒 🖓 Add Storm Imagery 🗒 Add Layers by Div	ision	
4332 Total Items Available. Q WAFR Need Help Searching?	×	
	ince to Search Criteria	In the Map Direct sear
Page 1/1 Items 1 - 9 of 9 Not finding what you are looking for? Widen Filter	Back to Top	bar, type "WAFR" for
Web Map Shared by FDEPMapDirect :: Florida Department of Environmental Protect		applicable data layers.
Idep More Information		
Add Layers to Map Open as New Map		
Wastewater Facility Regulation (WAFR) - Wastewater Sites Feature Layer Shared by FDEPOpenDataPortal :: Florida Department of Environme 12558 Locations 35 Attributes	Back to Top Intal Protection	
Interpretation More Information Download as: Shapefile CSV Spreadsheet KML GeoJSON	Layers	
Add Layer to Map	ال Wastewater Facility Regulation (WAFR) - Resi Feature Layer	dual Application Sites - Residual Application Sites from WAFR IMS
	(U) Wastewater Facility Regulation (WAFR) - Was Feature Layer	tewater Sites - Wastewater Sites from WAFR IMS
	四 Wastewater Facility Regulation (WAFR) - Was Feature Layer	tewater Facilities - Wastewater Facilities from WAFR IMS
	四 Waterbody IDs (WBIDs) Feature Layer	



DOMESTIC WASTEWATER FLORIDA DEPARTMENT OF ENVIRONMENTAL PROTECTION

Wastewater data layers applied and visible.



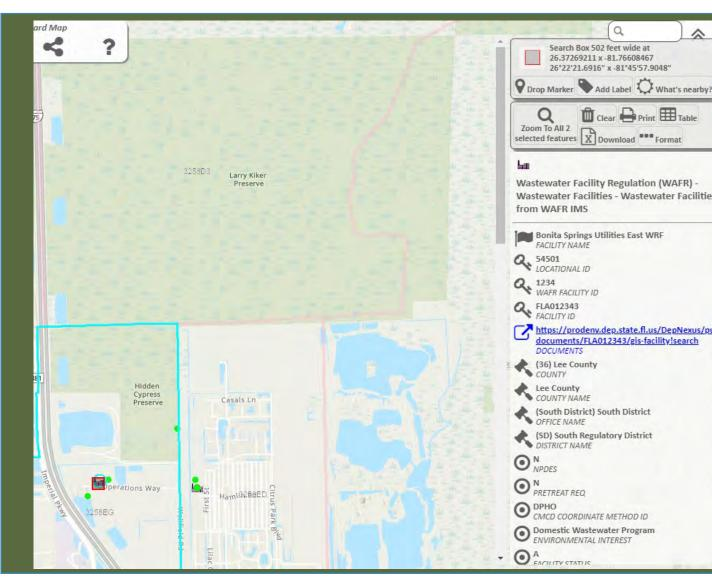


DOMESTIC WASTEWATER DATA LAYERS FLORIDA DEPARTMENT OF ENVIRONMENTAL PROTECTION

- Wastewater Facility Regulation (WAFR) Wastewater Facilities.
- Wastewater Facility Regulation (WAFR) Residual Application.
- Wastewater Facility Regulation (WAFR) Wastewater Sites.
- Waterbody IDs (WBIDs).
- Waters Not Attaining Standard (WNAS).



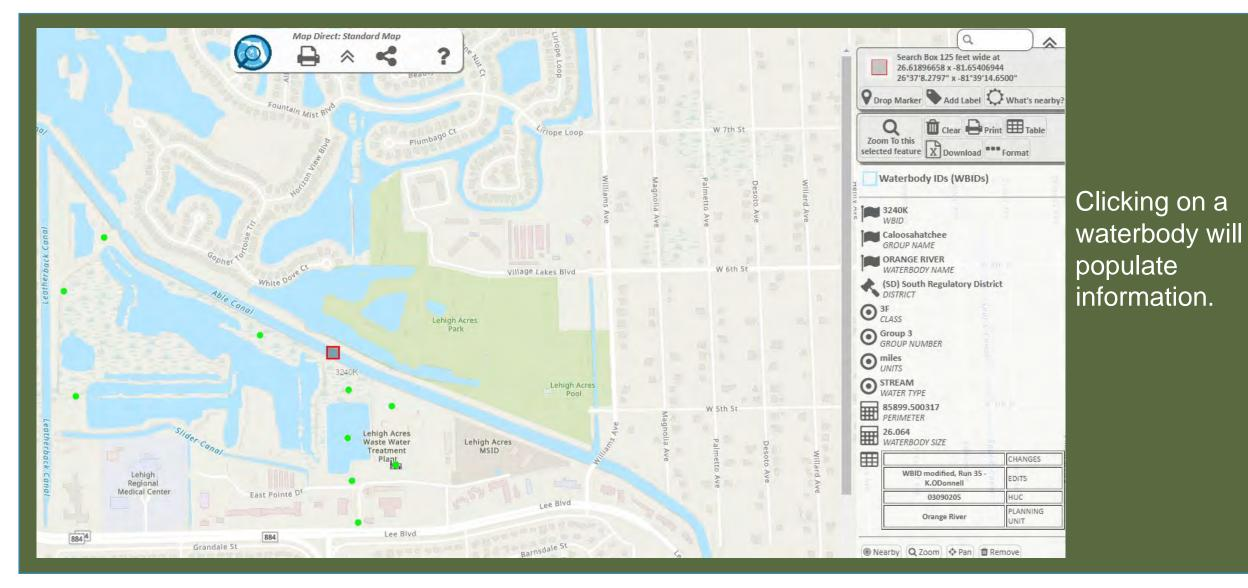
DOMESTIC WASTEWATER FLORIDA DEPARTMENT OF ENVIRONMENTAL PROTECTION



Clicking on an icon will populate information for that site along with a link to related documents.



DOMESTIC WASTEWATER FLORIDA DEPARTMENT OF ENVIRONMENTAL PROTECTION

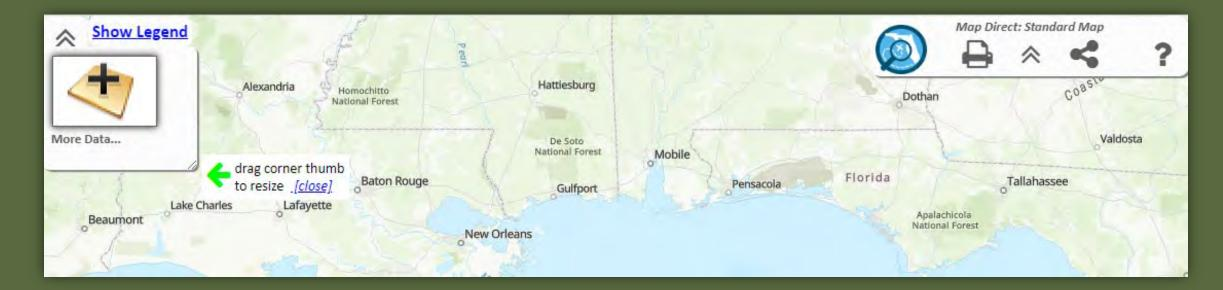


SOLID WASTE AND AIR

Map Direct



To add data layer in Map Direct, select the double arrows in the top left corner and click "More Data..."



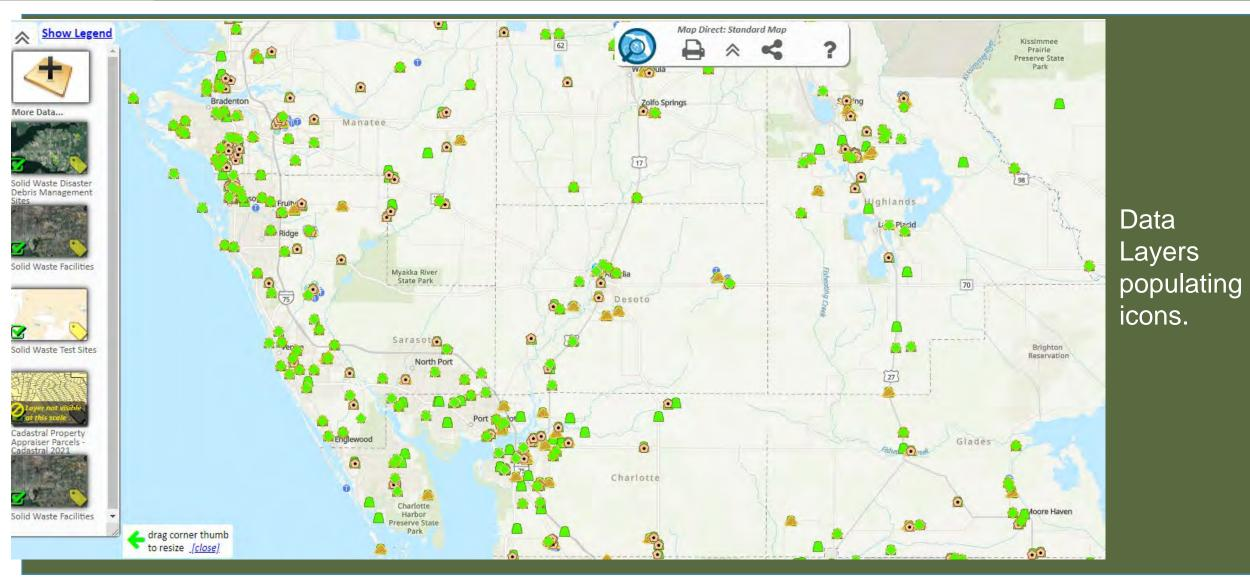


SOLID WASTE

FLORIDA DEPARTMENT OF ENVIRONMENTAL PROTECTION

Add More Data to the Map	
Add REST Endpoint Layer Add Shapefile Add ArcGIS Online Item Add ArcGIS Online Item Add Storm Imager Add Storm Imager Add Layers by Division Add Laye	In the Map Direct Search bar type
Page 1/4 Not finding what you are looking for? Widen Filter Solid Waste Map Back to Top Web Map Shared by FDEPMapDirect :: Florida Department of Environmental Protection More Information Add Layers to Map Open as New Map	"Solid Waste" for applicable layers. Select: Solid Waste Map.
Authoritative Back to Top fdep Feature Layer Shared by FDEPOpenDataPortal :: Florida Department of Environmental Protection 12654 Locations 38 Attributes More Information Download as: Shapefile CSV Spreadsheet KML GeoJSON Add Layer to Map	







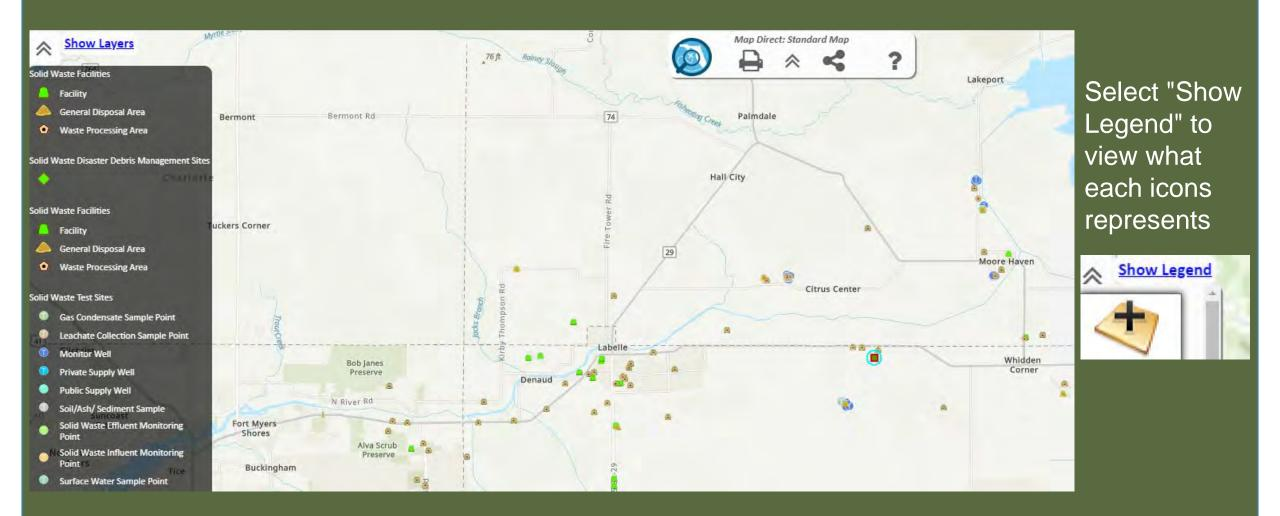
SOLID WASTE DATA LAYERS FLORIDA DEPARTMENT OF ENVIRONMENTAL PROTECTION

- Solid Waste Disaster Debris Management Sites.
- Solid Waste Facilities.
- Solid Waste Test Sites.
- Cadastral Property Appraiser Parcels.



SOLID WASTE

FLORIDA DEPARTMENT OF ENVIRONMENTAL PROTECTION





AIR

FLORIDA DEPARTMENT OF ENVIRONMENTAL PROTECTION

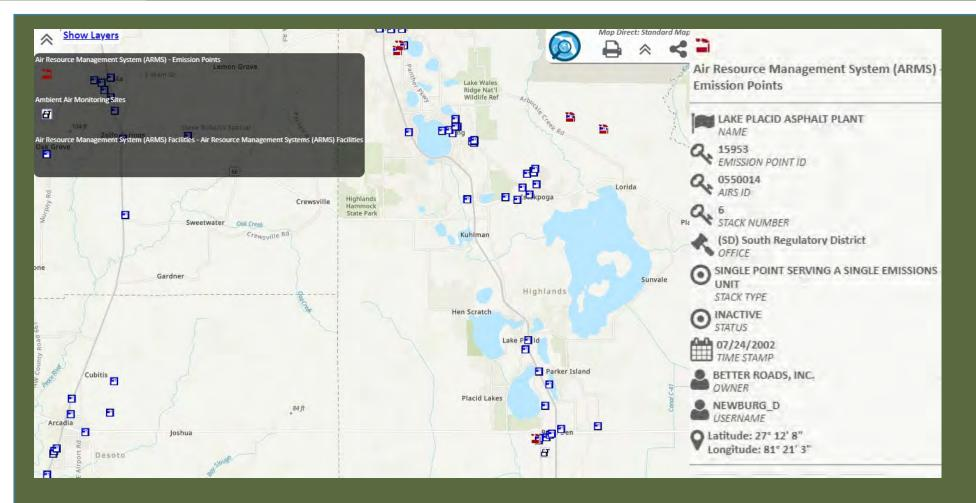
	Image: Show Lege Imag
Page 1/7 Items 1 - 20 of 125	for? Widen Filter More Data
Air Resources Management Map Web Map Shared by FDEPMapDirect :: Florida Department of Environ More Information Add Layers to Map Open as New Map	
In the Map Direct search bar, type "Air" for applicable data layers.	Ambient Air Monitoring Sites





AIR

FLORIDA DEPARTMENT OF ENVIRONMENTAL PROTECTION



Selecting an icon will populate information. For information on what each icon represents select "Show Legend".



AIR DATA LAYERS FLORIDA DEPARTMENT OF ENVIRONMENTAL PROTECTION

- Air Resource Management Systems (ARMS)- Emissions.
- Air Resource Management Systems (ARMS)- Facilities.
- Ambient Air Monitoring Sites.

POTABLE WATER

Map Direct



POTABLE WATER

FLORIDA DEPARTMENT OF ENVIRONMENTAL PROTECTION

Add More Data to the Map	*
4307 Total Items Available. Q pws Need Help Searching? Show Only Items From Florida Department of Environmental Protection All Content Types I g by Relevance to Search Criteria Compact View Page 1/1 Items 1 - 5 of 5 Not finding what you are looking for? Widen Filter	X
Authoritative Public Water Supply (PWS) Plants (Non-Federal) Back to Top Feature Layer Shared by FDEPOpenDataPortal :: Florida Department of Environmental Protection 5761 Locations 32 Attributes More Information Download as: Shapefile CSV Spreadsheet KML GeoJSON Add Layer to Map	Search "PWS" for applicable
Public Water Supply (PWS) Wells (Non-Federal) Back to Top Feature Layer Shared by FDEPOpenDataPortal :: Florida Department of Environmental Protection 9452 Locations 42 Attributes More Information Download as: Shapefile CSV Spreadsheet KML GeoJSON Add Layer to Map	data layers.
Authoniative Back to Top Geo Feature Layer Shared by FDEPOpenDataPortal (: Florida Department of Environmental Protection Geo Geo and an antibutes More Information Download as: Shapefile CSV Spreadsheet KML GeoJSON Add Layer to Map	
2017 Map of Surface Water Plants Back to Top Web Map Shared by Sami.McKee@Floridadep.gov_FDEP :: Florida Department of Environmental Protection	

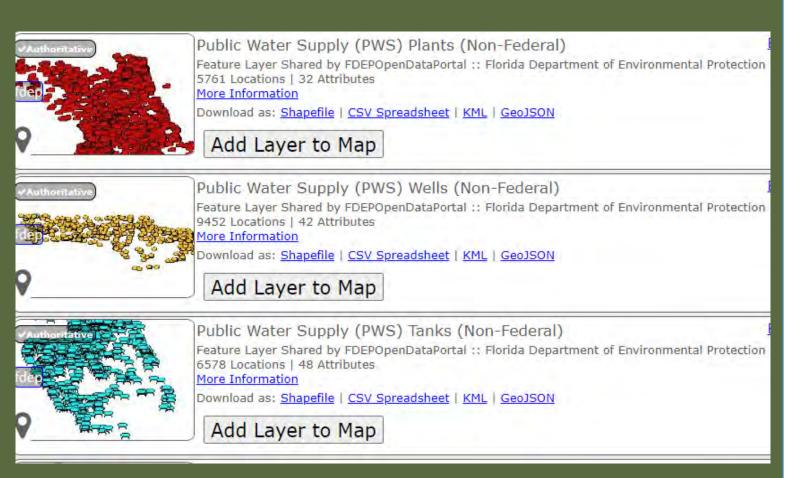


PWS LAYERS FLORIDA DEPARTMENT OF ENVIRONMENTAL PROTECTION

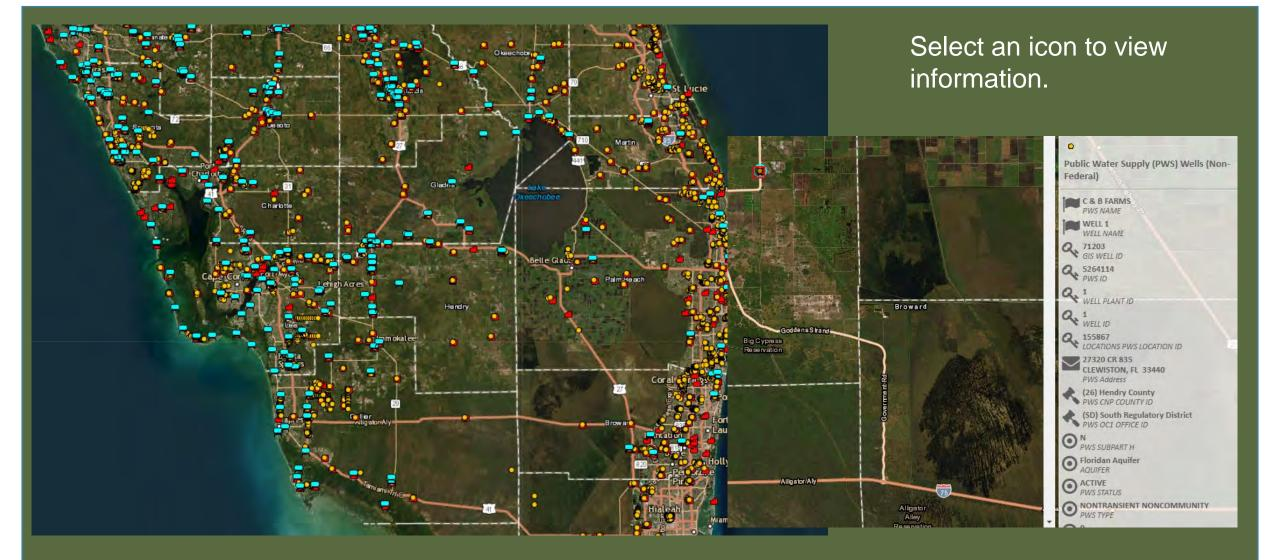
Public Water Supply (PWS) Plants

(Non-Federal).

- Public Water Supply (PWS) Wells (Non-Federal).
- Public Water Supply (PWS) Tanks (Non-Federal.











Select an icon to view information.

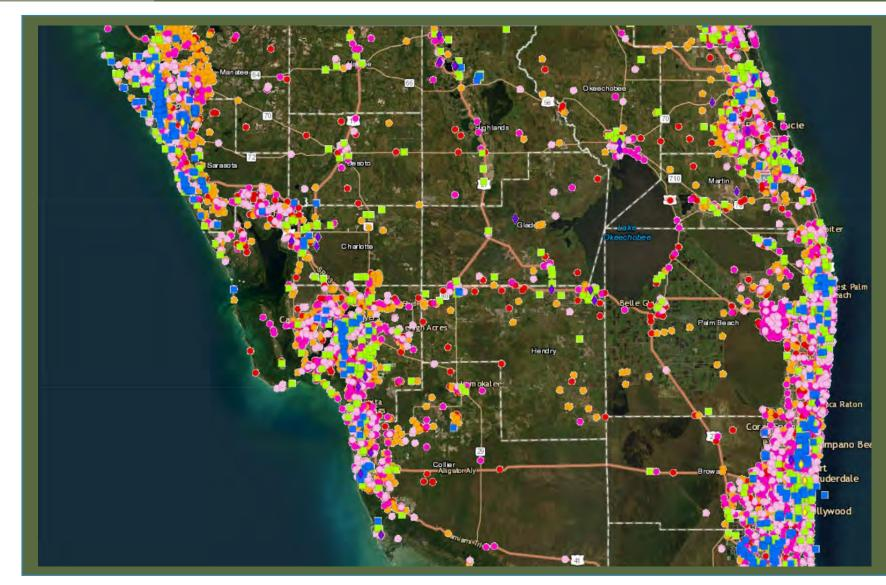
STORMWATER

Map Direct



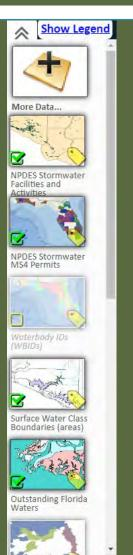
Add More Data to the Map	x	
Add REST Endpoint Layer Add Shapefile Add ArcGIS Online Item Add Storm Imagery		
4307 Total Items Available. Q npdes Need Help Searching?	X	
Show Only Items From Florida Department of Environmental Protection 🗱 All Content Types 🗐 by Relevance to Search Criteria 🖬 Compact View		
Page 1/1 Items 1 - 8 of 8 Not finding what you are looking for? Widen Filter		
NPDES Stormwater Map Back to Top Web Map Shared by Sami.McKee@Floridadep.gov_FDEP :: Florida Department of Environmental Protection More Information Add Layers to Map Open as New Map		Search "NPDES" for applicable
NPDES Stormwater Facilities and Activities Back to Top Feature Layer Shared by FDEPOpenDataPortal :: Florida Department of Environmental Protection 23114 Locations 35 Attributes More Information Download as: Shapefile CSV Spreadsheet KML GeoJSON Add Layer to Map		data layers.
Authoritative Back to Top fdep Feature Layer Shared by FDEPOpenDataPortal :: Florida Department of Environmental Protection 345 Locations 10 Attributes More Information Download as: Shapefile CSV Spreadsheet KML GeoJSON Add Layer to Map		
Florida Dams Web Map Shared by Sami.McKee@Floridadep.gov_FDEP :: Florida Department of Environmental Protection		

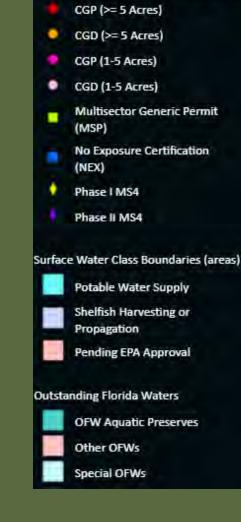




Select an icon to view information.







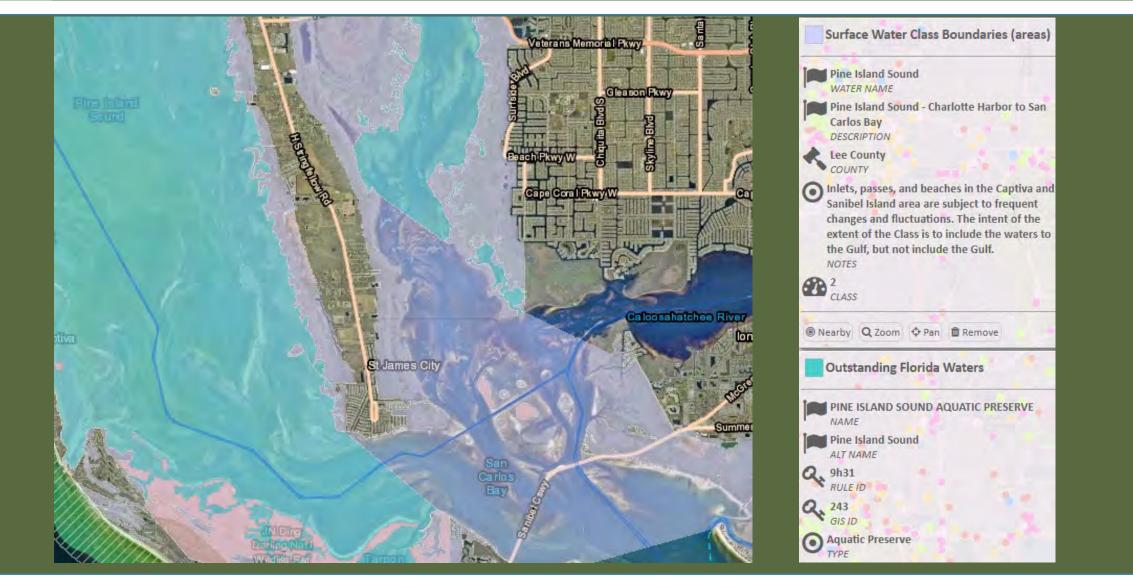
NPDES Stormwater Facilities and Activities

Each data layer is available to "select" or "deselect" to choose which ones you want visible.

Select "Show Legend" to view what each icon represents.

Select an icon to populate information.







QUESTIONS

ERP/CAP: 239-344-5731 SD-POD@floridadep.gov

Facilities Permitting: <u>https://floridadep.gov/south/sd-director#Permitting</u> Facilities Compliance: <u>https://floridadep.gov/south/sd-director#Compliance</u>

General: 239-344-5600 SouthDistrict@floridadep.gov



THANK YOU

Shanell Bosch ERP I Environmental Specialist III Florida Department of Environmental Protection

Contact Information: Phone: 239-344-5707 Email: Shanell.Bosch@FloridaDEP.gov



THANK YOU

Jessica Douglas Facilities Permitting I Environmental Manager Florida Department of Environmental Protection

Contact Information: Phone: 239-344-5702 Email: Jessica.Douglas@FloridaDEP.gov



THANK YOU

George Ugartemendia PWS Compliance I Environmental Specialist III Florida Department of Environmental Protection

Contact Information: Phone: 239-344-5623 Email: George.Ugartemendia@FloridaDEP.gov

