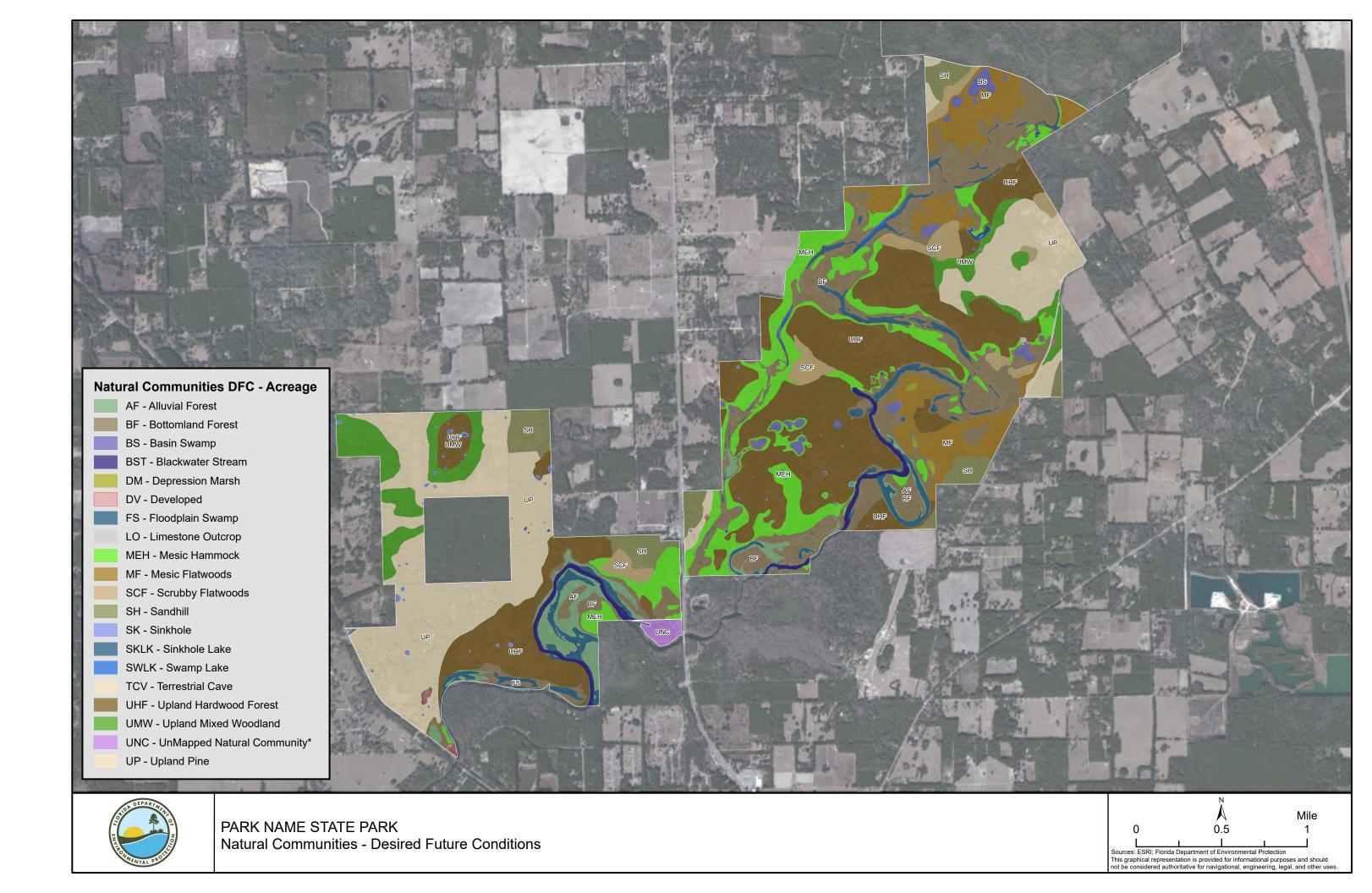
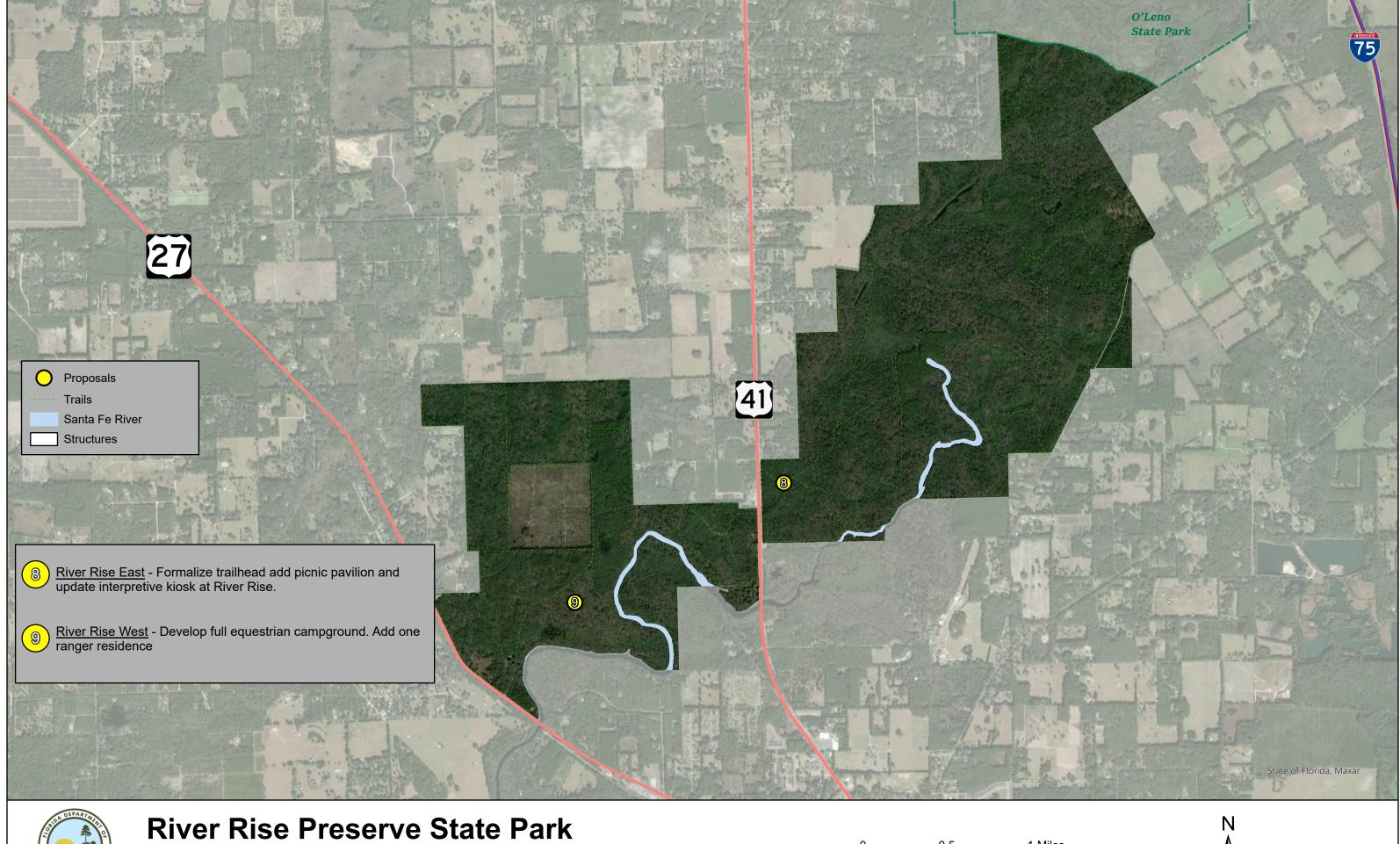




ources: ESRI; Florida Department of Environmental Protection This graphical representation is provided for informational purposes and should not be considered authoritative for navigational, engineering, legal, and other uses.



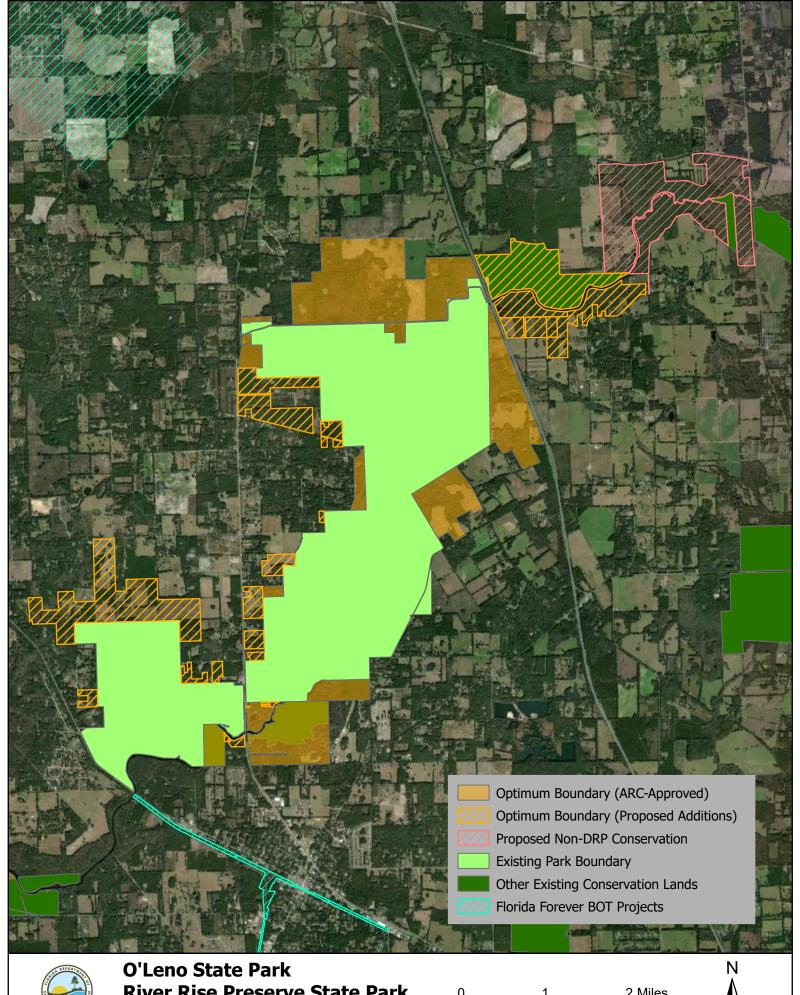




Conceptual Land Use Plan 2 of 2

0 0.5 1 Miles







River Rise Preserve State Park Optimum Boundary

2 Miles

