Adams Ranch

Less-Than-Fee

Osceola and St. Lucie County

Year Added to Priority List	2007
Project Acres	34,540
Acquired Acres	1,550
Cost of Acquired Acres	\$1,442,155
Remaining Project Acres	32,990
2021 Assessed Value of Remaining Acres	\$122,548,140

Purpose for State Acquisition

The goal of the Adams Ranch Florida Forever project is to protect the site's open rangeland, native prairie and portions of a working ranchland managed to allow for the continued protection of rare and imperiled species. The project will also buffer the Three Lakes Wildlife Management Area from development and landscape fragmentation and facilitate resource management, including the use of prescribed fire, maintenance of hydrological regimes and habitat protection.

General Description

The Adams Ranch project is two disjunct parcels in southern Osceola County and northern St. Lucie County. Adams Ranch is a working ranch with large areas of improved pasture used for beef cattle and sod production.

The northwestern boundary fronts Lake Marian for 1.3 miles. The project stretches east through the center of the entire Adams Ranch holding, which is bracketed to the north and south with Adams Ranch, Inc. property and bounded on the east by Peavine Road. Avon Park Air Force Range and Bombing Range Ridge Florida Forever project is no more than 10 miles to the west of the project. The Mills Ranch and Escape Ranch Conservation Easements lie approximately 3.5 miles to the east. Kissimmee Prairie Preserve State Park is approximately 8.5 miles to the south.

The natural communities present within the matrix of improved pasture include basin marsh, depression marsh, dome swamp, dry prairie, mesic flatwoods, prairie hammock and scrubby flatwoods. Many of these are in good condition, even though they are impacted by cattle and a network of roads and drainage ditches that have altered the hydrology.

Nearly 60 percent of the area is designated by the Florida Fish and Wildlife Conservation Commission as a Strategic Habitat Conservation Area for listed species. Adams Ranch also provides habitat for many neotropical migrant bird species and game species like wild turkey and northern bobwhite quail.



FNAI Element Occurrence Summary

FNAI Elements	<u>Score</u>
Eastern indigo snake	G3/S2?
Gopher tortoise	G3/S3
Swallow-tailed kite	G5/S2
Bald eagle	G5/S3
Wood stork	G4/S2
Florida burrowing owl	G4T3/S3
Bachman's sparrow	G3/S3
Crested caracara	G5/S2
Snowy egret	G5/S3
Osprey	G5/S3S4
Little blue heron	G5/S4
Tricolored heron	G5/S4

Public Use

Adams Ranch is proposed for less-than-fee acquisition and does not provide for public access. Due to the lack of public access, there will not be any public resource-based outdoor recreation potential for the project.

Acquisition Planning

Adams Ranch was originally part of a larger proposal (55,000 acres) submitted to the Conservation and Recreational Lands program in 1986 by Florida Natural Areas Inventory. A portion of the original proposal is now part of Three Lakes Wildlife Management Area, but the majority remains in private ownership.

2007

On June 15, 2007, the Acquisition and Restoration Council added Adams Ranch to the Group A of the Florida Forever Priority List. This less-than-fee project was sponsored by The Nature Conservancy in a proposal submitted on December 29, 2006, with 11,023 acres. After a request from landowners to remove the 4-H Ranch, the project had about 7,159 acres and a tax assessed value of \$10,638,040.

2010

In 2010, the Florida Department of Agriculture and Consumer Services closed on a 795-acre easement owned by the Adams family for \$1,603,510. A portion of this Rural and Family Lands Protection Program easement acquisition (698 acres) was within the boundary of this Florida Forever project.

2011

On December 9, 2011, the Acquisition and Restoration Council placed this project into the Less-than-Fee category.

2015

In 2015, the Florida Department of Agriculture and Consumer Services' Rural and Family Lands Protection Program closed on an additional 1,536 acres, 154 of which were within the project boundary.





On October 9, 2015, the U.S. Fish and Wildlife Service established the Adams Ranch conservation easement (662.73 acres).

2017

On December 15, 2017, the Acquisition and Restoration Council approved reduction of the project boundary by 3,898 acres. DEP received a request from the new owners of what had been the 4-H Ranch, the Bexley Ranch Land Trust, to remove the land they had purchased from the project boundary. This change eliminates a potential connection to the Three Lakes Wildlife Management Area. The project still connects the existing Florida Department of Agriculture and Consumer Services and the U.S. Fish and Wildlife Service's Adams Ranch conservation easements to the southeast.

2021

On October 8, 2021, the Acquisition and Restoration Council members approved the Adams Ranch II proposal and voted to add 27,342 acres in Osceola and St. Lucie counties to the boundary of the Adams Ranch project.

Coordination

The Nature Conservancy and Osceola County are partners in this project.

Management Policy Statement

As a less-than-fee acquisition, Adams Ranch would be managed for conservation purposes by the landowner as outlined in the conservation easement.

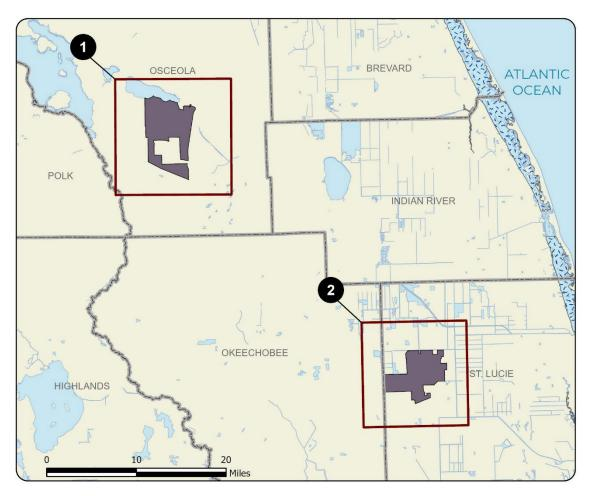
Manager(s)

If acquired as less-than-fee, management of Adams Ranch would remain with the landowner. Periodic monitoring of the site's management to confirm continued compliance with the conditions of the conservation easement would be coordinated by the Division of State Lands.

Management Prospectus

The Division of State Lands will periodically monitor the conservation easement, while the management will be conducted by the property owner.

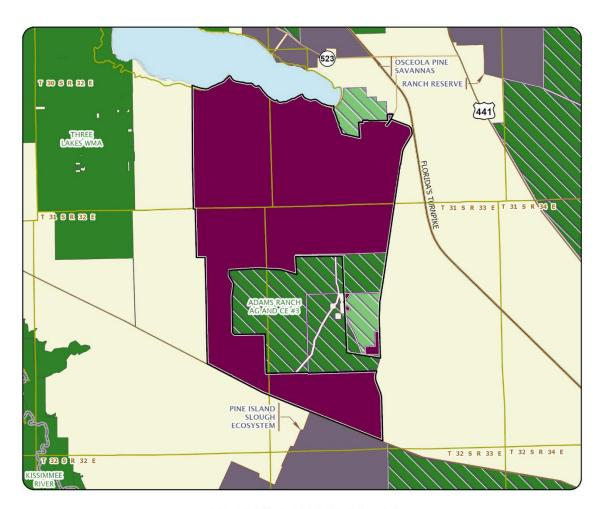




ADAMS RANCH: OVERVIEW

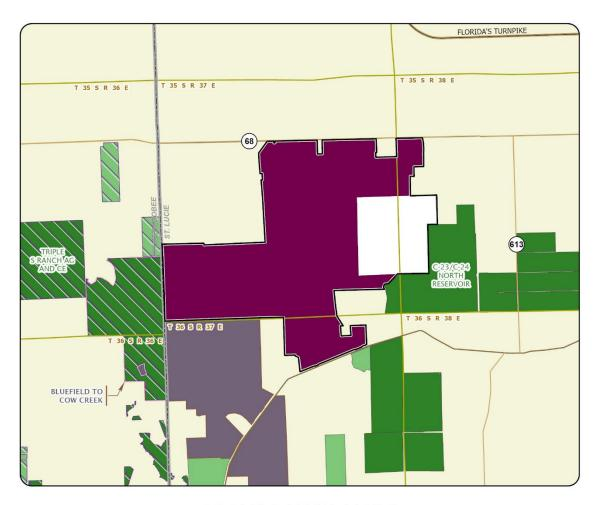
OSCEOLA AND ST. LUCIE COUNTIES





ADAMS RANCH: MAP 1

OSCEOLA COUNTY Florida Forever Project Boundary Essential Parcels Remaining Other Florida Forever Projects State Conservation Lands Other Conservation Lands Less-Than-Fee Acquisition



ADAMS RANCH: MAP 2

